		j
90010	00 Weekday	(TG 0)
Effective: April 28, 2025 Type: NI		
Routes:	234, 800	
3:58	St L South Garage	Trip N°
	(Sign-on)	
4:08	St L South Garage	
	TO SCHEDULE.	
800	St Laurent Depot	1
	NOTE: When laying up or waiting for	a trip
	at St Laurent garage, park along the curb and do not block any garage do	
4:11	St Laurent Depot	JIS.
6:30	St Laurent Depot	
6:30	St Laurent Depot	Relief
	<u> </u>	
	DI : 04 4:	2
234	Blair Station	2
7:07	Harvest Valley / Lakeridge	2
7:07 7:34	Harvest Valley / Lakeridge Orleans Park & Ride 4A	2
7:07	Harvest Valley / Lakeridge Orleans Park & Ride 4A Blair Station C	_
7:07 7:34	Harvest Valley / Lakeridge Orleans Park & Ride 4A	- AIR, (L)
7:07 7:34	Harvest Valley / Lakeridge Orleans Park & Ride 4A Blair Station C (R) ROADWAY TO BLAIR ROAD, (R) BLA RAMP TO HIGHWAY 174 EAST, EXIT TE LINE, (R) ST-JOSEPH, (L) TENTH LINE, (R)	AIR, (L) ENTH (L)
7:07 7:34 7:45	Harvest Valley / Lakeridge Orleans Park & Ride 4A Blair Station C (R) ROADWAY TO BLAIR ROAD, (R) BLAIR ROAD, (R) BLAIR ROAD, (R) BLAIR ROAD, (R) ST-JOSEPH, (L) TENTH LINE, (BRIAN COBURN BLVD, (R) LAKERIDGE.	AIR, (L) ENTH (L)
7:07 7:34 7:45	Harvest Valley / Lakeridge Orleans Park & Ride 4A Blair Station C (R) ROADWAY TO BLAIR ROAD, (R) BLA RAMP TO HIGHWAY 174 EAST, EXIT TE LINE, (R) ST-JOSEPH, (L) TENTH LINE, BRIAN COBURN BLVD, (R) LAKERIDGE. Blair Station	AIR, (L) ENTH (L)
7:07 7:34 7:45 234 8:11	Harvest Valley / Lakeridge Orleans Park & Ride 4A Blair Station C (R) ROADWAY TO BLAIR ROAD, (R) BLAIR ROAD, TO HIGHWAY 174 EAST, EXIT TE LINE, (R) ST-JOSEPH, (L) TENTH LINE, BRIAN COBURN BLVD, (R) LAKERIDGE. Blair Station Harvest Valley / Lakeridge	AIR, (L) ENTH (L)
7:07 7:34 7:45 234 8:11 8:37	Harvest Valley / Lakeridge Orleans Park & Ride 4A Blair Station C (R) ROADWAY TO BLAIR ROAD, (R) BLAIR RAMP TO HIGHWAY 174 EAST, EXIT TE LINE, (R) ST-JOSEPH, (L) TENTH LINE, BRIAN COBURN BLVD, (R) LAKERIDGE. Blair Station Harvest Valley / Lakeridge Orleans Park & Ride 4A	AIR, (L) ENTH (L)
7:07 7:34 7:45 234 8:11	Harvest Valley / Lakeridge Orleans Park & Ride 4A Blair Station C (R) ROADWAY TO BLAIR ROAD, (R) BLA RAMP TO HIGHWAY 174 EAST, EXIT TE LINE, (R) ST-JOSEPH, (L) TENTH LINE, I BRIAN COBURN BLVD, (R) LAKERIDGE Blair Station Harvest Valley / Lakeridge Orleans Park & Ride 4A Blair Station C	AIR, (L) INTH (L)
7:07 7:34 7:45 234 8:11 8:37	Harvest Valley / Lakeridge Orleans Park & Ride 4A Blair Station C (R) ROADWAY TO BLAIR ROAD, (R) ST-JOSEPH, (L) TENTH LINE, BRIAN COBURN BLVD, (R) LAKERIDGE. Blair Station Harvest Valley / Lakeridge Orleans Park & Ride 4A Blair Station C (R) ROADWAY TO BLAIR, (R) BLAIR, (R) TO HWY 174 WEST, EXIT ST.LAURENT,	AIR, (L) ENTH (L) 3
7:07 7:34 7:45 234 8:11 8:37	Harvest Valley / Lakeridge Orleans Park & Ride 4A Blair Station C (R) ROADWAY TO BLAIR ROAD, (R) BLA RAMP TO HIGHWAY 174 EAST, EXIT TE LINE, (R) ST-JOSEPH, (L) TENTH LINE, I BRIAN COBURN BLVD, (R) LAKERIDGE. Blair Station Harvest Valley / Lakeridge Orleans Park & Ride 4A Blair Station C (R) ROADWAY TO BLAIR, (R) BLAIR, (R)	AIR, (L) ENTH (L) 3



90020 Effective	0 Weekday e: April 28, 2025	(TG 0) Type: NI
Routes:	830	
3:00	St L North Garage (Sign-on)	Trip N°
3:10	St L North Garage CALL CONTROL.	
830	Extra End	1
3:11	Extra Start	
6:24	Extra End RETURN TO ST.LAURENT DE	РОТ.
6:30	St L North Garage	

	1 Weekday e: April 28, 2025 12, 57, 658	(TG 0) Type: 60
4:27	St L North Garage	Trip N°
4:37	(Sign-on) St L North Garage (L) BELFAST, (L) ST.LAUR BLAIR, (R) ROADWAY TO CENTRE, (L) BUSES ONLY BLAIR STATION.	GLOUCESTER
12	Parliament Station	on ¹
4:53	Blair Station I	
5:00	Ogilvie/Mtrl	
5:03	Montreal/Blair	
5:08	Montreal/St.L	
5:16	Rideau / Charlotte	
5:20	Rideau C. W A	
5:23	Parliament Station CONTINUE QUEEN, (L) BA KENT TO LAYUP (R) QUEEN TO PARLIAME BELOW FOR LAYUP LOCA	NK, (R) ALBERT, (R) NT STATION. SEE
12	Blair Station	2
5:43	Parliament Station	Α
5:46	Rideau C. E B	
5:56	Montreal / Marier	
5:57	Montreal/St.L	
6:03	Montreal/Blair	
6:06	Ogilvie/Mtrl	
6:10	Blair Station C	
12	Tunney's Station	1 ³
6:15	Blair Station I	
6:23	Ogilvie/Mtrl	
6:27	Montreal/Blair	
6:33	Montreal/St.L	
6:43	Rideau / Charlotte	
6:47	Rideau C. W A	D
6:51 6:55	Parliament Station	D
6:55 6:59	Lyon Station A	
6:58	Pimisi Stn C	

7:01	Tunney's Station C	
57	Murmansk Run	4
7:06	Tunney's Station B	
7:18	Lincoln Fields Station 4A	
7:29	Bayshore Station C	
7:41	Robertson/Richmond	
7:49	Fitzgerald / Moodie	
8:01	Murmansk Run	
	CONTINUE DISCOVERY, (L) NETWORK ACCESS, (L) MOODIE, (L) CARLING, (R)	
	GRANDVIEW TO BORDEN.	
658	Bell HS - REAR SERVICE	,
	STOP	
	NOTE: No layup on Carling between Moodie and Grandview. Use DND loop on Moodie Dr.	
	and Grandview. Use DND loop on Moodie	
8:14	and Grandview. Use DND loop on Moodie Dr.	
8:14 8:17	and Grandview. Use DND loop on Moodie Dr. This is a school trip	
• • • • • • • • • • • • • • • • • • • •	and Grandview. Use DND loop on Moodie Dr. This is a school trip Grandview / Borden	
8:17	and Grandview. Use DND loop on Moodie Dr. This is a school trip Grandview / Borden Hastings Lp	
8:17 8:36	and Grandview. Use DND loop on Moodie Dr. This is a school trip Grandview / Borden Hastings Lp Bayshore Station C	
8:17 8:36	and Grandview. Use DND loop on Moodie Dr. This is a school trip Grandview / Borden Hastings Lp Bayshore Station C Bell HS - REAR SERVICE STOP (R) CASSIDY, (L) BRUIN, (L) CEDARVIEW, (L) BASELINE, (R) RICHMOND RD., QUEENSWAY	
8:17 8:36 8:47	and Grandview. Use DND loop on Moodie Dr. This is a school trip Grandview / Borden Hastings Lp Bayshore Station C Bell HS - REAR SERVICE STOP (R) CASSIDY, (L) BRUIN, (L) CEDARVIEW, (L) BASELINE, (R) RICHMOND RD., QUEENSWAY EAST, EXIT ST.LAURENT SOUTH, (R) BELFAST.	
8:17 8:36 8:47	and Grandview. Use DND loop on Moodie Dr. This is a school trip Grandview / Borden Hastings Lp Bayshore Station C Bell HS - REAR SERVICE STOP (R) CASSIDY, (L) BRUIN, (L) CEDARVIEW, (L) BASELINE, (R) RICHMOND RD., QUEENSWAY EAST, EXIT ST.LAURENT SOUTH, (R) BELFAST.	

E444:	2 Weekday	(TG 0)	
⊏TTECTIV	e: April 28, 2025	Type: 60	
Routes:	18, 24, 30, 619		
4:35	St L North Garage	Trip N	۱°
	(Sign-on)		
4:45	St L North Garage		
	(L) BELFAST, (L) ST.LAUREN QUEENSWAY WEST, EXIT NI		
	MACK BRIDGE, (R) ELGIN, (R RIDEAU CENTRE. NO LAY U		
40		P ON RIDEAU.	1
18 5.04	St Laurent Station Rideau C. E B		•
5:04 5:12	N River/McArthur		
5:17	Belfast / Tremblay		
5:23	St Laurent Station B		
5.25	CONTINUE ROADWAY TO LO	WER LEVEL, (L)	
	RAMP TO ST.LAURENT, (L) S		
	FOLLOW RAMP TO 417 EAST (R) TRIM, (L) MILLENNIUM TO		
30	Blair Station		2
5:51	Millennium Prk 2A		
5:58	Brian Coburn / Laker	idge	
6:05	Jeanne D'Arc / Innes	•	
6:13	Jeanne D'Arc / Hwy	174 4A	
6:16	Blair Station C		
30	Millennium Prk		3
6:25	Blair Station D		
6:29	Jeanne D'Arc / Hwy	174 3B	
6:35	Jeanne D'Arc / Innes		
6:42	Brian Coburn/Lakerio	dge EB	
	Millennium Prk 1A		
6:50			
	Blair Station		4
6:50 30 6:52	Blair Station Millennium Prk 2A		4
30 6:52 7:01	Millennium Prk 2A Brian Coburn / Laker	•	4
30 6:52 7:01 7:09	Millennium Prk 2A Brian Coburn / Laker Jeanne D'Arc / Innes	;	4
30 6:52 7:01 7:09 7:19	Millennium Prk 2A Brian Coburn / Laker Jeanne D'Arc / Innes Jeanne D'Arc / Hwy	;	4
30 6:52 7:01 7:09	Millennium Prk 2A Brian Coburn / Laker Jeanne D'Arc / Innes Jeanne D'Arc / Hwy Blair Station C	174 4A	4
30 6:52 7:01 7:09 7:19	Millennium Prk 2A Brian Coburn / Laker Jeanne D'Arc / Innes Jeanne D'Arc / Hwy	174 4A BLAIR, (L) RAMP	4

24	Blair Station	5
7:43	Shefford/Loyola	
7:53	Ogilvie/Lassiter	
8:00	Gloucster HS	
8:05	Blair Station A	
619	ÉS Louis Riel This is a school trip	6
8:08	Blair Station H	
8:16	L B Pearsn HS	
8:29	ÉS Louis Riel (R) BEARBROOK, (L) MONTREAL ROAD, QUEENSWAY WEST, EXIT ST.LAURENT, (L) ST.LAURENT, (R) BELFAST.	
8:52	St L North Garage	

90020	3 Weekday	(TG 0)
Effective	e: April 28, 2025	Type: 60
Routes:	34, 44, 111, 112, 631	
4:39	St L North Garage	Trip N°
	(Sign-on)	
4:49	St L North Garage	
	(R) BELFAST, (L) TRAINYARDS TERMINAL, (R) ROADWAY TO	
	(L) TRANSITWAY TO HURDMA	AN STATION,
	LOOP TO PARKING AREA, WA	
44	Billings Bridge Sta	tion ¹
5:00	Hurdman Station D	
5:10	Heron / Alta Vista	
5:23	Walkley Station E	
5:24	Billings Bridge Station	n 4D
112	Baseline Station	2
5:34	Billings Bridge Station	n 3B
5:44	Pr. of Wales/Meadwlr	nds
5:49	Fisher / Viewmount	
5:54	Merivale/Viewmount	
6:02	Baseline Station 2A	
111	Billings Bridge Sta	tion 3
6:10	Baseline Station 1B	
6:16	Meadowlands/Meriva	le
6:23	Prince of Wales/Mead	dowlands
6:32	Billings Bridge Station	n 4C
6:32	Billings Bridge Station	on Relief
	4C	
	CONTINUE ROADWAY, (L) RO TRANSITWAY, (L) TRANSITWA	
	TRANSITWAY EAST, (R) ROAL	OWAY TO
	TERMINAL, (R) TERMINAL, INI BLACKBURN BYPASS, (R) NA	
	BRIAN COBURN TO PARK ANI	
34	St-Mats HS	4
	This is a school trip	
7:43	Chapel Hill / P & R A	
7:44	Renaud/Saddleridge	
1.44	rteriaud/Saudieriuge	
7: 44 7:53	Chapel Hill / P&R B	

8:10	St-Mats HS JEANNE D ARC, (R) CHAMPLAIN, (L) PLACE D'ORLEANS DRIVE, (L) ST.JOSEPH, (R) TENTH LINE, (R) INNES TO JEANNE D ARC. LAYUP ROUTING: INNES,(L) MER BLEUE,(L) ROGER-PHARAND(LAY UP ON ROGER PHARAND),(L) NOELLA LECLAIR, (L) INNES TO JEANNE D'ARC.	
631	Colonel By HS This is a school trip	5
8:26	Innes / Jeanne D'Arc	
8:33	Meadowglen/Orléans	
8:39	Forest Valley / St. Joseph	
8:43	Jeanne D'Arc / Hwy 174 4A	
8:56	Gloucster HS	
9:03	Colonel By HS (R) OGILVIE, (L) MONTREAL ROAD, FOLLOW RAMP TO 174 WEST, EXIT ST.LAURENT BLVD, (L) ST.LAURENT BLVD., (R) BELFAST TO DEPOT.	
9:23	St L North Garage	

90020	04 Weekday (TG 0)			
Effectiv	e: April 28, 2025 Type: 60			
Routes: 20, 66, 661, 674				
4:43	St L North Garage Trip	N°		
	(Sign-on)			
4:53	St L North Garage			
	(L) BELFAST, (L) ST.LAURENT, (R) RAMP TO QUEENSWAY WEST, EXIT NICHOLAS, (L) MACK BRIDGE, (R) ELGIN, (R) RIDEAU TO RIDEAU CENTRE. NO LAY UP ON RIDEAU.			
20	St Laurent Station	1		
5:12	Rideau C. E B			
5:14	St-Patrick Brdg			
5:18	White Fathers			
5:27	Brittany			
5:29	Montfort Hospital			
5:37	St Laurent Station C			
	CONTINUE ROADWAY TO LOWER LEVEL, (L) RAMP TO ST LAURENT, (L) ST LAURENT, (R) TREMBLAY, (R) VANIER PKWY, (R) RAMP TO QUEENSWAY WEST, EXIT PARKDALE, (R) PARKDALE, (L) SCOTT, (R) TUNNEYS STATION.			
66	Innovation P&R	2		
6:01	Tunney's Station B			
6:13	Lincoln Fields Station 1A			
6:21	Bayshore Station B			
6:37	DRE / Shirley"s Bay			
6:46	Innovation P&R A			
6:46 674	Innovation P&R A All Saints HS This is a school trip	3		
674	All Saints HS	3		
	All Saints HS This is a school trip	3		
7:20 7:26	All Saints HS This is a school trip Innovation P&R A Klondike / March	3		
674 7:20	All Saints HS This is a school trip Innovation P&R A	3		
7:20 7:26 7:36	All Saints HS This is a school trip Innovation P&R A Klondike / March March/Terry Fox	3		
7:20 7:26 7:36	All Saints HS This is a school trip Innovation P&R A Klondike / March March/Terry Fox All Saints HS (L) KANATA, (L) TERRY FOX, (L) INTO KANATA CENTRUM, (R) ROLAND MICHENER TO TERRY	3		
7:20 7:26 7:36 7:47	All Saints HS This is a school trip Innovation P&R A Klondike / March March/Terry Fox All Saints HS (L) KANATA, (L) TERRY FOX, (L) INTO KANATA CENTRUM, (R) ROLAND MICHENER TO TERRY FOX STATION. Bell HS - West Entrance			

8:26	Teron Station 2A
8:32	Moodie Station
8:45	Bell HS - West Entrance
	(R) CASSIDY, (L) BRUIN, (L) CEDARVIEW, (L)
	BASELINE, (R) RICHMOND RD., QUEENSWAY
	EAST EXIT STILAURENT SOUTH (R) RELEAST

9:24 St L North Garage

	5 Weekday :: April 28, 2025 17, 40, 222, 898	(TG 0) Type: ELNI
4:51	St L South Garage	Trip N°
5:01	(Sign-on) St L South Garage	·
3.01	(L) BELFAST, (L) ST.LAUREN ROADWAY, FOLLOW RAMP OF ST.LAURENT STATION.	
40	Greenboro Station	1 1
5:07	St Laurent Station A	
5:11	St.Laurent/Belfast	
5:12	Roadway at Belfast	
5:18	Elmvale	
5:27	St.Laurnt/Conroy	
5:34	Queensdale/Conroy	
5:40	Bridlepath / Albion	
5:46	Greenboro Station A	\
40	St Laurent Station	2
5:50	Greenboro Station E	3
5:55	Bridlepath / Albion	
6:04	Queensdale/Conroy	
6:11	St.Laurnt/Conroy	
6:18	Elmvale	
6:23	St.Laurent/Belfast	
6:27	St Laurent Station B	
	FOLLOW RAMP TO LOWER ROADWAY TO ST.LAURENT ST.LAURENT, (R) RAMP TO EAST, EXIT ROCKDALE, (L) I FRANK KENNY, (R) RUSSEL	BLVD., (L) QUEENSWAY ROCKDALE, (L)
222	Blair Station	3
6:56	Rockdale/Russell	
7:04	Russell Township Pa	ar& Ride
7:17	Carlsbad Park and F	Ride
7:42	Blair Station C	
	(R) ROADWAY TO BLAIR, (L) MONTREAL ROAD, (R) BURN WANAKI TO SCHEDULE.	,
17	Parliament Station	n 4

8:00

Wanaki/Mikinak

8:07	Brittany	
8:10	Montreal/St.L	
8:20	Rideau / Charlotte	
8:27	Rideau C. W A	
8:30	Parliament Station B	
898	St Laurent Depot	Ę
8:45	St Laurent Depot	
8:48	Industrial G.	
8:53	Hurdman Station	
8:57	MSF - Belfast (Rail)	
8:58	St Laurent Depot PROCEED TO DEPOT.	
9:04	St L South Garage	

90020	6 Weekday (TG 0)	
	e: April 28, 2025 Type: 60	
	256, 609	
5:00	St L North Garage Trip	N°
F-40	(Sign-on)	
5:10	St L North Garage	
256	Tunney's Station	1
5:49	Templeford/Cope	
5:58	Bridgestone / Foxhall	
6:08	Richmond/Hunt Club	
6:37	Tunney's Station C	
	(R) SCOTT, (R) BANTING. (R) COLUMBINE,(L) GOLDENROD, (L) ACCESS TO PARKWAY, CONTINUE PARKWAY, (L) TRANSITWAY, FOLLOW RAMP TO QUEENSWAY WEST, EXIT TERRY FOX, (L) TERRY FOX, (L) COPE, (R) TEMPLEFORD.	
256	Tunney's Station	2
7:11	Templeford/Cope	
7:22	Bridgestone / Foxhall	
7:34	Richmond/Hunt Club	
8:06	Tunney's Station C	
	ROADWAY TO SCOTT, (L) SCOTT, CONTINUE SLATER, OVER THE MACBRIDGE, (R) NICOLAS, (L) NICOLAS TO 417 EAST, EXIT RIVERSIDE, (R) RIVERSIDE, (R) TERMINAL, (L) BUSES ONLY ROADWAY TO TRANSITWAY, (L) TRANSITWAY TO HURDMAN STATION.	
609	ÉS LaSalle This is a school trip	3
8:24	Hurdman Station D	
8:43	ÉS LaSalle	
	OLD ST.PATRICK, (R) BEAUSOLEIL, (R) ST.PATRICK, (R) VANIER PARKWAY,(R) RAMP TO QUEENSWAY EAST, EXIT ST.LAURENT SOUTH, (R) BELFAST TO DEPOT.	
9:05	St L North Garage	

	1	
	•	

	7 Weekday e: April 28, 2025 40, 111, 117, 198	(TG 0) Type: 60
5:07	St L North Garage	Trip N°
5:17	(Sign-on) St L North Garage	·
	(L) BELFAST, (L) ST LAURENT ROADWAY, (R) RAMP TO UPP LAURENT TERMINAL.	
40	Elmvale	1
5:23	St Laurent Station A	
5:27	St.Laurent/Belfast	
5:28	Roadway at Belfast	
5:34	Elmvale	
	(R) ST.LAURENT, (R) WALKLE ONLY ROADWAY, (L) TRANSIT	
	GREENBORO STATION.	WATTO
198	Limebank Station	2
5:57	Greenboro Station B	
5:59	South Keys Station E	
6:06	Riverside/Hunt Club	
6:10	River Rd / Leitrim	
6:14	Riverview Park & Ride	e 1A
6:20	Limebank Station C	
198	Greenboro Station	3
6:48	Limebank Station F	
6:53	Riverview Park & Rid	e 2A
6:58	River Rd / Leitrim	
7:04	Riverside/Hunt Club	
7:11	South Keys Station A	
7:13	Greenboro Station A	
117	Baseline Station	4
7:24	Greenboro Station B	
7:34	Hunt Club / Riversde	
7:45	MacFarlane/Briggs	
7:51	Vaan / Woodroffe	
7:59	Baseline Station 2A	
111	Billings Bridge Sta	tion 5

Baseline Station 1B

8:03

8:12	Meadowlands/Merivale	
8:21	Prince of Wales/Meadowlands	
8:30	Billings Bridge Station 4C	
111	Baseline Station	6
8:33	Billings Bridge Station 3B	
8:43	Pr. of Wales/Meadwlnds	
8:52	Meadowlands/Merivale	
9:02	Baseline Station 2A	
	(L) WOODROFFE, QUEENSWAY EAST, EXIT ST LAURENT SOUTH, (R) BELFAST.	
9:27	St L North Garage	

	8 Weekday e: April 28, 2025 19, 20, 256, 674	(TG 0) Type: 60
5:12	St L North Garage	Trip N°
5:22	(Sign-on) St L North Garage (R) BELFAST, (L) COVENTRY PARKWAY, (R) MONTREAL F	
19	Parliament Station	1
5:37	Montreal / Marier	
5:42	Beechwood / Crichto	on
5:48	Rideau / Charlotte	
5:55	Mackenzie King Br -	WB
5:59	Parliament Station B	
	CONTINUE QUEEN, (R) KEN WELLINGTON, CONTINUE RI	
	SCHEDULE.	BLAU TO
20	St Laurent Station	2
6:12	Rideau C. E B	
6:16	St-Patrick Brdg	
6:21	White Fathers	
6:31	Brittany	
6:33	Montfort Hospital	
6:45	St Laurent Station C	
	CONTINUE ROADWAY TO LO RAMP TO ST LAURENT, (L) S	,
	TREMBLAY, (R) VANIER PKV	/Y, (R) RAMP TO
	QUEENSWAY WEST, EXIT M TERRY FOX, (L) INTO INNOV	
	RIDE.	
674	All Saints HS	3
	This is a school trip	
7:30	Innovation P&R A	
7:36	Klondike / March	
7:46	March/Terry Fox	
7:57	All Saints HS	
	(L) KANATA, (L) TERRY FOX, TEMPLEFORD.	(L) COPE, (R)
256	Tunney's Station	4
8:17	Templeford/Cope	
8:27	Bridgestone / Foxha	II
	-	

3:37	Richmond/Hunt Club
9:10	Tunney's Station C
	ROADWAY TO SCOTT, (L) SCOTT, (R)
	PARKDALE, (L) RAMP TO QUEENSWAY EAST,
	EXIT ST.LAURENT BLVD., (R) ST.LAURENT, (R)
	BELFAST TO ST.LAURENT DEPOT.
9:32	St L North Garage

	9 Weekday :: April 28, 2025 7, 56, 665, 667	(TG 0) Type: 60
5:14	St L North Garage	Trip N°
	(Sign-on)	
5:24	St L North Garage	
	(L) BELFAST, (L) ST LAUREI ROADWAY, (R) RAMP TO U LAURENT TERMINAL.	
7	Rideau C. W	1
5:30	St Laurent Station D)
5:38	Montreal/St.L	
5:49	Beechwood / Cricht	on
5:52	Rideau / Augusta	
5:57	Rideau C. W A	
	RIDEAU, (R) SUSSEX, (R) K LEFT TO CONTINUE ON KIN	
	CROSS OVER UNION STRE	ET THROUGH THE
	TRAFFIC CIRCLE WHILE ST EDWARD TO SCHEDULE.	AYING ON KING
56	Tunney's Station	2
6:08	Union	
6:21	Lees Station A	
6:36	Preston / Carling A	
6:40	Inglewood at Hospit	tal
6:45	Tunney's Station E	
	CONTINUE TRANSITWAY, F	
	TRANSITWAY, FOLLOW RA QUEENSWAY WEST, FOLLO	
	EXIT HUNT CLUB, (R) HUNT	
	RICHMOND ROAD, (R) HOP ACCEPTANCE.	E SIDE, (K)
667	Holy Trinity HS This is a school trip	3
7:19	Acceptance / Hopes	side
7:30	Stonehven/Bridlewo	
7:45	Holy Trinity HS	
	CONTINUE WB ON KATIMA	
	FOX, (L) HAZELDEAN, (R) E STONEHAVEN TO BRIDLEV	,
	ON STONEHAVEN OR BRID	LEWOOD).

Bell HS - West Entrance

This is a school trip

8:06	Stonenven/Bridlewood
8:15	Bridgestone / Foxhall
8:22	M Hazeldn M
8:27	Westcliffe / Robertson
8:36	Robertson/Richmond
8:43	Bell HS - West Entrance
9:22	(R) CASSIDY, (L) BRUIN, (L) CEDARVIEW, (L) BASELINE, (R) RICHMOND RD., QUEENSWAY EAST, EXIT ST.LAURENT SOUTH, (R) BELFAST. St L North Garage
	-

90021	0 Weekday	(TG	0)
Effective	: April 28, 2025	Type: 60	
Routes: 6	63, 73, 685		
5:16	St L North Gara	ge T	rip N°
	(Sign-on)		
5:26	St L North Gara	•	
		URENT, FOLLOW RAM T, EXIT MARCH ROAD,	
	(L) TERRY FOX, (L) INT		
	AND RIDE.		
63	Tunney's Stati	on	1
6:00	Innovation P&R	A	
6:05	Maxwell Bridge/		
6:14	Innovation P&R	В	
6:23	Eagleson Park &	& Ride 2A	
6:42	Lincoln Fields S	tation 2A	
6:52	Tunney's Station	n E	
73	Limebank Stat	tion	2
7:04	Tunney's Station	n F	
7:10	Westboro A		
7:18	Lincoln Fields S	tation 1B	
7:21	Queensway Stn	1A	
7:28	Baseline Station	1D	
7:38	Fallowfield Stati	on 1A	
7:47	Leikin		
7:52	Leikin		
8:01	Riverview Park	& Ride 1A	
8:03	Limebank Statio	n C	
73	Fallowfield Sta	ation	3
8:05	Limebank Statio	n G	
8:13	Leikin		
8:14	Leikin		
8:27	Fallowfield Stati	on 2A	
685	Pierre-de-Blois	s HS NB	4
	This is a school trip		
8:51	Fallowfield Stati	on 1A	
8:56	Greenbank / Ma	lvern	

Pierre-de-Blois HS NB

9:05

CONTINUE SB CHAPMAN MILLS, (L)
CHAPMANMILLS TO LOOPAROUND, (R)
CHAPMAN MILLS, (R) STRANDHERD, (L)
JOCVALE, (R) CEDARVIEW, (L) RAMP TO 416
NORTH, 417 EAST, EXIT ST.LAURENT SOUTH,
(R) BELFAST, (R) DEPOT.

9:43 St L North Garage



	1 Weekday :: April 28, 2025 5, 75, 647	(TG 0) Type: 60
5:18	St L North Garage	Trip N
	(Sign-on)	
5:28	St L North Garage	
	(L) BELFAST, (L) ST.LAURENT TO QUEENSWAY WEST, EXIT PARKDALE, (L) SCOTT, (R) IN STATION.	PARKDALE, (R)
75	Minto Rec Centre	
5:53	Tunney's Station F	
5:57	Westboro A	
5:58	Richmond/Golden	
6:08	Lincoln Fields Station	1 3B
6:16	Baseline Station 1D	
6:25	Fallowfield Station 14	A
6:32	Barrhaven Ctr 1A	
6:37	Kilmarnck	
6:44	Minto Rec Centre	
75	Tunney's Station	:
6:54	Minto Rec Centre	
7:05	Kilmarnck	
7:14	Barrhaven Ctr 2A	
7:23	Fallowfield Station 24	Ą
7:34	Baseline Station 2B	
7:43	Lincoln Fields Station	n 2A
7:50	Westboro B	
7:55	Tunney's Station C ROADWAY TO SCOTT, (L) SC SLATER, OVER THE MACBRID	
	(L) NICOLAS TO 417 EAST, E) RIVERSIDE, (R) TERMINAL, (L) ROADWAY TO TRANSITWAY, TO HURDMAN STATION.	KIT RIVERSIDE, (R) L) BUSES ONLY
647	Canterbury HS This is a school trip	:
8:14	Hurdman Station D	
8:19	Billings Bridge Stn 4E	3
8:33	Canterbury HS	

(R) CANTERBURY, (R) HALIFAX, (L) WALKLEY, (L) ST.LAURENT, (L) ST.LAURENT AGAIN, (L) ROADWAY TO ELMVALE, (R) BUSES ONLY ROADWAY INTO ELMVALE STATION.

5	Laurier Station	4
8:45	Elmvale	
8:51	Hospital main stop	
8:59	St.Paul University	
9:07	Elgin / Gladstone	
9:16	Rideau C. E B	
9:22	Laurier Station (R) LAURIER, (R) NICHOLAS, (L) RAMP TO NICHOLAS SOUTH, (L) NICHOLAS SOUTHBOUND, FOLLOW RAMP TO QUEENSWAY EAST, EXIT ST.LAURENT, (R) ST.LAURENT, (R) BELFAST TO ST.LAURENT DEPOT.	
9:42	St L North Garage	

900212	-	(TG 0) Type: 60	
	: April 28, 2025 I 1, 61, 664, 674	i ype. oo	
5:23	St L North Gara (Sign-on)	ge Trip N	_, Л°
5:33	St L North Gara (L) BELFAST, (L) ST.LA HIGHWAY 417 WEST, LAURIER, (R) ELGIN, (BRIDGE TO ROUTE.	URENT, (R) RAMP TO EXIT NICHOLAS, (L)	
11	Lincoln Fields	Station	1
5:48	Laurier Station		
5:54	Parliament Stati	on B	
6:05	Bayview Stn		
6:11	Tunney's Station	n D	
6:20	Richmond/Gold	en	
6:30	Lincoln Mall		
6:34		(R) RAMP TO EXIT MARCH ROAD, (L) /ATION, (R) GOULBOURN	
674	All Saints HS		2
	This is a school trip		
7:20	Innovation P&R	Α	
7:26	Klondike / Marc	า	
7:36	March/Terry Fox	<	
7:47	All Saints HS CONTINUE KANATA, T RETURN TO KANATA CAMPEAU, (R) TERRY LOCATED PAST THE S SOCCER FIELD) ALLO TIME AND CONTINUE SCHEDULE.	AVE SOUTH, (R) FOX, (LAY UP AREA SIGNATURE CENTRE AT W 1 MINUTE TRAVEL	
664	Earl of March This is a school trip	HS	3
8:00 8:16	THE PARKWAY, (R) TE		

61	Tunney's Station	4
8:27	Terry Fox Station 4A	
8:32	Kanata TC	
8:45	Bayshore Station A	
8:54	Pinecrest B	
9:03	Lincoln Fields Station 2A	
9:09	Tunney's Station C	
	ROADWAY TO SCOTT, (L) SCOTT, (R) PARKDALE, (L) RAMP TO QUEENSWAY EAST, EXIT ST.LAURENT BLVD., (R) ST.LAURENT, (R)	
0.04	BELFAST TO ST.LAURENT DEPOT.	
9:31	St L North Garage	

		, a. I
90021		(TG 0)
	e: April 28, 2025	Type: 60
	10, 671, 688	
5:26	St L North Garage	Trip N°
5:36	(Sign-on)	
5.50	St L North Garage (L) BELFAST, (L) ST LAURENT	. QUEENSWAY
	WEST, EXIT NICHOLAS, WALL	.ER, (L)
	MACKENZIE BRIDGE, ALBERT QUEEN, TO SCHEDULE.	, (K) DAT, (K)
10	Hurdman Station	1
5:55	Lyon Station A	
5:58	Bronson / Somerset	
6:07	Bronson / Sunnyside	
6:11	Carleton University A	
6:16	Billings Bridge Station	1 2A
6:19	Hurdman Station B	
688	Merivale/Viewmoui	nt ²
	This is a school trip	
7:01	Innovation P&R B	
7:08	Teron Station 2A	
7:14	Hazeldean Mall	
7:21	Robertson/Moodie	
7:27	Baseline \ Sandcastle	•
7:37	Baseline Station 1B	
7:51	Merivale/Viewmount VIEWMOUNT, (L) GRANT CAR	MAN (L) BASII
	MACDONALD, (L) MERIVALE,	(R) HUNT CLUB,
	(L) WOODROFFE, TRANSITW. JOCKVALE, (R) LONGFIELDS,	
	GREENBANK, (L) ROADWAY T	O MINTO REC
671	John McC S	3
07.1	This is a school trip	
8:18	Minto Rec Centre	
8:27	Kilmarnck	
8:36	Barrhaven Ctr 2A	
8:48	John McC S	
	CONTINUE FABLE, (R) LARKIN	
	GREENBANK, (R) RAMP TO 41 LAURENT, (R) ST LAURENT, (I	
	DEPOT.	

9:31 St L North Garage

	4 Weekday e: April 28, 2025 10, 24, 41, 42, 647	(TG 0) Type: 60
5:28	St L North Garage	Trip N°
5:38	(Sign-on) St L North Garage (L) BELFAST, (L) ST LAURENT ROADWAY, (R) RAMP TO UPILAURENT TERMINAL.	
41	Billings Bridge Sta	ntion 1
5:44	St Laurent Station A	
5:50	St.Laurent/Belfast	
5:56	Elmvale	
6:04	Walkley / Ryder	
6:08	Heron / Baycrest	
6:15	Billings Bridge Statio	n 3B
41	St Laurent Station	2
6:27	Billings Bridge Statio	n 4B
6:35	Heron / Alta Vista	
6:37	1830 Walkley (east o	of Heron)
6:47	Elmvale	
6:52	St.Laurent/Belfast	
6:58	St Laurent Station B CONTINUE ROADWAY, FOLL LOWER LEVEL, (L) RAMP TO BLVD., (L) ST.LAURENT, FOLI QUEENSWAY EAST, FOLLOW HIGHWAY 174 EAST, EXIT MO (L) MONTREAL ROAD, (R) SH SCHEDULE.	ST.LAURENT LOW RAMP TO V RAMP TO DNTREAL ROAD,
24	Blair Station	3
7:14	Shefford/Loyola	
7:24	Ogilvie/Lassiter	
7:31	Gloucster HS	
7:36	Blair Station A	
7:39 7:44 7:52 8:00	Hurdman Station Blair Station I Cyrville / Maxime DND Startop Roadway at Belfast	4

8:02	Hurdman Station B	
647	Canterbury HS This is a school trip	5
8:09	Hurdman Station D	
8:14	Billings Bridge Stn 4B	
8:28	Canterbury HS	
	(L) CANTERBURY AVE CONTINUE ONTO HAIG DR, (L) PLEASANT PARK RD, (R) RIVERSIDE, (R) ROADWAY TO TRANSITWAY, (L) TRANSITWAY TO HURDMAN.	
10	Lyon Station	6
8:45	Hurdman Station C	
8:50	Billings Bridge Station 1A	
8:58	Carleton University B	
9:01	Bronson / Sunnyside	
9:15	Slater/Bay	
9:18	Lyon Station B QUEEN, (R) LYON, (L) SLATER, (R) OCONNOR, (L) ISABELLA, FOLLOW RAMP TO QUEENSWAY EAST, EXIT ST.LAURENT SOUTH, (R) BELFAST TO ST.LAURENT DEPOT.	
9:40	St L North Garage	

	5 Weekday e: April 28, 2025	(TG 0) Type: 60
Routes:	47, 80, 87, 94, 680	
5:29	St L North Garage	Trip N°
5:39	(Sign-on) St L North Garage (L) BELFAST, (L) ST LAUREN ROADWAY, (R) RAMP TO UF LAURENT TERMINAL.	
47	Russell/Hydro	1
5:45	St Laurent Station A	
5:56	Walkley / Lancaster	
6:07	Russell/Hydro	
	RUSSELL, (L) HAWTHORNE (L) CONROY, (L) BANK, (R) [
94	Leitrim P&R	2
6:27	Dun Skipper / Ceda	- Creek
6:33	Kelly Farm	
6:41	Leitrim P&R A	
680	Merivale/H.S. This is a school trip	3
7:10	Spratt/Owls Cabin	
7:20	River/Borbridge	
7:28	Leikin	
7:35	Merivale/Slack	
7:45	Merivale/H.S.	
	VIEWMOUNT, (L) GRANT CA MACDONALD, (L) MERIVALE SCHEDULE.	
80	L Dvdsn HS This is a school trip	4
8:00	Leikin	
8:32	L Dvdsn HS	
87	Tunney's Station	5
8:57	Baseline Station 2A	
9:12	Carlingwood	
9:27	Tunney's Station C ROADWAY TO SCOTT, (L) S PARKDALE, (L) RAMP TO QU EXIT ST.LAURENT BLVD., (F	JEENSWAY EAST,
	RELEAST TO STI ALIRENT I	

BELFAST TO ST.LAURENT DEPOT.

9:49 St L North Garage

90021	6 Weekday	(TG 0)
Effective	: April 28, 2025	Type: 60
Routes: 1	14, 618, 622	
5:31	St L North Garage	Trip N°
	(Sign-on)	
5:41	St L North Garage	
	(L) BELFAST, (L) ST.LAURI TO QUEENSWAY WEST, E PARKDALE, (L) SCOTT, (R STATION.	XIT PARKDALE, (R)
14	St Laurent Station	on 1
6:06	Tunney's Station E	
6:09	Parkdale/Wllngtn	
6:21	Gladstone / Bank	
6:31	Rideau C. E B	
6:38	N River/McArthur	
6:49	St Laurent Station	
	CONTINUE ROADWAY TO RAMP TO ST.LAURENT, (L	
	FOLLOW RAMP TO 417 EA (R) TRIM, (L) MILLENNIUM	
618	ÉS Louis Riel	2
	This is a school trip	
7:26	Millennium Prk 2A	
7:34	Brian Coburn / Lak	eridge
7:42	Jeanne D'Arc / Inn	es
7:52	Forest Valley / St.	Joseph
8:04	ÉS Louis Riel	
622	Colonel By HS This is a school trip	3
8:18	Chapel Hill / P & R	Α
8:21	Renaud/Saddleridg	де
8:53	Gloucster HS	
8:59	Colonel By HS	U DOAD 50110W
	(R) OGILVIE, (L) MONTREA RAMP TO 174 WEST, EXIT	
	(L) ST.LAURENT BLVD., (R DEPOT.) BELFAST TO
9:22	St L North Garage	
	•	

	1	

900217	7 Weekday	(TG 0)	
Effective	: April 28, 2025	Type: ELNI	
Routes: 1	9, 33, 234		
5:35	St L South Garage	Trip	N°
	(Sign-on)		
5:45	St L South Garage		
	(L) BELFAST, (L) ST.LAURENT ROADWAY, FOLLOW RAMP TO		
	OF ST.LAURENT STATION.		
19	Parliament Station		1
5:51	St Laurent Station D		
5:56	Tech Learn Ctr Dep		
6:02	Montreal / Marier		
6:07	Beechwood / Crichtor	1	
6:13	Rideau / Charlotte		
6:20	Mackenzie King Br - \	ΝB	
6:24	Parliament Station B	(D) ALDEDT (D)	
	CONTINUE QUEEN, (L) BANK, KENT TO LAYUP	(R) ALBERT, (R)	
	(R) QUEEN TO PARLIAMENT S BELOW FOR LAYUP LOCATIO		
19	St Laurent Station		
6:35	Parliament Station A		
6:37	Mackenzie King Br - E	=B	
6:44	Tormey / Charlotte		
6:54	Montreal / Marier		
7:01	Frances / Donald		
7:08	St Laurent Station C		
	CONTINUE ROADWAY TO LOV		
	RAMP TO ST.LAURENT, (L) ST FOLLOW RAMP TO 417 EAST,		
	LINE, (R) ST-JOSEPH, (L) TEN	TH LINE, (L)	
	BRIAN COBURN BLVD, (R) LAN	VERIDGE.	
234	Blair Station		3
7:35	Harvest Valley / Lake	-	
8:02	Orleans Park & Ride	4A	
8:13	Blair Station C		
33	Portobello Loop		4
8:15	Blair Station D		
8:25	Jeanne D'Arc / Hwy 1	74 1B	
8:28	Orleans Station 1B		

8:34 8:38 8:45 8:53	Tenth Line/Charlemagne Princess Louise/Montcrest Valin / Portobello Portobello Loop	
9:00 9:05 9:10 9:14 9:21	Orleans Station Portobello Loop Valin / Portobello Princess Louise/Montcrest Tenth Line/Charlemagne Orleans Station 2C CONTINUE ROADWAY TO (R) ON PLACE D ORLEANS DRIVE, (L) CHAMPLAIN, FOLLOW RAMP TO HIGHWAY 174 WEST, QUEENSWAY, EXIT ST.LAURENT SOUTH, (R) BELFAST TO DEPOT.	5
9:43	St L South Garage	

90021	8 Weekday	(TG 0)
Effective	e: April 28, 2025	Type: 60
Routes:	14, 19, 221, 619	
5:36	St L North Garage	Trip N°
	(Sign-on)	•
5:46	St L North Garage	
	(L) BELFAST, (L) ST.LAUREN	
	QUEENSWAY WEST, EXIT N MACK BRIDGE, ALBERT, (R)	• •
	TO SCHEDULE.	
19	St Laurent Station	1
6:05	Parliament Station A	
6:07	Mackenzie King Br -	EB
6:14	Tormey / Charlotte	
6:24	Montreal / Marier	
6:31	Frances / Donald	
6:38	St Laurent Station C	
	CONTINUE ROADWAY TO LO RAMP TO ST.LAURENT, (L) S	, , ,
	FOLLOW RAMP TO 417 EAS	Γ, CONTINUE 174,
	(R) CAMERON, (R) OLD MON WAIT EXCESS TIME IN FROM	
	STATION, THEN (R) KEVIN, (STATION PARKING LOT, (L)	
	ROAD, (L)CAMERON.	JED MONTNEAL
221	Blair Station	2
7:06	Cameron / Old Mont	real
7:25	Cardinal Creek / Old	Montreal
7:32	Trim Park & Ride 2A	
7:39	Orleans Park & Ride	4A
7:50	Blair Station C	
619	ÉS Louis Riel	3
	This is a school trip	
8:03	Blair Station H	
8:11	L B Pearsn HS	
8:24	ÉS Louis Riel	
	CONTINUE ROADWAY, (R) B	
	MONTREAL ROAD, QUEENS ST.LAURENT, (L) ST.LAUREN	
	ST.LAURENT STATION.	
14	Tunney's Station	4
0.40	011 1011 5	

8:42 St Laurent Station D

8:57	N River/McArthur
9:08	Rideau C. W A
9:16	Gladstone / Bank
9:26	Parkdale/Wllngtn
9:36	Tunney's Station E
	ROADWAY TO SCOTT, (L) SCOTT, (R)
	PARKDALE, (L) RAMP TO QUEENSWAY EAST,
	EXIT ST.LAURENT BLVD., (R) ST.LAURENT, (R)
	BELFAST TO ST.LAURENT DEPOT.
9:58	St L North Garage

	Weekday : April 28, 2025 , 9, 112, 610	(TG 0) Type: 60
5:42	St L North Garage	Trip N°
5:52	(Sign-on) St L North Garage (R) BELFAST, (L) TRAINYARDS TERMINAL, (R) ROADWAY TO (L) TRANSITWAY TO HURDMA LOOP TO PARKING AREA, WA	TRANSITWAY, N STATION,
9	Daly / Nicholas	1
6:03	Hurdman Station D	
6:09	Vanier Parkway / Don	ald
6:14	Beechwood / Crichton	l
6:18	LB Pearsn Bldg	
6:26	Daly / Nicholas	
9	Hurdman Station	2
6:28	Daly / Nicholas	
6:33	LB Pearsn Bldg	
6:40	Beechwood / Crichton	ı
6:45	Vanier Parkway / Don	ald
6:53	Hurdman Station B	
	TRANSITWAY SOUTH, (R) ROALOWER LEVEL OF BILLINGS B (R) TO LAY UP AREA.	
112	Baseline Station	3
7:04	Billings Bridge Station	3B
7:14	Pr. of Wales/Meadwln	ds
7:20	Fisher / Viewmount	
7:26	Merivale/Viewmount	
7:34	Baseline Station 2A	
610	St-Pius HS This is a school trip	4
7:42	Baseline Station 1B	
7:54	Merivale/Viewmount	
8:09	St-Pius HS	
	FISHER, (R) BASELINE, HEROI CENTRE ROAD, (R) INTO BILLI STATION.	

Rideau C. E

8:25	Billings Bridge Station 4C
8:32	Lansdowne
8:39	Gladstone / Bank
8:47	Parliament Station A
8:51	Rideau C. E B
	RIDEAU, (R) DALHOUSIE, (R) BESSERER, (L) NICHOLAS CONTINUE TO RAMP FOR
	QUEENSWAY EAST, EXIT ST LAURENT, (R) ST
	LAURENT, (R) BELFAST TO ST.LAURENT
	DEPOT.
9:11	St L North Garage

90022	0 Weekday	(TG 0)
Effective	e: April 28, 2025	Type: 60
Routes:	256, 630	
5:55	St L North Garage	Trip N°
	(Sign-on)	
6:05	St L North Garage	
256	Tunney's Station	1
6:43	Templeford/Cope	
6:54	Bridgestone / Foxhall	
7:06	Richmond/Hunt Club	
7:38	Tunney's Station C	
	ROADWAY TO SCOTT, (L) SCO	,
	PARKDALE, (L) RAMP TO QUE HIGHWAY 174 EAST, (R) TRIM	
	MILLENNIUM TO TIMEPOINT.	NOAD, (L)
630	Colonel By HS	2
	This is a school trip	
8:13	Millennium Prk 2A	
8:27	Jeanne D'Arc / Innes	
8:36	Jeanne D'Arc / Hwy 1	74 4A
8:43	Blair Station H	
8:49	Gloucster HS	
8:58	Colonel By HS	
0.00	(R) OGILVIE, (L) MONTREAL R	OAD, FOLLOW
	RAMP TO 174 WEST, EXIT ST.	
	(L) ST.LAURENT BLVD., (R) BE DEPOT.	ELFAST TO
9:21	St L North Garage	
	9	



90022	1 Weekday	(TG 0)
Effective	e: April 28, 2025	Type: 60
Routes:	14, 86, 679, 696	
5:59	St L North Garage	Trip N°
	(Sign-on)	
6:09	St L North Garage	
	(L) BELFAST, (L) ST LAURENT ROADWAY, (R) RAMP TO UPP LAURENT TERMINAL.	
14	Tunney's Station	1
6:15	St Laurent Station D	
6:26	N River/McArthur	
6:34	Rideau C. W A	
6:42	Gladstone / Bank	
6:49	Parkdale/Wllngtn	
6:57	Tunney's Station E	
	(L) SCOTT, (R) PARKDALE, (R)	
	WEST, CONTINUE TO 416 SB, FALLOWFIELD, (L) FALLOWFIE	
	ON FALLOWFIELD, (R) COBBL ROUTE.	E HILL TO
679	St Joseph HS	2
019	St Joseph HS This is a school trip	_
7:22	Cobblehill & Fallowfie	ld
7:29	Weybridge	
7:39	Greenbank / Strandhe	erd
7:50	St Joseph HS	
696	Mother Th. HS	3
	This is a school trip	
8:03	Larkin/Greenbank	
8:05	Cedarview / Jockvale	
8:12	Cobblehill / Maravista	
8:20	Kennevale	
8:28	Mother Th. HS	
86	Tunney's Station	4
8:55	Hunt Club / Antares	
9:06	Hwy 16/Stphn	
9:18	Baseline / Fisher	
9:24	Carling / Holland	
9:32	Holland / Scott	

9:33 Tunney's Station E

ROADWAY TO SCOTT, (L) SCOTT, (R)
PARKDALE, (L) RAMP TO QUEENSWAY EAST,
EXIT ST.LAURENT BLVD., (R) ST.LAURENT, (R)
BELFAST TO ST.LAURENT DEPOT.

9:55 St L North Garage

90022	2 Weekday	(TG 0)
Effective	e: April 28, 2025	Type: 60
Routes: 2	277, 624	
6:06	St L North Garage	Trip N°
	(Sign-on)	
6:16	St L North Garage	
	(R) BELFAST, (L) TRAINYARD TERMINAL, (R) BUSES ONLY	
	TRANSITWAY, (L) TRANSITWA	
	TRANSITWAY SOUTH, FOLLO HUNT CLUB WEST, (R) HUNT	
	WOODROFFE, (L) BUSES ONI	
	NEPEAN WOODS TO LOOP.	
277	Tunney's Station	1
6:53	Nepean Woods 1A	
7:12	Fallowfield Station 2A	A
7:23	Baseline Station	
7:43	Tunney's Station C	
	ROADWAY TO SCOTT, (L) SC TUNNEYS PASTURE DRIVEW	
	COLUMBINE, (L) PARKDALE,	(R) RAMP TO
	PARKWAY, WELLINGTON, (R) AGAIN, RIDEAU TO RIDEAU C	
	UP ON RIDEAU STREET.	ENTRE: NO EXT
624	Gloucster HS	2
	This is a school trip	
8:07	Rideau C. E B	
8:32	St Laurent Station A	
8:43	Blair Station H	
8:49	Gloucster HS	
	OGILVIE, (R) MONTREAL ROA	
	WEST, EXIT ST.LAURENT SO BELFAST.	υιπ, (κ)
9:10	St L North Garage	

	1	

900223	3 Weekday	(TG 0)
Effective	: April 28, 2025	Type: 60
Routes: 4	10, 80, 99, 277	
6:07	St L North Garage	Trip N°
	(Sign-on)	
6:17	St L North Garage	
	(L) BELFAST, (L) ST LAUR ROADWAY, (R) RAMP TO LAURENT TERMINAL.	
40	Greenboro Stati	on ¹
6:23	St Laurent Station	A
6:27	St.Laurent/Belfast	
6:30	Elmvale	
6:39	St.Laurnt/Conroy	
6:46	Queensdale/Conro	у
6:52	Bridlepath / Albion	
6:58	Greenboro Station	
	TRANSITWAY SOUTH, FO HUNT CLUB WEST, (R) HU	
	RIVERSIDE, LIMEBANK, (F	R) EARL
	ARMSTRONG, (L) INTO RI RIDE.	VERVIEW PARK AND
99	St. Francis Xavie	er HS 2
	This is a school trip	
7:29	Riverview Park & F	Ride 2A
7:36	Canyon Walk	
7:37	Spratt/Limebank	
7:40	St. Francis Xavier	HS
	(L) LIMEBANK, (R) EARL A	
	STRANDHERD BRIDGE, (F WALES, (L) MERIVALE, (L)	•
	SCHEDULE.	
80	L Dvdsn HS	3
	This is a school trip	
7:57	Leikin	
8:29	L Dvdsn HS	
	CONTINUE BERRIGAN, (L STRANDHERD, (R) WOOD	
	ONLY ROADWAY AT NEPI	
	LOOP.	
277	Tunney's Station	
8:39	Nepean Woods 1A	\

8:58	Fallowfield Station 2A
9:09	Baseline Station
9:29	Tunney's Station C
	ROADWAY TO SCOTT, (L) SCOTT, (R)
	PARKDALE, (L) RAMP TO QUEENSWAY EAST,
	EXIT ST.LAURENT BLVD., (R) ST.LAURENT, (R)
	BELFAST TO ST.LAURENT DEPOT.
9:51	St L North Garage

	24 Weekday e: April 28, 2025 7, 42, 45, 48	(TG 0) Type: 60
6:09	St L North Garage	Trip N°
	(Sign-on)	·
6:19	St L North Garage (L) BELFAST, (L) ST LAURENT ROADWAY, (R) RAMP TO UPF LAURENT TERMINAL.	
7	Carleton University	, 1
6:25	St Laurent Station D	•
6:33	Montreal/St.L	
6:44	Beechwood / Crichton	n
6:47	Rideau / Augusta	
6:52	Rideau C. W A	
6:57	Parliament Station B	
7:04	Gladstone / Bank	
7:09	Lansdowne	
7:11	Bank / Sunnyside	
7:18	Carleton University A	
48	Hurdman Station	2
7:31	Carleton University A	
7:43	Billings Bridge Station	n 4B
7:53	Featherston	
8:10	Elmvale	
8:16	Coronation / Russell	
8:24	Hurdman Station B	
45	Rehab Centre	3
8:30	Hurdman Station C	
8:37	Rehab Centre	
45	Hurdman Station	4
8:37	Rehab Centre	
8:44	Ring Road / R.M. Ho	use
8:47	Hurdman Station A	
42	Blair Station	5
8:50	Hurdman Station D	
8:57	Roadway at Belfast	

DND Startop

9:08

9:14 Cyrville / Maxime
9:20 Blair Station C
(R) ROADWAY TO BLAIR, (R) BLAIR, (R) RAMP
TO HWY 174 WEST, EXIT ST.LAURENT, (L)
ST.LAURENT, (R) BELFAST.
9:35 St L North Garage

90022	5 Weekday	(TG 0)
Effective	: April 28, 2025	Type: 60
Routes: 2	24, 622	
6:09	St L North Garage	Trip N°
	(Sign-on)	
6:19	St L North Garage	NT (B) BUOSO ON (
	(L) BELFAST, (L) ST LAURE ROADWAY, (R) RAMP TO L	
	LAURENT TERMINAL.	
24	Chapel Hill / P &	R 1
6:25	St Laurent Station	4
6:35	Blair Station A	
6:44	Ogilvie/Mtrl	
6:56	Montreal/Hwy	
7:01	Bearbrook / Westpa	ark
7:07	Innes / Eastpark	
7:10	Navan/Innes	•
7:21	Chapel Hill / P & R	A
622	L B Pearsn HS This is a school trip	2
7.44	•	۸
7:41 7:44	Chapel Hill / P & R	
7: 44 7:57	Renaud/Saddleridg Innes / Orleans	E
8:07	Innes / Tauvette	
8:22	L B Pearsn HS	
0.22	OGILVIE, (R) MONTREAL R	OAD, HIGHWAY 174
	WEST, FOLLOW BUSES ON TRANSITWAY, (R) RAMP TO	
	RAMP TO ST. LAURENT UP	
24	Gloucster HS	3
	This is a school trip	
8:38	St Laurent Station	4
8:49	Blair Station A	
8:50	Blair Station I	
8:54	Gloucster HS	OAD OUEFNOWN
	OGILVIE, (R) MONTREAL R WEST, EXIT ST.LAURENT S	
0.45	BELFAST.	
9:15	St L North Garage	

	6 Weekday e: April 28, 2025 21, 40, 226, 618, 621	(TG 0) Type: 60
6:10	St L North Garage	 Trip N°
0.10	(Sign-on)	При
6:20	St L North Garage	
	(L) BELFAST, (R) ST LAUREN INNES BYPASS, (R) NAVAN COBURN TO PARK AND RID	RD, (L) BRIAN
226	Blair Station	1
6:39	Chapel Hill / P & R A	4
6:46	Navan/Innes	
6:49	Innes / Eastpark	
6:53	Bearbrook / Westpa	rk
6:59	Montreal/Hwy	
7:03	Blair Station A	
21	Canotek	2
7:10	Blair Station D	
7:14	Shefford/Loyola	
7:16	Canotek	
	(L) SHEFFORD, (L) MONTRE HIGHWAY 174 EAST, (R) TRI ROADWAY TO MILLENIUM F	M ROAD, (L)
618	ÉS Louis Riel	3
	This is a school trip	
7:37	Millennium Prk 2A	
7:45	Brian Coburn / Lake	ridge
7:53	Jeanne D'Arc / Innes	S
8:03	Forest Valley / St. Jo	oseph
8:15	ÉS Louis Riel	
	(L) BEARBROOK, (R) INNES, (NO LAY UP ON TAUVETTE)	(R) TAUVETTE.
621	Colonel By HS	4
	This is a school trip	
8:22	Innes / Tauvette	
8:35	Bearbrook / Westpa	rk
8:44	Blair Station H	
8:51	Gloucster HS	
9:00	Colonel By HS	

	(R) OGILVIE, (L) MONTREAL ROAD, FOLLOW RAMP TO 174 WEST, EXIT ST.LAURENT, (L) ST.LAURENT, (R) RAMP TO ST.LAURENT STATION.	
9:23 9:27 9:31	Elmvale St Laurent Station A St.Laurent/Belfast Elmvale	5
9:36 9:43 9:47	St Laurent Station Elmvale St.Laurent/Belfast St Laurent Station B	6
9:53 9:57 10:01 10:15	Elmvale St Laurent/Belfast Elmvale (L) ST.LAURENT, (L) BELFAST. St L North Garage	7

	Weekday : April 28, 2025 5, 56, 111, 602	(TG 0) Type: 60
6:12	St L North Garage	Trip N°
	(Sign-on)	
6:22	St L North Garage (R) BELFAST, (L) TRAINYAR TERMINAL, (R) BUSES ONL TRANSITWAY, (L) TRANSIT TRANSITWAY SOUTH, (R) R LOWER LEVEL OF BILLINGS	Y ROADWAY TO WAY, (L) OADWAY TO
111	Baseline Station	1
6:39	Billings Bridge Stati	on 3B
6:49	Pr. of Wales/Meadw	/Inds
6:58	Meadowlands/Meriv	/ale
7:08	Baseline Station 2A	
111	Billings Bridge St	ation ²
7:10	Baseline Station 1B	
7:17	Meadowlands/Meriv	/ale
7:25	Prince of Wales/Me	adowlands
7:34	Billings Bridge Stati	on 4C
6	Rideau C. E	3
7:42	Billings Bridge Stati	on 4C
7:49	Lansdowne	
7:56	Gladstone / Bank	
8:04	Parliament Station A	Ą
8:07	RIDEAU C. E B IF MORE THAN 5 MINUTES TRIP: CONTINUE RIDEAU, (BESSERER, (R) WALLER, (F KING, (R) ELGIN, LAY UP AT TIMEPOINT FOR EXTRA TIM SCHEDULE. AVOID UNNECE RIDEAU STREET.	R) DALHOUSIE, (L) R) MACKENZIE CONFEDERATION ME, (R) RIDEAU TO
602	ÉS LaSalle This is a school trip	4
8:21	Rideau C. E B	
8:30	ÉS LaSalle	
	CONTINUE OLD ST. PATRIC (L) ST.PATRICK,(R) KING EL AROUND THE ROUND ABOU STREET TO FACE SOUTH C	DWARD, GO UT AT UNION

TO TIMEPOINT.

56	Tunney's Station	5
8:40	Union	
8:54	Lees Station A	
9:11	Preston / Carling A	
9:14	Inglewood at Hospital	
9:20	Tunney's Station E ROADWAY TO SCOTT, (L) SCOTT, (R) PARKDALE, (L) RAMP TO QUEENSWAY EAST, EXIT ST.LAURENT BLVD., (R) ST.LAURENT, (R) BELFAST TO ST.LAURENT DEPOT.	
9:42	St L North Garage	

			1	
90022	•	(TG 0)		
Effective: April 28, 2025 Type: 60				
	14, 41, 633			
6:13	St L North Garage	Trip	N°	
	(Sign-on)			
6:23	St L North Garage	(D) BUCEC ONLY		
	(L) BELFAST, (L) ST LAURENT, ROADWAY, (R) RAMP TO UPP			
	LAURENT TERMINAL.			
41	Billings Bridge Stat	tion	1	
6:29	St Laurent Station A			
6:37	St.Laurent/Belfast			
6:44	Elmvale			
6:54	Walkley / Ryder			
6:59	Heron / Baycrest			
7:08	Billings Bridge Station	3B		
41	St Laurent Station		2	
7:12	Billings Bridge Station	4B		
7:21	Heron / Alta Vista			
7:23	1830 Walkley (east of	Heron)		
7:33	Elmvale			
7:38	St.Laurent/Belfast			
7:44	St Laurent Station B			
633	L B Pearsn HS		3	
	This is a school trip			
7:51	St Laurent Station A			
8:02	Charlton / Matheson			
8:15	L B Pearsn HS			
	OGILVIE, (R) MONTREAL ROAI WEST, FOLLOW BUSES ONLY			
	TRANSITWAY, (R) RAMP TO S			
	RAMP TO ST. LAURENT UPPE			
14	Tunney's Station		4	
8:29	St Laurent Station D			
8:44	N River/McArthur			
8:55	Rideau C. W A			
9:03	Gladstone / Bank			
9:13	Parkdale/Wllngtn			

9:23

Tunney's Station E

ROADWAY TO SCOTT, (L) SCOTT, (R)
PARKDALE, (L) RAMP TO QUEENSWAY EAST,
EXIT ST.LAURENT BLVD., (R) ST.LAURENT, (R)
BELFAST TO ST.LAURENT DEPOT.


9:45 St L North Garage



	Yeekday (TG e: April 28, 2025 Type: 60 40, 163, 669	0)
6:15		rip N°
	(Sign-on)	•
6:25	St L North Garage (L) BELFAST, (R) ST.LAURENT, (L) CONROY, QUEENSDALE.	(R)
40	South Keys	1
	This is a school trip	
6:44	Queensdale/Conroy	
6:50	Bridlepath / Albion	
6:57	South Keys A	
163	Terry Fox Station	2
7:35	West Ridge/Hazeldean	
7:43	Main/Carp	
7:52	Granite Ridge	
8:04	Castlefrank / Hazeldean	
8:09	Terry Fox Station 3B	
669	Bell HS - REAR SERVICE	3
	STOP	
	This is a school trip	
8:31	Bayshore / Carling	
8:46	Bell HS - REAR SERVICE STOP (R) CASSIDY, (L) BRUIN, (L) CEDARVIEW, (L) BASELINE, (R) RICHMOND RD., QUEENSWAY EAST, EXIT ST.LAURENT SOUTH, (R) BELFAS	/
9:25	St L North Garage	



90023	•	
	e: April 28, 2025 Type: 60	
	40, 279, 693	
6:27	•	p N°
	(Sign-on)	
6:37	St L North Garage (L) BELFAST, (R) ST.LAURENT, (L) CONROY, (R)	١
	QUEENSDALE.	,
40	South Keys	1
	This is a school trip	
6:56	Queensdale/Conroy	
7:02	Bridlepath / Albion	
7:09	South Keys A	
	CONTINUE TRANSITWAY TO HUNT CLUB	
	WEST, (R) HUNTCLUB, (L) RIVERSIDE, LIMEBANK, (R) INTO LIMEBANK STATION.	
693	St. Francis Xavier HS	2
	This is a school trip	
7:37	Limebank Station B	
7:47	St. Francis Xavier HS	
279	Tunney's Station	3
8:14	Main/Century	
8:20	Beaverwood / Scharfield	
8:29	Barrhaven Ctr 2A	
8:31	Market Place 2A	
8:32	Strandherd P&R	
8:38	Fallowfield Station 2A	
8:51	D " O' "	
	Baseline Station	
9:13	Tunney's Station C	
9:13	Tunney's Station C ROADWAY TO SCOTT, (L) SCOTT, (R)	
9:13	Tunney's Station C ROADWAY TO SCOTT, (L) SCOTT, (R) PARKDALE, (L) RAMP TO QUEENSWAY EAST,	
9:13 9:35	Tunney's Station C ROADWAY TO SCOTT, (L) SCOTT, (R)	



	e: April 28, 2025 40, 41, 47	(TG 0) Type: ELNI
6:27	St L South Garage (Sign-on)	Trip N°
6:37	St L South Garage (L) BELFAST, (L) ST.LAUREN ROADWAY, FOLLOW RAMP OF ST.LAURENT STATION.	
41	Billings Bridge St	ation ¹
6:43	St Laurent Station A	1
6:51	St.Laurent/Belfast	
6:58	Elmvale	
7:08	Walkley / Ryder	
7:13	Heron / Baycrest	
7:22	Billings Bridge Station	on 3B
41	St Laurent Station	1 2
7:27	Billings Bridge Station	on 4B
7:36	Heron / Alta Vista	
7:38	1830 Walkley (east	of Heron)
7:48	Elmvale	
7:53	St.Laurent/Belfast	
7:59	St Laurent Station B	.
47	Russell/Hydro	3
8:04	St Laurent Station A	
8:17	Walkley / Lancaster	
8:28	Russell/Hydro	
	RUSSELL, (R) HAWTHORNE RUSSELL, ST.LAURENT, (L)	
	TERMINAL.	
40	St Laurent Station	1 4
8:39	Elmvale	
8:45	St.Laurent/Belfast	
8:49	St Laurent Station B	
40	Elmvale	5
8:53	St Laurent Station A	
8:57	St.Laurent/Belfast	
9:01	Elmvale	

10	St Laurent Station
9:06	Elmvale
9:13	St.Laurent/Belfast
9:17	St Laurent Station B
	CONTINUE ROADWAY TO LOWER LEVEL, (L)
	RAMP TO ST.LAURENT, (L) ST.LAURENT, (R) BELFAST.
9:28	St L South Garage
	3

	2 Weekday e: April 28, 2025 11, 665, 668	(TG 0) Type: 60
6:29	St L North Garage	Trip N°
6:39	(Sign-on) St L North Garage (L) BELFAST, (L) ST.LAURENT WEST, EXIT EAGLESON SOUTH	
668	Holy Trinity HS This is a school trip	1
7:13	Eagleson / Bridgeston	ne
7:29	Stonehven/Bridlewoo	d
7:45	Holy Trinity HS CONTINUE WB ON KATIMAVIN FOX, (L) HAZELDEAN, (R) EAC STONEHAVEN TO BRIDLEWO ON STONEHAVEN OR BRIDLE	GLESON, (L) OD, (NO IDLING
665	Bell HS - West Enti	rance 2
8:04	Stonehven/Bridlewoo	d
8:13	Bridgestone / Foxhall	
8:20	M Hazeldn M	
8:25	Westcliffe / Robertson	า
8:34	Robertson/Richmond	
8:41	Bell HS - West Entrar	
	CONTINUE ROADWAY TO CA CASSIDY, (L) BRUIN, (L) CEDA BASELINE, (R) RICHMOND RO ACRES, (R) BUSES ONLY ROA BAYSHORE STATION.	ARVIEW, (L) DAD, (L) HOLLY
11	Laurier Station	3
8:56	Bayshore Station A	
9:07	Lincoln Mall	
9:11	Lincoln Fields Station	3B
9:12	Lincoln Heights S/C	
9:21	Richmond/Golden	
9:33	Tunney's Station E	
9:41	Bayview Stn	
9:56	Parliament Station A	

10:04 Laurier Station

(R) LAURIER, (R) NICHOLAS, (L) RAMP TO NICHOLAS SOUTH, (L) NICHOLAS SOUTHBOUND, FOLLOW RAMP TO QUEENSWAY EAST, EXIT ST.LAURENT, (R) ST.LAURENT, (R) BELFAST TO ST.LAURENT DEPOT.

10:24 St L North Garage

		ĺ
90023		TG 0)
	re: April 28, 2025 Type:	ELNI
Routes:	·	
6:33	St L South Garage	Trip N°
	(Sign-on)	
6:43	St L South Garage (L) BELFAST, (L) ST.LAURENT, (R) BUSE	EQ ONI V
	ROADWAY, FOLLOW RAMP TO UPPER	
	OF ST.LAURENT STATION.	
18	Billings Bridge Station	1
6:49	St Laurent Station D	
6:55	Belfast / Tremblay	
7:01	N River/McArthur	
7:10	Rideau C. W A	
7:19	St.Paul University	
7:31	Billings Bridge Station 3A	
18	St Laurent Station	2
7:42	Billings Bridge Station 4C	
7:52	St.Paul University	
8:05	Rideau C. E B	
8:15	N River/McArthur	
8:19	Belfast / Tremblay	
8:28	St Laurent Station B	
47	Russell/Hydro	3
8:35	St Laurent Station A	
8:48	Walkley / Lancaster	
8:58	Russell/Hydro	
	RUSSELL, (R) HAWTHORNE, CONTINUE RUSSELL, ST.LAURENT, (L) BELFAST.	Ī
9:15	St L South Garage	
	3	



		i
90023	4 Weekday	(TG 0)
Effective	e: April 28, 2025 Type	e: ELNI
Routes:	17, 20, 24	
6:33	St L South Garage	Trip N°
	(Sign-on)	
6:43	St L South Garage	
	(L) BELFAST, (L) ST.LAURENT, (R) OG BLAIR, (L) MONTREAL RD, (R) BURMA	
	CONTINUE WANAKI TO SCHEDULE.	` ,
17	Parliament Station	1
7:00	Wanaki/Mikinak	
7:07	Brittany	
7:10	Montreal/St.L	
7:20	Rideau / Charlotte	
7:27	Rideau C. W A	
7:30	Parliament Station B	
	CONTINUE QUEEN, (R) KENT, (R) WELLINGTON, CONTINUE RIDEAU TO	1
	SCHEDULE.	,
20	St Laurent Station	2
7:42	Rideau C. E B	
7:47	St-Patrick Brdg	
7:52	White Fathers	
8:04	Brittany	
8:07	Montfort Hospital	
8:20	St Laurent Station C	
24	Chapel Hill / P & R	3
8:24	St Laurent Station A	
8:37	Blair Station A	
8:48	Ogilvie/Mtrl	
8:59	Montreal/Hwy	
9:07	Bearbrook / Westpark	
9:14	Innes / Eastpark	
9:19	Navan/Innes	
9:33	Chapel Hill / P & R A	
	(R) BRIAN COBURN, (R) NAVAN, (L) BLACKBURN BYPASS, INNES, (R) ST.	LAURENT
	(L) BELFAST.	,
9:57	St L South Garage	



900235 Weekday		(TG 0)
Effective	e: April 28, 2025	Type: ELNI
Routes:	43, 92, 197	
6:34	St L South Garage	Trip N°
	(Sign-on)	
6:44	St L South Garage	
	(L) BELFAST, (R) ST.LAURENT LORRY GREENBERG.	, (L) CONROY TO
43	Greenboro Station	1
7:00	Lorry Greenbrg/Conro	у
7:04	Johnston / Conroy	
7:09	Tapiola / Johnston	
7:19	Greenboro Station A	
197	Greenboro Station	2
7:29	Greenboro Station B	
7:31	South Keys Station E	
7:43	EY Centre A	
7:46	Croil / Paul Benoit	
8:00	South Keys A	
8:02	Greenboro Station C	
92	Hurdman Station	3
8:06	Greenboro Station B	
8:09	South Keys Station E	
8:16	Paul Anka/Uplands	
8:32	Walkley Station C	
8:51	Billings Bridge Stn 2A	
8:56	Hurdman Station B TRANSITWAY EAST, (R) 1ST R TERMINAL, (L) TRAINYARDS R BELFAST TO ST.LAURENT DEI	OAD, (R)
9:15	St L South Garage	



90023		(TG 0)
	e: April 28, 2025	Type: ELNI
Routes:	92, 197, 294	
6:35	St L South Garage	Trip N°
	(Sign-on)	
6:45	St L South Garage	
294	Greenboro Station	1
7:04	Lester / Meandering	
7:20	Greenboro Station C	
	TRANSITWAY SOUTH TO HUNT	
	(R) BANK (R) LESTER TO MEAD	
294	Greenboro Station	2
7:39	Lester / Meandering	
7:55	Greenboro Station C	
197	Greenboro Station	3
8:00	Greenboro Station B	
8:02	South Keys Station E	
8:14	EY Centre A	
8:17	Croil / Paul Benoit	
8:31	South Keys A	
8:33	Greenboro Station C	
92	Hurdman Station	4
8:38	Greenboro Station B	
8:41	South Keys Station E	
8:47	Paul Anka/Uplands	
9:01	Walkley Station C	
9:21	Billings Bridge Stn 2A	
9:26	Hurdman Station B	
	TRANSITWAY EAST, (R) 1ST RO	,
	TERMINAL, (L) TRAINYARDS ROBELFAST TO ST.LAURENT DEF	,
9:45	St L South Garage	



900237 Weekday (TG 0) Effective: April 28, 2025 Type: 60 Routes: 40, 74, 198 6:37 St L North Garage Trip N° (Sign-on) St L North Garage 6:47 (L) BELFAST, (L) ST LAURENT, (R) BUSES ONLY ROADWAY, (R) RAMP TO UPPER LEVEL OF ST LAURENT TERMINAL. **Greenboro Station** 40 6:53 St Laurent Station A 6:57 St.Laurent/Belfast 7:01 Elmvale St.Laurnt/Conroy 7:12 Queensdale/Conroy 7:19 Bridlepath / Albion 7:25 Greenboro Station A 7:32 2 **Limebank Station** 198 7:43 Greenboro Station B South Keys Station E 7:45 Riverside/Hunt Club 7:58 River Rd / Leitrim 8:04 8:10 Riverview Park & Ride 1A 8:16 Limebank Station C 74 **Tunney's Station** 8:22 Limebank Station H 8:28 Riverview Park & Ride 2A 8:37 Nepean Woods 2A 8:47 Fallowfield Station 2A 8:58 Baseline Station 2B 9:06 Queensway Stn 2A 9:08 Lincoln Fields Station 2A 9:15 Westboro B Tunney's Station C 9:21 ROADWAY TO SCOTT, (L) SCOTT, (R) PARKDALE, (L) RAMP TO QUEENSWAY EAST, EXIT ST.LAURENT BLVD., (R) ST.LAURENT, (R) BELFAST TO ST.LAURENT DEPOT. St L North Garage

9:43



90023	8 Weekday	(TG 0)
Effective	e: April 28, 2025	Type: 60
Routes:	14, 163, 663, 667	
6:37	St L North Garage	Trip N°
	(Sign-on)	
6:47	St L North Garage (L) BELFAST, (L) ST.LAUREN	T, (R) RAMP TO
	QUEENSWAY WEST, FOLLO EXIT HUNT CLUB, (R) HUNT	W 416 SOUTH,
	RICHMOND ROAD, (R) HOPE ACCEPTANCE.	
667	Holy Trinity HS This is a school trip	1
7:17	Acceptance / Hopes	ide
7:28	Stonehven/Bridlewoo	od
7:43	Holy Trinity HS	
	CONTINUE WB ON KATIMAV FOX(R) ROLAND MICHENER	
	ROLAND MICHENER TO TER	
663	Earl of March HS This is a school trip	2
7:55	Terry Fox Station 4A	
8:06	Goulbourn Forced R	
8:13	Teron/Beaverbrk	
8:19	Earl of March HS	
	CONTINUE ROADWAY TO THE PARKWAY, (R) TERON,	
	TERRY FOX, (R) LORD BYNG STATION.	
163	West Ridge/Hazel	dean 3
8:31	Terry Fox Station 4B	
8:36	Castlefrank / Hazeld	ean
8:49	Granite Ridge	
8:58	Main/Carp	
9:03	West Ridge/Hazelde	an
14	Tunney's Station	4
9:46	St Laurent Station D	
10:00	N River/McArthur	
10:10	Rideau C. W A	
10:19	Gladstone / Bank	

10:27 Parkdale/Wllngtn

10:36 Tunney's Station E

ROADWAY TO SCOTT, (L) SCOTT, (R)

PARKDALE, (L) RAMP TO QUEENSWAY EAST,

EXIT ST.LAURENT BLVD., (R) ST.LAURENT, (R)

BELFAST TO ST.LAURENT DEPOT.

10:58 St L North Garage

90023)
Routes:	e: April 28, 2025 Type: 60 99, 679	
6:37		p N°
6:47	St L North Garage (L) BELFAST, (L) ST LAURENT, QUEENSWAY WEST, FOLLOW 416 SOUTH, EXIT FALLOWFIELD, (L) FALLOWFIELD, (L) AGAIN ON FALLOWFIELD, (R) COBBLEHILL.	
679	St Joseph HS This is a school trip	1
7:17	Cobblehill & Fallowfield	
7:24	Weybridge	
7:34	Greenbank / Strandherd	
7:45	St Joseph HS GREENBANK, (R) MARKETPLACE, (R) TRANSITWAY TO BARRHAVEN CENTRE	
	Limebert Ctation	
99	Limebank Station	
99 7:56	Barrhaven Ctr 1A	2
• •		2
7:56	Barrhaven Ctr 1A	2
7:56 8:07	Barrhaven Ctr 1A Nepean Woods 1A	2
7:56 8:07 8:15	Barrhaven Ctr 1A Nepean Woods 1A River/Borbridge	2
7:56 8:07 8:15 8:23	Barrhaven Ctr 1A Nepean Woods 1A River/Borbridge Canyon Walk	3
7:56 8:07 8:15 8:23 8:31	Barrhaven Ctr 1A Nepean Woods 1A River/Borbridge Canyon Walk Limebank Station C	
7:56 8:07 8:15 8:23 8:31	Barrhaven Ctr 1A Nepean Woods 1A River/Borbridge Canyon Walk Limebank Station C Barrhaven Ctr	
7:56 8:07 8:15 8:23 8:31 99 8:35	Barrhaven Ctr 1A Nepean Woods 1A River/Borbridge Canyon Walk Limebank Station C Barrhaven Ctr Limebank Station A	
7:56 8:07 8:15 8:23 8:31 99 8:35 8:40	Barrhaven Ctr 1A Nepean Woods 1A River/Borbridge Canyon Walk Limebank Station C Barrhaven Ctr Limebank Station A Canyon Walk Nepean Woods 2A Barrhaven Ctr 1A	
7:56 8:07 8:15 8:23 8:31 99 8:35 8:40 8:52	Barrhaven Ctr 1A Nepean Woods 1A River/Borbridge Canyon Walk Limebank Station C Barrhaven Ctr Limebank Station A Canyon Walk Nepean Woods 2A	
7:56 8:07 8:15 8:23 8:31 99 8:35 8:40 8:52 9:00	Barrhaven Ctr 1A Nepean Woods 1A River/Borbridge Canyon Walk Limebank Station C Barrhaven Ctr Limebank Station A Canyon Walk Nepean Woods 2A Barrhaven Ctr 1A	



90024	0 Weekday	(TG 0)		
Effective: April 28, 2025 Type: 60				
Routes: 2	265, 663, 667			
6:39	St L North Garage	Trip N		
	(Sign-on)			
6:49	St L North Garage	(D) DAMP TO		
	(L) BELFAST, (L) ST.LAURENT QUEENSWAY WEST, FOLLOW			
	EXIT HUNT CLUB, (R) HUNT C RICHMOND ROAD, (R) HOPE S	,		
	ACCEPTANCE.	SIDE NOAD, (N)		
667	Holy Trinity HS			
	This is a school trip			
7:19	Acceptance / Hopesic	de		
7:30	Stonehven/Bridlewoo	d		
7:45	Holy Trinity HS			
	CONTINUE WB ON KATIMAVIK FOX(R) ROLAND MICHENER, (,		
	ROLAND MICHENER TO TERR			
663	Earl of March HS			
	This is a school trip			
7:57	Terry Fox Station 4A	_		
8:08	Goulbourn Forced Rd			
8:15	Teron/Beaverbrk			
8:21	Earl of March HS CONTINUE ROADWAY TO THE	= PARKWAY (R)		
	THE PARKWAY, (R) TERON, (F	R) CAMPEAU, (L)		
	TERRY FOX, (R) LORD BYNG STATION.	TO TERRY FOX		
265	Tunney's Station			
8:37	Terry Fox Station 4B			
8:49	Varley/Beaverbrook			
9:01	Teron/Penfield			
9:04	Eagleson P&R 2A			
9:37	Tunney's Station C			
	ROADWAY TO SCOTT, (L) SCOPARKDALE, (L) RAMP TO QUE	OTT, (R) EENSWAY EAST.		
	EXIT ST.LAURENT BLVD., (R)	ST.LAURENT, (R)		
9:59	St L North Garage	PO1.		
0.00	C. E Horar Garage			

	1	

90024	1 Weekday	(TG 0)
Effective: April 28, 2025 Type: 60		
Routes: 6	611, 634, 641	
6:41	St L North Garage	Trip N
	(Sign-on)	
6:51	St L North Garage (L) BELFAST, (L) ST.LAUREN BLAIR, (L) RAMP TO HIGHWA FOLLOW RAMP TO PLACE D CROSS PLACE D ORLEANS D ORLEANS STATION.	AY 174 EAST, ORLEANS,
634	College Catholiqu	e Mer
	Bleue This is a school trip	
7:09	Orleans Station 2C	
7:15	Orleans/Jeanne D'A	rc
7:22	Innes / Orleans	
7:29	Renaud/Saddleridge	
7:38	College Catholique I CONTINUE ON RENAUD TO	
641	ÉS Louis Riel This is a school trip	:
7:49	Renaud/Compass	
7:56	Saddleridge / Renau	ıd
8:04	Innes / Orleans	
8:17	ÉS Louis Riel	
611	ÉS Gisele Lalonde This is a school trip)
8:24	Forest Valley / St. Jo	seph
8:49	ÉS Gisele Lalonde CONTINUE ROADWAY, MILL ROAD, (L) INNES, BLACKBUF (R) ST.LAURENT, (L) BELFAS	RN BYPASS, INNES,
9:30	St L North Garage	



900242	2 Weekday	(TG 0)
	: April 28, 2025	Type: 60
Routes: 3	=	
6:43	St L North Garage	Trip N°
	(Sign-on)	-
6:53	St L North Garage	
	(L) BELFAST, (R) ST.LAURENT, BLACKBURN BYPASS, INNES, (
	(R) SWEETVALLEY TO TENTH L	
35	St-Peters HS	1
	This is a school trip	
7:19	Sweet Valley / Tenth L	ine
7:23	Harvest Valley / Lakeri	
7:36	Charlemagne / Bottriel	
7:41	St-Peters HS	
	CHARLEMAGNE, (L) TENTH LIN VALLEY, (R) LAKERIDGE, FOLL	
	BACK TO HARVEST VALLEY.	OW EMERIBGE
35	Colonel By HS	2
	This is a school trip	
8:07	Harvest Valley / Lakeri	idge
8:20	Charlemagne / Bottriel	
8:33	Orleans Station 2C	
8:35	Orleans Park & Ride 4	
8:38	Jeanne D'Arc / Hwy 17	74 2A
8:46	Blair Station H	
8:54	Ogilvie/Mtrl	
8:59	Colonel By HS	AD FOLLOW
	(R) OGILVIE, (L) MONTREAL RC RAMP TO 174 WEST, EXIT ST.L	AURENT BLVD,
	(L) ST.LAURENT BLVD., (R) BEL DEPOT.	FAST TO
9:22	St L North Garage	
	· ·	



90024	3 Weekday	(TG 0)
Effective	Type: 60	
Routes: 1	10, 14	
6:50	St L North Garage	Trip N
	(Sign-on)	
7:00	St L North Garage	
	(L) BELFAST, (L) ST.LAURENT TO QUEENSWAY WEST, EXIT	
	PARKWAY, (R) VANIER PKWY	', (R)
	BEECHWOOD, (L) SPRINGFIE PASSENGERS ALONG SPRIN	
	MAPLE LANE.	,,,,
10	Immaculata HS	
	This is a school trip	
7:18	Springfield/Maple Lar	ne
7:40	Mackenzie King Br -	EB
7:51	Lees Station A	
7:58	Immaculata HS	
	MAIN, (R) RAMP TO RIVERSID (L) INDUSTRIAL, (L) TRANSIT	DE, (R) RIVERSIDE, WAY TO
	HURDMAN STATION, (R) TRA (L) ROADWAY TO ST.LAUREN	
	ROADWAY TO UPPER LEVEL	
	STATION.	
14	Tunney's Station	
8:14	St Laurent Station D	
8:29	N River/McArthur	
8:40	Rideau C. W A	
8:48	Gladstone / Bank	
8:58	Parkdale/Wllngtn	
9:08	Tunney's Station E ROADWAY TO SCOTT, (L) SC	OTT (B)
	PARKDALE, (L) RAMP TO QUE	
	EXIT ST.LAURENT BLVD., (R) BELFAST TO ST.LAURENT DE	
9:30	St L North Garage	
-	- 3-	

	1	

900244 Weekday (TG 0)			
Effective: April 28, 2025 Type: 60			
Routes:	14, 30, 35		
6:57	St L North Garage	Trip N°	
	(Sign-on)		
7:07	St L North Garage		
	(L) BELFAST, (L) ST LAURENT, ROADWAY, (R) RAMP TO UPPE		
	LAURENT TERMINAL.		
14	Tunney's Station	1	
7:13	St Laurent Station D		
7:26	N River/McArthur		
7:35	Rideau C. W A		
7:43	Gladstone / Bank		
7:51	Parkdale/Wllngtn		
8:02	Tunney's Station E		
	ROADWAY TO SCOTT, (L) SCO HOLLAND, (L) WELLINGTON, (F		
	RAMP TO QUEENSWAY EAST,	HWY174 EAST,	
	EXIT JEANNE D'ARC SOUTH TO		
30	ÉS Gisele Lalonde	2	
	This is a school trip		
8:24	Jeanne D'Arc / Grey N	luns	
8:33	Jeanne D'Arc / Innes		
8:41	Brian Coburn/Lakerido	ge EB	
8:50	ÉS Gisele Lalonde		
35	Orleans Station	3	
9:01	Sweet Valley / Tenth L	_ine	
9:05	Harvest Valley / Laker	idge	
9:18	Charlemagne / Bottrie	I	
9:23	Tenth Line/Charlemag	jne	
9:31	Orleans Station 2C		
	CONTINUE ROADWAY TO (R) (
	ORLEANS DRIVE, (L) CHAMPLA RAMP TO HIGHWAY 174 WEST	, EXIT	
0.50	ST.LAURENT SOUTH, (R) BELF	AST TO DEPOT.	
9:53	St L North Garage		



90024	5 Weekday	(TG 0)
Effective	: April 28, 2025	Type: 60
Routes: 7	7, 48	
7:02	St L North Garage	Trip N°
	(Sign-on)	
7:12	St L North Garage	
	(R) BELFAST, (L) TRAINYARI TERMINAL, (R) ROADWAY 1	
	(L) TRANSITWAY TO HURDN	MAN STATION,
	LOOP TO PARKING AREA, V	
48	Carleton Universi	ty ¹
7:22	Hurdman Station D	
7:30	Coronation / Russell	
7:36	Elmvale	
7:54	Featherston	
8:07	Billings Bridge Station	
8:19	Carleton University	Α
7	St Laurent Station	1 2
8:25	Carleton University	Д
8:30	Bank / Grove	
8:34	Lansdowne	
8:41	Gladstone / Bank	
8:49	Parliament Station A	١
8:53	Rideau C. E B	
8:55	Rideau / King Edwa	rd
9:00	St-Patrick Brdg	
9:13	Montreal/St.L	
9:25	St Laurent Station C	
	CONTINUE ROADWAY TO LO RAMP TO ST LAURENT, (L)	
0.00	BELFAST.	
9:36	St L North Garage	



90024 Effective	6 Weekday e: April 28, 2025	(TG 0) Type: 60
Routes:	•	
7:04	St L North Garage (Sign-on)	Trip N°
7:14	St L North Garage (L) BELFAST, (R) ST.LAURENT INNES BYPASS, (R) NAVAN RI COBURN TO PARK AND RIDE.	
637	St-Mats HS This is a school trip	1
7:33	Chapel Hill / P&R B	
7:50	Jeanne D'Arc / Innes	
8:05	Jeanne D'Arc / Hwy 1	74 4A
8:12	St-Mats HS FROM LOOP IN FRONT OF SC BILLBERRY, (R) JEANNE D AR LINE, (R) SWEET VALLEY TO TENTH LINE.	C, (R) TENTH
35	Blair Station	2
8:32	Sweet Valley / Tenth	Line
8:36	Harvest Valley / Lake	ridge
8:49	Charlemagne / Bottrie	el
8:54	Tenth Line/Charlema	gne
9:02	Orleans Station 2C	
9:04	Orleans Park & Ride	
9:07	Jeanne D'Arc / Hwy 1	74 2A
9:17	Blair Station C (R) ROADWAY TO BLAIR, (R) E TO HWY 174 WEST, EXIT ST.L ST.LAURENT, (R) BELFAST.	
9:32	St L North Garage	



90024 Effective	e: April 28, 2025	(TG 0) Type: 60
7:17	St L North Garage	Trip N°
	(Sign-on)	
7:27	St L North Garage	
	(L) BELFAST, (L) ST LAUREN WEST, EXIT BRONSON, (L) B CARLING, (R) PRESTON TO S	RONSON, (R)
8	Museum of History	, 1
7:46	Preston / Carling D	
7:51	Pimisi Stn A	
7:54	T. de la Chaud.	
7:58	Museum of History	
8	Preston / Carling	2
8:00	Museum of History	
8:07	T. de la Chaud.	
8:13	Pimisi Stn B	
8:21	Preston / Carling C	
	CONTINUE CARLING WEST, (RAMP TO HIGHWAY 417 WES	
	RICHMOND, (L) RICHMOND, (R) HOLLY ACRES,
	(L) ROADWAY TO BAYSHORE	
81	Tunney's Station	3
8:38	Bayshore Station A	
8:51	Pinecrest	
9:07	Central Park / Meriva	ıle
9:21	Carling / Kirkwood	
9:31	Tunney's Station E	OTT (D)
	ROADWAY TO SCOTT, (L) SC PARKDALE, (L) RAMP TO QUI	
	EXIT ST.LAURENT BLVD., (R) BELFAST TO ST.LAURENT DE	ST.LAURENT, (R)
9:53	St L North Garage	<u>-</u> FO1.

		1	

900248 Weekday (TG 0) Effective: April 28, 2025 Type: 60 Routes: 7, 621 7:27 St L North Garage Trip N° (Sign-on) St L North Garage 7:37 (L) BELFAST, (R) ST.LAURENT, (L) INNES, (L) AGAIN ON INNES, (L) TAUVETTE. 621 L B Pearsn HS This is a school trip Innes / Tauvette 7:52 8:07 Bearbrook / Westpark 8:16 Blair Station H 8:28 L B Pearsn HS OGILVIE, (R) MONTREAL ROAD, HIGHWAY 174 WEST, FOLLOW BUSES ONLY ROADWAY TO TRANSITWAY, (R) RAMP TO ST.LAURENT, (L) RAMP TO ST. LAURENT UPPER LEVEL. 2 **Carleton University** St Laurent Station D 8:47 Montreal/St.L 8:58 Beechwood / Crichton 9:10 9:15 Rideau / Augusta 9:20 Rideau C. W A 9:26 Parliament Station B 9:33 Gladstone / Bank 9:40 Lansdowne Bank / Sunnyside 9:43 9:52 Carleton University A (CONTINUE DROPPING OFF PASSENGERS WHILE TRAVELLING ON DEADHEAD TO SUNNYSIDE) CONTINUE CAMPUS, (L) UNIVERSITY RD., SUNNYSIDE, (R) BRONSON, FOLLOW RAMP TO RIVERSIDE EAST, (R) RIVERSIDE, (R) INDUSTRIAL, (L) SANDFORD FLEMING, (R) TERMINAL, (L) TRAINYARDS ROAD, (R) BELFAST TO DEPOT.

10:16 St L North Garage



90024	9 Weekday	(TG 0)
Effective	: April 28, 2025	Type: ELNI
Routes: 6	5, 7	
7:27	St L South Garage (Sign-on)	Trip Nʻ
7:37	St L South Garage (R) BELFAST, (L) TRAINYARDS TERMINAL, (R) BUSES ONLY F TRANSITWAY, (L) TRANSITWA TRANSITWAY SOUTH, (R) ROA LOWER LEVEL OF BILLINGS B	ROADWAY TO Y, (L) ADWAY TO
6	Rideau C. E	1
7:54	Billings Bridge Station	4C
8:01	Lansdowne	
8:08	Gladstone / Bank	
8:16	Parliament Station A	
8:21	Rideau C. E B RIDEAU, (R) DALHOUSIE, (R) E NICHOLAS, FOLLOW RAMP QU WEST, EXIT BRONSON, (L) BR UNIVERSITY, CAMPUS AVE, (L TIMEPOINT.	JEENSWAY ONSON, (R)
7	St Laurent Station	2
8:40	Carleton University A	
8:45	Bank / Grove	
8:49	Lansdowne	
8:56	Gladstone / Bank	
9:04	Parliament Station A	
9:08	Rideau C. E B	
9:10	Rideau / King Edward	
9:15	St-Patrick Brdg	
9:28	Montreal/St.L	
9:40	St Laurent Station C CONTINUE ROADWAY TO LOV RAMP TO ST.LAURENT, (L) ST BELFAST.	VER LEVEL, (L) .LAURENT, (R)
9:51	St L South Garage	

	1	

90025	Weekday :: April 28, 2025	(TG 0) Type: ELNI
Routes: 3	31, 38	
7:33	St L South Garage (Sign-on)	Trip N°
7:43	St L South Garage (L) BELFAST, (R) ST. LAUR BLAIR, (R) RAMP TO 174 E	
	ROUNDABOUT AT TAYLOR TO TRIM NORTH, (R) INTO	R CREEK, RETURN
38	St-Mats HS This is a school trip	1
8:03	Trim Park & Ride 2	A
8:10	Jeanne D'Arc / Ten	th Line
8:15	Orleans Station 2C	
8:21	St-Mats HS	
	FROM LOOP IN FRONT OF BILLBERRY, (R) JEANNE D	
	CHAMPLAIN TO PLACE D	,
31	Vantage Dr	2
8:36	Orleans Station 2C	
8:48	Jeanne D'Arc / Hwy	y 174 3A
8:53	Forest Valley / St	•
8:58	Meadowglen/Orléa	ns
9:08	Vantage Dr	
31	Orleans Station	3
9:09	Vantage Dr	
9:17	Meadowglen/Orléa	
9:23	Forest Valley / St.	•
9:30	Jeanne D'Arc / Hwy	y 174 4B
9:38	Orleans Station 1B	
31	Vantage Dr	4
10:06	Orleans Station 2C	
10:18	Jeanne D'Arc / Hwy	•
10:23	Forest Valley / St	•
10:28	Meadowglen/Orléa	ns
10:38	Vantage Dr	
31	Orleans Station	5

10:39 Vantage Dr

10:47	Meadowglen/Orléans
10:53	Forest Valley / St. Joseph
11:00	Jeanne D'Arc / Hwy 174 4B
11:08	Orleans Station 1B
	CONTINUE ROADWAY TO (R) ON PLACE D
	ORLEANS DRIVE, (L) CHAMPLAIN, FOLLOW
	RAMP TO HIGHWAY 174 WEST, EXIT
	ST.LAURENT SOUTH, (R) BELFAST TO DEPOT.
11:30	St L South Garage

90040 Effective	0 Weekday e: April 28, 2025	(TG 0) Type: NI
Routes:	810	
4:00	Merivale Garage	Trip N°
	(Sign-on)	
4:10	Merivale Garage	
810	Merivale Depot	1
4:11	Merivale	
6:30	Merivale Depot AROUND PARKING LOT INTO	O DEPOT
6:36	Merivale Garage	

	1 Weekday : April 28, 2025 :3, 73, 256	(TG 0) Type: 60	
4:35	Merivale Garage	Trip N	°
4:45	(Sign-on) Merivale Garage (R) COLONNADE, (R) MERIVALE MAITLAND, WEST QUEENSWAY FOX, (L) TERRY FOX, (L) COPE, TEMPLEFORD.	, EXIT TERRY	
256	Tunney's Station		1
5:14	Templeford/Cope		
5:23	Bridgestone / Foxhall		
5:33	Richmond/Hunt Club		
6:08	Tunney's Station C		
63	Innovation P&R		2
6:16	Tunney's Station B		
6:24	Lincoln Fields Station 1	IA	
6:33	Bayshore Station B		
6:42	Teron Station		
6:53	Legget/Terry Fox		
6:57	Innovation P&R A		
7:03	Maxwell Bridge/ March	Road	
7:16	Innovation P&R B		_
63	Tunney's Station		3
7:25	Innovation P&R A		
7:30	Maxwell Bridge/ March	Road	
7:40	Innovation P&R B	24	
7:54 8:16	Eagleson Park & Ride Lincoln Fields Station 2		
8:16	Lincoln Fields Station 2		·ŧ
8:28	Tunney's Station E	ZA Relie	;1
			4
73	Limebank Station		4
8:35 8:41	Tunney's Station F Westboro A		
6.41 8:49	Lincoln Fields Station 1	IR	
8:52	Queensway Stn 1A	טו	
8:59	Baseline Station 1D		

9:09	Fallowfield Station 1A	
9:18	Leikin	
9:23	Leikin	
9:32	Riverview Park & Ride 1A	
9:33	Limebank Station C	
73	Fallowfield Station	5
9:35	Limebank Station G	
9:44	Leikin	
9:53	Fallowfield Station 2A CONTINUE TRANSITWAY NORTH, (L) WOODROFFE, (R) HUNT CLUB, (L) MERIVALE, (R) COLONNADE TO MERIVALE DEPOT.	
10:14	Merivale Garage	

900402	2 Weekday	(TG 0)
Effective	: April 28, 2025	Type: 60
Routes: 8	86, 189, 669	
4:53	Merivale Garage	Trip N°
	(Sign-on)	
5:03	Merivale Garage	
	(R) COLONNADE, (R) MERIVALE MEADOWLANDS, (R) WOODRO	
	BASELINE STATION TO SCHED	
189	Merivale Depot	1
5:20	Baseline Station 1B	
5:26	Meadowlands/Merivale	Э
5:31	Merivale/Viewmount	
5:37	Merivale Depot	
189	Baseline Station	2
5:48	Merivale Depot	
5:55	Merivale HS	
6:01	Meadowlands/Merivale	9
6:08	Baseline Station 2B	
189	Merivale Depot	3
6:20	Baseline Station 1B	
6:29	Meadowlands/Merivale	9
6:34	Merivale/Viewmount	
6:42	Merivale Depot	
189	Baseline Station	4
6:48	Merivale Depot	
6:57	Merivale HS	
7:05	Meadowlands/Merivale	e
7:14	Baseline Station 2B	
189	Merivale Depot	5
7:20	Baseline Station 1B	
7:31	Meadowlands/Merivale	e
7:38	Merivale/Viewmount	
7:48	Merivale Depot	
7:48	Merivale Depot	Relief
189	Baseline Station	6
7:52	Merivale Depot	

8:02 8:11 8:21	Merivale HS Meadowlands/Merivale Baseline Station 2B (L) WOODROFFE, QUEENSWAY WEST, EXIT PINECREST NORTH, (L) CARLING, (L) BAYSHORE.	
669	Bell HS - REAR SERVICE	-
	STOP This is a school trip	
8:36	Bayshore / Carling	
8:51	Bell HS - REAR SERVICE STOP	
86	Hunt Club / Antares	8
9:24	Tunney's Station E	
9:34	Carling / Holland	
9:40	Baseline / Fisher	
9:53	Hunt Club / Antares	
	CONTINUE ANTARES, (L) AURIGA, (L) DEAKIN, (L) PRINCE OF WALES, (L)COLONNADE, (R) INTO MERIVALE DEPOT.	
10:05	Merivale Garage	

	3 Weekday e: April 28, 2025 86, 197, 275	(TG 0) Type: 60
5:34	Merivale Garage	Trip N°
	(Sign-on)	
5:44	Merivale Garage (R) COLONNADE, (L) MERIVA CLUB, (L) WOODROFFE, (R) E ROADWAY TO FALLOWFIELD CONTINUE TRANSITWAY SO JOCKVALE, (R) LONGFIELDS (R) RIVER MIST, (L) RIVER RU	BUSES ONLY D STATION, UTH, (L) ,(R) CAMBRIAN,
275	Tunney's Station	1
6:04	Perseus	
6:10	Kilbirnie / Cambrian	
6:13	Golflinks / Longfields	
6:20	Barrhaven Ctr 2A	
6:22	Market Place 2A	
6:23	Strandherd P&R	
6:28	Fallowfield Station 2/	A
6:39	Baseline Station	
7:00	Tunney's Station C	
86	Hunt Club / Antare	s 2
7:08	Tunney's Station E	
7:16	Carling / Holland	
7:21	Baseline / Fisher	
7:35	Hunt Club / Antares	
86	Tunney's Station	3
7:38	Hunt Club / Antares	
7:49	Hwy 16/Stphn	
8:01	Baseline / Fisher	
8:07	Carling / Holland	
8:16	Holland / Scott	
8:17	Tunney's Station E	
86	Hunt Club / Antare	s 4
8:24	Tunney's Station E	
8:34	Carling / Holland	
8:40	Baseline / Fisher	

Hunt Club / Antares

197	Greenboro Station	5
9:10	Greenboro Station B	
9:11	South Keys Station E	
9:21	EY Centre A	
9:24	Croil / Paul Benoit	
9:36	South Keys A	
9:38	Greenboro Station C	
	TRANSITWAY SOUTH, FOLLOW RAMP TO HUNT CLUB WEST, (R) HUNT CLUB, (R) PRINCE OF WALES, (L) COLONNADE TO MERIVALE DEPOT.	
10:01	Merivale Garage	

90040	4 Weekday	(TG 0)
Effective	e: April 28, 2025	Type: 60
Routes:	14, 689, 698	
5:50	Merivale Garage	Trip N°
	(Sign-on)	
6:00	Merivale Garage	
	(L) COLONNADE, (L) PRINC FISHER, HOLLAND, (L) SCO	
	TUNNEYS STATION.	111, (13) 11110
14	St Laurent Station	n 1
6:21	Tunney's Station E	
6:24	Parkdale/Wllngtn	
6:36	Gladstone / Bank	
6:46	Rideau C. E B	
6:53	N River/McArthur	
7:04	St Laurent Station C	
	CONTINUE ROADWAY, FOL LOWER LEVEL, (L) RAMP TO	
	ST. LAURENT, RUSSELL, CO	
	HAWTHORNE, (R) HUNT CL SCHEDULE.	UB, (R) BLOHM TO
698	St-Pat. HS	2
000	This is a school trip	
7:24	Blohm / Forestglade)
7:30	Lorry Greenbrg/Cor	
7:36	Hunt Club / Lorry G	reenberg
7:47	Greenboro Station A	A
7:58	St-Pat. HS	
	ALTA VISTA, (R) HERON, (L) REID, (L) ST-LAURENT, (L) C	
	WALKLEY.	CONROT, (L)
689	Omer-Deslauriers	3
	This is a school trip	
8:05	Walkley / Ryder	
8:14	Heron / Baycrest	
8:21	Billings Bridge Stati	on 3B
8:30	Pr. of Wales/Meadw	/Inds
8:44	Omer-Deslauriers	
	FROM LOOP ROADWAY, (R MEADOWLANDS, (L) MERIV	
	COLONNADE TO MERIVALE	
8:56	Merivale Garage	



		. I
90040	-	· 1
	ve: April 28, 2025 Type: NI6	0
	: 63, 86, 110	
6:03	•	Trip N°
0.40	(Sign-on)	
6:13	Merivale Garage (L) COLONNADE, (R) PRINCE OF WALES, (R)	`
	HUNT CLUB, (R) ANTARES.	,
86	Tunney's Station	1
6:20	Hunt Club / Antares	
6:29	Hwy 16/Stphn	
6:39	Baseline / Fisher	
6:44	Carling / Holland	
6:53	Holland / Scott	
6:54	Tunney's Station E	
63	Innovation P&R	2
7:00	Tunney's Station B	
7:08	Lincoln Fields Station 1A	
7:17	Bayshore Station B	
7:26	Teron Station	
7:39	Legget/Terry Fox	
7:45	Innovation P&R A	
7:51	Maxwell Bridge/ March Road	
8:05	Innovation P&R B	
110	Limebank Station	3
8:12	Innovation P&R A	
8:24	Klondike / March	
8:35	Innovation P&R B	
8:42	Legget/Solandt	
8:56	Eagleson P&R 3A	
9:00	Hazeldean Mall	
9:10	Grassy Plains / Stonehaven	
9:21	CITIGATE CROSSKEYS	
9:31	Barrhaven Ctr 2A	
9:38	Nepean Woods 1A	
9:48	Limebank Station C	
	CONTINUE ROADWAY, (L)	
	PRINCE OF WALES, (L) COLONNADE TO	
	LIMEBANK,RIVERSIDE, (L) HUNT CLUB,(R) PRINCE OF WALES, (L) COLONNADE TO MERIVALE DEPOT	

MERIVALE DEPOT.

10:08 Merivale Garage

		,
90040	6 Weekday	(TG 0)
Effective	e: April 28, 2025 T	ype: 60
Routes:	73, 275	
6:29	Merivale Garage	Trip N°
	(Sign-on)	
6:39	Merivale Garage	
	(R) COLONNADE, (L) MERIVALE, (F CLUB, (L) WOODROFFE, (R) BUSE	
	ROADWAY TO FALLOWFIELD STA CONTINUE TRANSITWAY SOUTH,	,
	JOCKVALE, (R) LONGFIELDS,(R) C	AMBRIAN,
	(R) RIVER MIST, (L) RIVER RUN TO	PERSEUS.
275	Tunney's Station	1
6:59	Perseus	
7:05	Kilbirnie / Cambrian	
7:08	Golflinks / Longfields	
7:15	Barrhaven Ctr 2A	
7:17	Market Place 2A	
7:18	Strandherd P&R	
7:24	Fallowfield Station 2A	
7:35 7:57	Baseline Station	
7.57	Tunney's Station C	
73	Limebank Station	2
8:03	Tunney's Station F	
8:09	Westboro A	
8:17	Lincoln Fields Station 1B	3
8:20	Queensway Stn 1A	
8:27	Baseline Station 1D	
8:37 8:46	Fallowfield Station 1A	
8:51	Leikin	
9:00	Riverview Park & Ride 1	Δ
9:02	Limebank Station C	,
73	Fallowfield Station	3
9:05	Limebank Station G	
9:14	Leikin	
9:23	Fallowfield Station 2A CONTINUE TRANSITWAY NORTH.	(1.)
	WOODROFFE, (R) HUNT CLUB, (L)	MERIVALE,
9:44	(R) COLONNADE TO MERIVALE DE	EPOT.
9.44	Merivale Garage	

90040	7 Weekday (To	G 0)
	e: April 28, 2025 Type: 60	•
	111, 677, 696	
6:45	Merivale Garage	Trip N°
	(Sign-on)	·
6:55	Merivale Garage (R) COLONNADE, (L) MERIVALE, (R) HUNT CLUB, (L) GREENBANK, TO LARKIN.	
677	St Joseph HS This is a school trip	1
7:14	Larkin/Greenbank	
7:21	Cedarview / Jockvale	
7:29	Greenbank / Malvern	
7:34	Barrhaven Ctr 1A	
7:45	St Joseph HS	
696	Mother Th. HS This is a school trip	2
7:59	Larkin/Greenbank	
8:01	Cedarview / Jockvale	
8:08	Cobblehill / Maravista	
8:16	Kennevale	
8:24	Mother Th. HS	
111	Baseline Station	3
9:03	Billings Bridge Station 3B	
9:13	Pr. of Wales/Meadwinds	
9:21	Meadowlands/Merivale	
9:30	Baseline Station 2A	
111	Billings Bridge Station	4
9:35	Baseline Station 1B	
9:43	Meadowlands/Merivale	
9:51	Prince of Wales/Meadowlands	
10:00	Billings Bridge Station 4C	
	CONTINUE ROADWAY, (L) DATA CENTRE ROAD, (R) HERON, (L) PRINCE OF WALES, COLONNADE.	(R)
10:22		



90040 Effective Routes:	e: April 28, 2025	(TG 0) Type: NI
7:00	Merivale Garage	Trip N°
7:10	(Sign-on) Merivale Garage (L) COLONNADE, (R) PRINCE (HUNT CLUB, (R) RIVERSIDE, LEARL ARMSTRONG, (L) ROAD LIMEBANK STAT.	IMEBANK, (R)
693	St. Francis Xavier h	IS 1
7:25	Limebank Station B	
7:35	St. Francis Xavier HS (R) LIMEBANK, (R) LEITRIM, (R ROADWAY TO LEITRIM PARK	
93	Bank / Rotary	2
7:52	Leitrim P&R B	
7:55	Albion/Leitrim	
8:02	Kelly Farm / Bradwell	
8:12	Bank / Rotary	
93	Leitrim P&R	3
8:12	Bank / Rotary	
8:18	Kelly Farm / Bradwell	
8:24	Leitrim P&R A	
93	Bank / Rotary	4
8:25	Leitrim P&R B	
8:28	Albion/Leitrim	
8:35	Kelly Farm / Bradwell	
8:45	Bank / Rotary	
93	Leitrim P&R	5
8:45	Bank / Rotary	
8:51	Kelly Farm / Bradwell	
8:57	Leitrim P&R A	
93	Bank / Rotary	6
9:24	Leitrim P&R B	
9:27	Albion/Leitrim	
9:34	Kelly Farm / Bradwell	

9:44	Bank / Rotary	
93 9:44 9:50 9:56	Leitrim P&R Bank / Rotary Kelly Farm / Bradwell Leitrim P&R A CONTINUE ROADWAY, (L) GILLIGAN, (L) LEITRIM, (R) LIMEBANK, (L) HUNT CLUB, (R) PRINCE OF WALES, (L) PRESTON, (R)	7
10:18	GLADSTONE, (L) KENT TO QUEEN. LAY UP AREA AT FARSIDE ALBERT. Merivale Garage	

90040	9 Weekday	(TG 0)
Effective	e: April 28, 2025	Type: 60
Routes:	693, 699	
7:12	Merivale Garage	Trip N
	(Sign-on)	
7:22	Merivale Garage (L) COLONNADE, (R) PRIN HUNT CLUB, (R) RIVERSIE EARL ARMSTRONG, (L) R LIMEBANK STAT.	DE, LIMEBANK, (R)
693	St. Francis Xavie	er HS
7:37	Limebank Station I	В
7:47	St. Francis Xavier	HS
	FROM BUS LOOP (R) SPR (R) LEITRIM, (R) BANK TO	
699	Pierre-de-Blois I	HS SB
8:09	Bank / Rotary	
9:00	Pierre-de-Blois HS CONTINUE SB CHAPMAN CHAPMANMILLS TO LOOF CHAPMAN MILLS, (R) STR GREENBANK, (R) HUNT C (R) COLONNADE TO MER	MILLS, (L) PAROUND, (R) ANDHERD, (L) LUB, (L) MERIVALE,
9:27	Merivale Garage	



90041	0 Weekday	(TG 0)
Effective	e: April 28, 2025	Type: NI60
Routes:	53, 75	
7:35	Merivale Garage	Trip N°
	(Sign-on)	
7:45	Merivale Garage	
	(R) COLONNADE, (R) MERIVA MEADOWLANDS, (R) WOODF	
	BASELINE STATION TO SCH	
53	Tunney's Station	1
8:00	Baseline Station 1B	
8:09	Merivale/Woodfield	
8:17	Baseline / Clyde	
8:29	Carling / Holland	
8:37	Tunney's Station E	
75	Minto Rec Centre	2
75 8:55	•	2
	Minto Rec Centre	2
8:55	Minto Rec Centre Tunney's Station F	
8:55 9:02	Minto Rec Centre Tunney's Station F Westboro A	
8:55 9:02 9:08	Minto Rec Centre Tunney's Station F Westboro A Lincoln Fields Station Baseline Station 1D Fallowfield Station 1A	n 1B
8:55 9:02 9:08 9:18	Minto Rec Centre Tunney's Station F Westboro A Lincoln Fields Station Baseline Station 1D	n 1B
8:55 9:02 9:08 9:18 9:28	Minto Rec Centre Tunney's Station F Westboro A Lincoln Fields Station Baseline Station 1D Fallowfield Station 1A	n 1B
8:55 9:02 9:08 9:18 9:28 9:36	Minto Rec Centre Tunney's Station F Westboro A Lincoln Fields Station Baseline Station 1D Fallowfield Station 1A Barrhaven Ctr 1A Kilmarnck Minto Rec Centre	n 1B
8:55 9:02 9:08 9:18 9:28 9:36 9:42	Minto Rec Centre Tunney's Station F Westboro A Lincoln Fields Station Baseline Station 1D Fallowfield Station 1A Barrhaven Ctr 1A Kilmarnck Minto Rec Centre CAMBRIAN EASTBOUND, (L) JOCKVALE, (R) ROADWAY TO	n 1B A LONGFIELDS, (L) D TO BARRHAVEN
8:55 9:02 9:08 9:18 9:28 9:36 9:42	Minto Rec Centre Tunney's Station F Westboro A Lincoln Fields Station Baseline Station 1D Fallowfield Station 1A Barrhaven Ctr 1A Kilmarnck Minto Rec Centre CAMBRIAN EASTBOUND, (L) JOCKVALE, (R) ROADWAY TO CENTRE, (L) TRANSITWAY, (I	LONGFIELDS, (L) TO BARRHAVEN L) WOODROFFE,
8:55 9:02 9:08 9:18 9:28 9:36 9:42	Minto Rec Centre Tunney's Station F Westboro A Lincoln Fields Station Baseline Station 1D Fallowfield Station 1A Barrhaven Ctr 1A Kilmarnck Minto Rec Centre CAMBRIAN EASTBOUND, (L) JOCKVALE, (R) ROADWAY TO	LONGFIELDS, (L) TO BARRHAVEN L) WOODROFFE,



90060	0 Weekday	(TG 0)
Effective	: April 28, 2025	Type: NI
Routes: 7	7, 11, 616	
4:43	Pinecrest Garage	Trip N°
	(Sign-on)	
4:53	Pinecrest Garage	
	QUEENSVIEW, (L) PINECREST, C EAST, FOLLOW BUSES ONLY RO	
	TRANSITWAY, (R) INTO LINCOLN	
11	Laurier Station	1
5:00	Lincoln Fields Station 3	В
5:01	Lincoln Heights S/C	
5:09	Richmond/Golden	
5:17	Tunney's Station E	
5:23	Bayview Stn	
5:34	Parliament Station A	
5:40	Laurier Station	
	(R) LAURIER, (R) ELGIN, (R) RIDEAU CENTRE. NO LAY UP ON	
7	St Laurent Station	2
5:52	Rideau C. E B	_
5:55	Rideau / King Edward	
5:58	St-Patrick Brdg	
6:09	Montreal/St.L	
6:18	St Laurent Station C	
0.10	CONTINUE ROADWAY TO LOWE	R LEVEL, (L)
	RAMP TO ST LAURENT, (L) ST LA TREMBLAY, (R) VANIER PKWY, (
	QUEENSWAY WEST, FOLLOW BI	
	CATHERINE, (L) BRONSON, (R) L CAMPUS AVE, (L) CAMPUS TO T	
7	St Laurent Station	3
6:38	Carleton University A	· ·
6:43	Bank / Grove	
6:45	Lansdowne	
6:50	Gladstone / Bank	
6:57	Parliament Station A	
7:00	Rideau C. E B	
7:03	Rideau / King Edward	
7:07	St-Patrick Brdg	
7:20	Montreal/St.L	

CONTINUE ROADWAY TO LOWER LEVEL, (L) RAMP TO ST LAURENT, (L) ST LAURENT, (R) TREMBLAY, (R) VANIER PKWY, (R) RAMP TO QUEENSWAY WEST, EXIT METCALFE, CATHERINE, (R) KENT (R) QUEEN TO PARLIAMENT STATION. SEE BELOW FOR LAYUP LOCATION	
Gloucster HS	4
This is a school trip	
Parliament Station A	
Rideau C. E B	
Rideau / King Edward	
Montreal / Marier	
Montreal/St.L	
Brittany	
Montreal/Borthwick	
Montreal/Blair	
Gloucster HS	
OGILVIE, (R) MONTREAL ROAD, QUEENSWAY WEST, EXIT PINECREST, (R) QUEENSVIEW.	
Pinecrest Garage	
	CONTINUE ROADWAY TO LOWER LEVEL, (L) RAMP TO ST LAURENT, (L) ST LAURENT, (R) TREMBLAY, (R) VANIER PKWY, (R) RAMP TO QUEENSWAY WEST, EXIT METCALFE, CATHERINE, (R) KENT (R) QUEEN TO PARLIAMENT STATION. SEE BELOW FOR LAYUP LOCATION Gloucster HS This is a school trip Parliament Station A Rideau C. E B Rideau / King Edward Montreal / Marier Montreal/St.L Brittany Montreal/Borthwick Montreal/Blair Gloucster HS OGILVIE, (R) MONTREAL ROAD, QUEENSWAY WEST, EXIT PINECREST, (R) QUEENSVIEW.

	1 Weekday e: April 28, 2025 88, 161, 682, 690	(TG 0) Type: NI
4:56	Pinecrest Garage	Trip N°
5:06	(Sign-on) Pinecrest Garage QUEENSVIEW, (L) PINECRES QUEENSWAY, EXIT EAGLES(ABBEYHILL, (R) SURREY, (R) TO SCHEDULE.	T, WEST DN SOUTH, (R)
161	Terry Fox Station	1
5:22	Hazeldean Mall	
5:30	Eagleson P&R 4A	
5:32	Teron Station	
5:35	Varley/Beaverbrook	
5:47	Huntsville / Kanata	
5:57	Terry Fox Station 3B	
161	M Hazeldn M	2
6:15	Terry Fox Station 4A	
6:25	Huntsville / Kanata	
6:34	S Leac Sch	
6:37	Teron Station 2A	
6:38	Eagleson Park & Rid	e 3A
6:47	M Hazeldn M	
88	St. Paul H.S. This is a school trip	3
7:14	Bayshore	
7:15	Bayshore Station A	
7:24	Baseline / Morrison	
7:29	St. Paul H.S.	
690	Mother Th. HS This is a school trip	4
7:52	Pierre-de-Blois HS	
7:57	Tartan/Strndhd	
8:12	Stoneway	
8:27	Mother Th. HS	
682	Cedarview MS	5

This is a school trip

8:46	Fallowfield Station 1A
8:52	Greenbank / Malvern
8:59	Kennevale
9:05	Cedarview MS
	(L) CEDARVIEW, (L) RAMP TO 416 NORTH,
	CONTINUE 417 EAST, EXIT PINECREST, (R
	QUEENSVIEW TO PINECREST DEPOT.
9:25	Pinecrest Garage

90060	2 Weekday	(TG 0)
Effective	e: April 28, 2025	Type: NI
Routes:	165, 168, 660	
5:02	Pinecrest Garage	Trip N°
	(Sign-on)	
5:12	Pinecrest Garage	
	QUEENSVIEW, (L) PINECRES WEST QUEENSWAY, EXIT M	
	MOODIE, CONTINUE OLD RI	CHMOND, (R)
	HOPE SIDE, (R) ACCPETANO	E
168	Terry Fox Station	1
5:26	Acceptance / Hopes	ide
5:32	Templeford/Cope	
5:35	Grassy Plains / Ston	ehaven
5:38	Stonehaven/Pinehill	
5:42	Stonehven/Bridlewo	od
5:45	Hazeldean Mall	
5:49	Eagleson Station 4A	
5:57	Terry Fox Station 3B	3
168	Acceptance / Hope	eside 2
5:59	Terry Fox Station 4A	1
6:09	Eagleson Station 3A	
6:13	Hazeldean Mall	
6:16	Stonehven/Bridlewo	od
6:20	Stonehaven/Pinehill	
6:22	Grassy Plains / Ston	ehaven
6:25	Templeford/Cope	
6:30	Acceptance / Hopes	ide
168	Terry Fox Station	3
6:35	Acceptance / Hopes	ide
6:43	Templeford/Cope	
6:47	Grassy Plains / Ston	ehaven
6:50	Stonehaven/Pinehill	
6:55	Stonehven/Bridlewo	od
6:59	Hazeldean Mall	
7:03	Eagleson Station 4A	
7:14	Terry Fox Station 3E	3
165	Innovation P&R	4

7:30	Terry Fox Station 4B	
7:39	Kanata / Terry Fox	
7:46	Innovation P&R B	
660	Bell HS - West Entrance This is a school trip	5
7:49	Innovation P&R A	
7:55	Klondike / March	
8:05	March/Terry Fox	
8:16	Eagleson Park & Ride 2B	
8:24	Bayshore Station C	
8:43	Bell HS - West Entrance	
	(R) CASSIDY, (L) BRUIN, (L) CEDARVIEW, (R) BASELINE, (L) GREENBANK, PINECREST, (R) QUEENSVIEW TO PINECREST DEPOT.	
9:02	Pinecrest Garage	

90060	3 Weekday (TG 0)	
Effective	e: April 28, 2025 Type: NI	
Routes:	40, 51, 680, 683	
5:17	Pinecrest Garage Trip	N°
	(Sign-on)	
5:27	Pinecrest Garage	
	QUEENSVIEW, (R) PINECREST, GREENVIEW TO BRITANNIA PARK.	
51	Tunney's Station	1
5:35	Parc Britannia Park	
5:40	Cassells / Bradford	
5:46	Richmond/Poulin	
5:50	Lincoln Fields Station 3B	
5:58	Carlingwood S/C	
6:04	Dovercourt / Broadview	
6:12	Holland / Wellington	
6:14	Tunney's Station D	
	ROADWAY TO SCOTT, (L) SCOTT, (R) HOLLAND, (L) WELLINGTON, (R) PARKDALE, (L)	
	RAMP TO QUEENSWAY EAST, EXIT	
	RIVERSIDE, (R) RIVERSIDE, (R) TERMINAL, (L) TRANSITWAY, (L) TRANSITWAY SOUTH TO	
	HUNT CLUB EAST, (R) HUNT CLUB, (R) CONROY, (R) QUEENSDALE.	
40	South Keys	2
	This is a school trip	
6:44	Queensdale/Conroy	
6:50	Bridlepath / Albion	
6:57	South Keys A	
680	Merivale/H.S.	3
	This is a school trip	
7:29	Spratt/Owls Cabin	
7:43	Leikin	
7:50	Merivale/Slack	
8:00	Merivale/H.S.	
	VIEWMOUNT, (L) GRANT CARMAN, (L) BASIL	
	MACDONALD, (L) MERIVALE, (R) HUNT CLUB, (L) WOODROFFE, TRANSITWAY,(L)	
	JOCKVALE, (R) LONGFIELDS,(R) CAMBRIAN, (R) RIVER MIST, (L) RIVER RUN TO PERSEUS.	
683	Cedarview MS	4
-	-	

This is a school trip

3:29	Perseus
3:35	Minto Rec Centre
3:44	Kilmarnck
3:53	Barrhaven Ctr 2A
9:10	Cedarview MS
	(L) CEDARVIEW, (L) RAMP TO 416 NORTH,
	CONTINUE 417 EAST, EXIT PINECREST, (F
	QUEENSVIEW TO PINECREST DEPOT.

Pinecrest Garage

9:30

900604 Weekday (TG 0)	
Effective: April 28, 2025 Type: NI	
Routes: 53, 266, 683	
5:40 Pinecrest Garage Trip N	۷°
(Sign-on)	
5:50 Pinecrest Garage	
266 Tunney's Station	1
6:13 Springbok/Hazeldean	
6:31 Palladium / Huntmar	
7:10 Tunney's Station C	
53 Baseline Station	2
7:16 Tunney's Station E	
7:20 Carling / Holland	
7:26 Kirkwood / Laperriere	
7:36 Baseline / Clyde	
7:46 Merivale/Woodfield	
7:51 Knoxdale	
7:55 Baseline Station 2A	
(R) WOODROFFE , (R) TRANSITWAY, (L) JOCKVALE, (R) LONGFIELDS,(R) CAMBRIAN,	
(R) RIVER MIST, (L) RIVER RUN TO PERSEUS.	
683 Cedarview MS	3
This is a school trip	
8:24 Perseus	
8:30 Minto Rec Centre	
8:39 Kilmarnck	
8:48 Barrhaven Ctr 2A	
9:05 Cedarview MS	
(L) CEDARVIEW, (L) RAMP TO 416 NORTH, CONTINUE 417 EAST, EXIT PINECREST, (R)	
QUEENSVIEW TO PINECREST DEPOT.	
9:25 Pinecrest Garage	



			ı
90060	5 Weekday	(TG 0)	
Effective	e: April 28, 2025	Type: NI	
Routes:	56, 66, 261		
6:31	Pinecrest Garage	Trip N	1°
	(Sign-on)		
6:41	Pinecrest Garage		
261	Tunney's Station		1
7:03	Kittiwake / Sundew		
7:15	Palladium / Huntmar		
7:58	Tunney's Station C		
	Union		2
8:01	Tunney's Station E		
8:14	Parkdale / Carling		
8:18	Preston / Carling		
8:27	Isabella / Metcalfe		
8:34	Lees Station B		
8:45	Union		
	CONTINUE KING EDWARD, (R DALHOUSIE, (R) BESSERER, (FOLLOW RAMP TO QUEENSW PARKDALE, (R) PARKDALE, (L INTO TUNNEYS STATION	L) NICHOLAS, /AY WEST, EXIT	
66	Innovation P&R		3
9:07	Tunney's Station B		
9:19	Lincoln Fields Station	1A	
9:29	Bayshore Station B		
9:43	DRE / Shirley"s Bay		
9:52	Innovation P&R A		
	ROADWAY TO TERRY FOX, (R MARCH ROAD, FOLLOW RAMI EAST, EXIT PINECREST, (L) PI QUEENSVIEW TO DEPOT.	P TO HWY 417	
10:17	Pinecrest Garage		

	1	

90060	06 Weekday	(TG 0)	
	e: April 28, 2025	Type: NI	
	80, 683		
6:38	Pinecrest Garage	Trip N	٧°
	(Sign-on)		
6:48	Pinecrest Garage QUEENSVIEW, (L) PINECRE: EAST, FOLLOW BUSES ONL TRANSITWAY, PARKWAY, (F TUNNEY'S PASTURE CAMPL GOLDENROD, (L) COLUMBIN (R) SCOTT, (R) GOLDENROD TUNNEY'S PASTURE STATIC	Y ROADWAY TO R) ACCESS TO JS, (R) NE, (R) PARKDALE, D ACCESS TO	
80	Barrhaven Ctr		1
7:14	Tunney's Station D		
7:23	Carling / Holland		
7:41	Meadowlands/Meriv	ale	
7:49	Merivale/Slack		
7:55	Leikin		
8:07	Nepean Woods 1A		
8:16	Market Place 1A		
8:20	Barrhaven Ctr 1A CONTINUE ROADWAY TO JO JOCKVALE, (R) LONGFIELDS (R) RIVER MIST, (L) RIVER R	S, (R) CAMBRIAN,	
683	Cedarview MS This is a school trip		2
8:34	Perseus		
8:40	Minto Rec Centre		
8:49	Kilmarnck		
8:58	Barrhaven Ctr 2A		
9:15	Cedarview MS		
	(L) CEDARVIEW, (L) RAMP T CONTINUE 417 EAST, EXIT F QUEENSVIEW TO PINECRES	PINECREST, (R)	
9:35	Pinecrest Garage		



90060	7 Weekday	(TG 0)
Effective	e: April 28, 2025	Type: NI
Routes:	53, 683	
6:53	Pinecrest Garage	Trip N°
	(Sign-on)	
7:03	Pinecrest Garage QUEENSVIEW, (L) PINECREST EAST, EXIT WOODROFFE, (R) (R) INTO BASELINE STATION.	
53	Tunney's Station	1
7:15	Baseline Station 1B	
7:24	Merivale/Woodfield	
7:32	Baseline / Clyde	
7:44	Carling / Holland	
7:52	Tunney's Station E (L) SCOTT, (R) HOLLAND, (R) C RAMP TO 417 WEST, EXIT WO SOUTH, (R) TRANSITWAY, (L), LONGFIELDS,(R) CAMBRIAN, ((L) RIVER RUN TO PERSEUS.	ODROFFE JOCKVALE, (R)
683	Cedarview MS This is a school trip	2
8:29	Perseus	
8:35	Minto Rec Centre	
8:44	Kilmarnck	
8:53	Barrhaven Ctr 2A	
9:10	Cedarview MS (L) CEDARVIEW, (L) RAMP TO CONTINUE 417 EAST, EXIT PIN QUEENSVIEW TO PINECREST	IECREST, (R)
9:30	Pinecrest Garage	



	8 Weekday e: April 28, 2025 11, 58, 116, 644	(TG 0) Type: NI
7:15	Pinecrest Garage	Trip N°
7:25	(Sign-on) Pinecrest Garage QUEENSVIEW, (L) PINECRES EAST, EXIT WOODROFFE, (R) (R) INTO BASELINE STATION.) WOODROFFE,
116	Greenboro Station	1
7:37	Baseline Station 1C	
7:43	Knoxdale	
7:52	Hunt Club / Lowes	
8:00	Hunt Club / Canadair	
8:09	Greenboro Station C	
644	Canterbury HS This is a school trip	2
8:20	Greenboro Station B	
8:30	Hunt Club / Lorry Gre	enberg
8:36	Lorry Greenbrg/Conr	oy
8:44	Johnston / Conroy	
8:53	Canterbury HS	
11	Bayshore Station	3
9:19	Laurier Station	
9:27	Parliament Station B	
9:39	Bayview Stn	
9:48	Tunney's Station D	
10:00	Richmond/Golden	
10:11	Lincoln Mall	
10:15	Lincoln Fields Station	1 4B
10:19	Lincoln Heights S/C	
10:28	Richmond/Holly Acre	S
10:33	Bayshore Station B	
58	Murmansk Run	4
10:47	Bayshore Station C	
11:07	Murmansk Run	
58	Bayshore Station	5
11:08	Murmansk Run	

11:20 Bayshore Station A

CONTINUE ROADWAY TO WEST END OF BAYSHORE STATION, (L) HOLLY ACRES, (L) RICHMOND,(R) RAMP TO 417 EAST,EXIT PINECREST,(L) PINECREST, (R) QUEENSVIEW TO PINECREST DEPOT.

11:36 Pinecrest Garage

		: April 28, 2025	(TG 0) Type: NI
_	Routes: 5		T: N
	7:19	Pinecrest Garage	Trip N
	7.00	(Sign-on)	
	7:29	Pinecrest Garage QUEENSVIEW, (L) PINECREST,	EOLLOW DAMP
		TO 417 WEST, FOLLOW 416 SC	
		FALLOWFIELD, (R) FALLOWFIE RICHMOND RD., PERTH (R.R.10	,
	202		, (2) 1110527 (11.
	263	Tunney's Station	
	7:52	McBean / Perth	
	8:00	Fallowfield / Kimini	
	8:06	Main/Abbott	
	8:20	Palladium / Huntmar	
	8:56	Tunney's Station C	
	53	Baseline Station	2
	9:01	Tunney's Station E	
	9:05	Carling / Holland	
	9:11	Kirkwood / Laperriere	
	9:21	Baseline / Clyde	
	9:31	Merivale/Woodfield	
	9:36	Knoxdale	
	9:40	Baseline Station 2A	
		(L) WOODROFFE, QUEENSWAY	
	0.56	PINECREST, (R) QUEENSVIEW	
	9:56	Pinecrest Garage	



90061	0 Weekday	(TG 0)				
Effective	e: April 28, 2025	Type: NI				
Routes:	Routes: 58, 683					
7:20	Pinecrest Garage	Trip N				
	(Sign-on)					
7:30	Pinecrest Garage					
	QUEENSVIEW, (L) PINECRES WEST, EXIT MOODIE NORTH,					
	CORKSTOWN ROADWAY, (R)	` '				
	TO LOOP.					
58	Bayshore Station					
7:38	Abbot Point of Care					
7:44	Murmansk Run					
7:59	Bayshore Station A					
	CONTINUE ROADWAY TO WE BAYSHORE STATION, (L) HOL					
	RICHMOND, FOLLOW RAMP T					
	EXIT FALLOWFIELD,(L) FALLOWFIELD,STRANDHERD	(R)				
	BORRISOKANE,(L) CAMBRIAN	I,(L) RIVER				
	MIST,RIVER RUN TO PERSEU	S.				
683	Cedarview MS					
	This is a school trip					
8:24	Perseus					
8:30	Minto Rec Centre					
8:39	Kilmarnck					
8:48	Barrhaven Ctr 2A					
9:05	Cedarview MS					
	(L) CEDARVIEW, (L) RAMP TO CONTINUE 417 EAST, EXIT PI					
	QUEENSVIEW TO PINECRES					
9:25	Pinecrest Garage					

	1	

900700 Weekday (TG 0) Effective: April 28, 2025 Type: 60 Routes: 12, 90, 98, 649 3:37 Industrial Garage Trip N° (Sign-on) Industrial Garage 3:47 (L) INDUSTRIAL, INNES, (L) BLAIR, (L) ROADWAY TO GLOUCESTER CENTRE, (L) BUSES ONLY ROADWAY, (R) ROADWAY TO LOCAL PLATFORM. 12 **Parliament Station** 4:02 Blair Station I Ogilvie/Mtrl 4:09 4:12 Montreal/Blair 4:16 Montreal/St.L 4:22 Rideau / Charlotte 4:25 Rideau C. W A 4:28 Parliament Station B CONTINUE QUEEN, (R) KENT, (R) WELLINGTON, CONTINUE RIDEAU TO SCHEDULE. 2 98 Airport / Aéroport Rideau C. E B 4:40 Lees Station A 4:49 4:54 Hurdman Station A 4:58 Billings Bridge Stn 1A 5:03 Greenboro Station B South Keys Station D 5:04 5:10 Airport / Aéroport A 98 **Hurdman Station** 3 5:25 Airport / Aéroport A 5:31 South Keys Station A Greenboro Station A 5:32 5:37 Billings Bridge Stn 2A 5:41 Hurdman Station A 98 **South Keys Station** Hurdman Station C 5:46 Billings Bridge Stn 1A 5:51 5:55 Greenboro Station B

5:56	South Keys Station D	
5:59	Greenboro Station TRANSITWAY SOUTH TO LOOP JUST SOUTH OF HUNT CLUB, RETURN ON TRANSITWAY NORTH TO GREENBORO STATION, BEAR (L) AT 1ST ROADWAY TO LAY UP AREA.	
90	Hurdman Station	5
6:36	Greenboro Station B	
6:38	South Keys Station E	
6:43	Uplands/Hunt Club	
7:02	Billings Bridge Station 2A	
7:08	Hurdman Station B	
90	Greenboro Station	6
7:12	Hurdman Station D	
7:19	Billings Bridge Station 1A	
7:34	Uplands/Riverside	
7:43	Uplands/Hunt Club	
7:50	South Keys Station A	
7:54	Greenboro Station C	
649	Hillcrest HS This is a school trip	7
8:01	Greenboro Station B	
8:12	Hunt Club / Lorry Greenberg	
8:27	Johnston / Conroy	
8:34	Canterbury HS	
8:40	Hillcrest HS	
0.10	DAUPHIN, (L) HAIG, (R) SMYTH, (L)	
0.56	ST.LAURENT, (L) INDUSTRIAL TO DEPOT.	
8:56	Industrial Garage	

		ĺ
90070	• • • • •	G 0)
Effectiv	ve: April 28, 2025 Type: 6	0
Routes:	61, 153, 265	
4:58	Industrial Garage	Trip N°
	(Sign-on)	
5:08	Industrial Garage	
	(L) INDUSTRIAL, (L) ST.LAURENT, FOLLON RAMP TO QUEENSWAY WEST, EXIT	W
	CASTLEFRANK, (R) KANATA, (L) LORD BY	/NG
	TO TERRY FOX STATION.	
265	Tunney's Station	1
5:37	Terry Fox Station 4B	
5:49	Varley/Beaverbrook	
6:01	Teron/Penfield	
6:04	Eagleson P&R 2A	
6:37	Tunney's Station C	
61	CARDELREC - Goulbourn	2
6:53	Tunney's Station B	
-		
6:53	Tunney's Station B	
6:53 7:02	Tunney's Station B Lincoln Fields Station 1A	
6:53 7:02 7:06	Tunney's Station B Lincoln Fields Station 1A Pinecrest A	
6:53 7:02 7:06 7:12	Tunney's Station B Lincoln Fields Station 1A Pinecrest A Bayshore Station B	
6:53 7:02 7:06 7:12 7:28	Tunney's Station B Lincoln Fields Station 1A Pinecrest A Bayshore Station B Terry Fox Station 3C	
6:53 7:02 7:06 7:12 7:28 7:52 7:59	Tunney's Station B Lincoln Fields Station 1A Pinecrest A Bayshore Station B Terry Fox Station 3C Main/Abbott CARDELREC - Goulbourn	3
6:53 7:02 7:06 7:12 7:28 7:52	Tunney's Station B Lincoln Fields Station 1A Pinecrest A Bayshore Station B Terry Fox Station 3C Main/Abbott CARDELREC - Goulbourn Lincoln Fields Station	
6:53 7:02 7:06 7:12 7:28 7:52 7:59 153 8:47	Tunney's Station B Lincoln Fields Station 1A Pinecrest A Bayshore Station B Terry Fox Station 3C Main/Abbott CARDELREC - Goulbourn Lincoln Fields Station Carlingwood	
6:53 7:02 7:06 7:12 7:28 7:52 7:59	Tunney's Station B Lincoln Fields Station 1A Pinecrest A Bayshore Station B Terry Fox Station 3C Main/Abbott CARDELREC - Goulbourn Lincoln Fields Station Carlingwood Lincoln Mall	
6:53 7:02 7:06 7:12 7:28 7:52 7:59 153 8:47 8:59	Tunney's Station B Lincoln Fields Station 1A Pinecrest A Bayshore Station B Terry Fox Station 3C Main/Abbott CARDELREC - Goulbourn Lincoln Fields Station Carlingwood Lincoln Mall Lincoln Fields Station 3A (L) CARLING, (R) WOODROFFE, QUEENS)	3
6:53 7:02 7:06 7:12 7:28 7:52 7:59 153 8:47 8:59	Tunney's Station B Lincoln Fields Station 1A Pinecrest A Bayshore Station B Terry Fox Station 3C Main/Abbott CARDELREC - Goulbourn Lincoln Fields Station Carlingwood Lincoln Mall Lincoln Fields Station 3A (L) CARLING, (R) WOODROFFE, QUEENS) EAST, EXIT ST.LAURENT SOUTH, (R)	3
6:53 7:02 7:06 7:12 7:28 7:52 7:59 153 8:47 8:59	Tunney's Station B Lincoln Fields Station 1A Pinecrest A Bayshore Station B Terry Fox Station 3C Main/Abbott CARDELREC - Goulbourn Lincoln Fields Station Carlingwood Lincoln Mall Lincoln Fields Station 3A (L) CARLING, (R) WOODROFFE, QUEENS)	3

	1	

90070 Effective	e: April 28, 2025	(TG 0) Type: 60
5:03	Industrial Garage	Trip N°
5:13	(Sign-on) Industrial Garage (R) ROADWAY TO BELFAST, TRAIN YARDS, (R) TERMINAI ROADWAY TO TRANSITWAY TRANSITWAY, (L) TRANSITW GREENBORO STATION.	., (R) BUSES ONLY , (L)
90	Hurdman Station	1
5:32	Greenboro Station B	
5:34	South Keys Station E	Ξ
5:38	Uplands/Hunt Club	
5:57	Billings Bridge Statio	n 2A
6:01	Hurdman Station B TRANSITWAY SOUTH TO GR STATION.	EENBORO
90	Hurdman Station	2
6:21	Greenboro Station B	
6:23	South Keys Station E	Ī
6:28	Uplands/Hunt Club	
6:47	Billings Bridge Statio	n 2A
6:53	Hurdman Station B	
90	Greenboro Station	3
6:57	Hurdman Station D	
7:04	Billings Bridge Statio	n 1A
7:19	Uplands/Riverside	
7:28	Uplands/Hunt Club	
7:35	South Keys Station A	
7:39	Greenboro Station C	
628	ÉS Louis Riel This is a school trip	4
8:00	Hurdman Station E	
8:10	Blair Station H	
8:16	Montreal/Hwy	
8:26	ÉS Louis Riel	

(R) BEARBROOK, (L) MONTREAL ROAD, QUEENSWAY WEST, EXIT ST.LAURENT, (L) ST.LAURENT, (R) INDUSTRIAL TO DEPOT.

3:48 Industrial Garage

90070	4 Weekday	(TG 0)				
Effective	Type: 60					
Routes:	Routes: 5, 6, 53, 117, 187					
5:04	Industrial Garage	Trip N°				
	(Sign-on)					
5:14	Industrial Garage					
	(L) INDUSTRIAL, (R) ST.LAURE ELMVALE TERMINAL.	NT, (R) INTO				
5	Laurier Station	1				
5:22	Elmvale					
5:27	Hospital main stop					
5:33	St.Paul University					
5:37	Elgin / Gladstone					
5:44	Rideau C. E B					
5:49	Laurier Station					
	(R) LAURIER, (R) NICHOLAS, W BESSERER, (L) CUMBERLAND,					
6	Greenboro Station	2				
	NOTE: If early, please wait ex	ktra time at				
	Besserer layup. No layup on	Daly.				
5:59	Rideau C. W A					
6:04	Parliament Station B					
6:11	Gladstone / Bank					
6:16	Lansdowne	4D				
6:23	Billings Bridge Station					
6:24 6:28	Billings Bridge Station Bank / Johnston					
6:40	Greenboro Station C					
117	Baseline Station	3				
6:54	Greenboro Station B					
7:04	Hunt Club / Riversde					
7:15	MacFarlane/Briggs					
7:21	Vaan / Woodroffe					
7:29	Baseline Station 2A					
53	Merivale/Viewmoun	t 4				
	This is a school trip					
7:33	Baseline Station 1C					
7:50	Merivale/Viewmount					
	VIEWMOUNT, (R) FISHER, (R) F WALES, TO AMBERWOOD.	PRINCE OF				
	TITLES, ISTANDERWOOD.					

187	Baseline Station	5	
8:06	Amberwood / Prince Of Wales		
8:15 Grenfell			
8:27	Baseline Station 2A		
53	Tunney's Station	6	
8:30	Baseline Station 1B		
8:39	Merivale/Woodfield		
8:47	Baseline / Clyde		
8:59	Carling / Holland		
9:07	Tunney's Station E		
	ROADWAY TO SCOTT, (L) SCOTT, (R) PARKDALE, (L) RAMP TO QUEENSWAY EAST, EXIT ST.LAURENT BLVD., (R) ST.LAURENT, (R) INDUSTRIAL TO DEPOT.		
9:29	Industrial Garage		

90070 Effective	e: April 28, 2025	(TG 0) Type: 60
5:34	Industrial Garage	Trip N°
	(Sign-on)	
5:44	Industrial Garage (L) INDUSTRIAL, (L) ST.LAUF	RENT FOLLOW
	RAMP TO QUEENSWAY WES	ST, EXIT
	RICHMOND, (L) RICHMOND, (R) BUSES ONLY ROADWAY STATION.	
81	Tunney's Station	1
6:06	Bayshore Station A	
6:19	Pinecrest	
6:35	Central Park / Meriva	ale
6:49	Carling / Kirkwood	
6:59	Tunney's Station E	
14	St Laurent Station	2
7:06	Tunney's Station E	
7:11	Parkdale/Wllngtn	
7:25	Gladstone / Bank	
7:36	Rideau C. E B	
7:44	N River/McArthur	
7:57	St Laurent Station C	
7	Carleton Universit	y 3
8:10	St Laurent Station D	
8:21	Montreal/St.L	
8:33	Beechwood / Crichto	on
8:38	Rideau / Augusta	
8:43	Rideau C. W A	
8:49	Parliament Station B	}
8:56	Gladstone / Bank	
9:03	Lansdowne	
9:06 9:18	Bank / Sunnyside	\
9.10	Carleton University A	٦

CONTINUE DROPPING OFF PASSENGERS WHILE TRAVELLING ON DEADHEAD TO SUNNYSIDE) CONTINUE CAMPUS, (L) UNIVERSITY RD., SUNNYSIDE, (R) BRONSON, EXIT RAMP TO RIVERSIDE DR EAST, (R) RIVERSIDE, (R) DATA CENTRE RD, (L) BUS ROAD TO LOWER BILLINGS BRIDGE, (R) RAMP TO TRANSITWAY, (L) TRANSITWAY NORTHBOUND, (R) TRANSITWAY EAST, (R) 1ST ROADWAY, (L) TERMINAL, (L) TRAINYARDS, (R) BELFAST, (R) ROADWAY AT LIGHTS (L) ROADWAY TO INDUSTRIAL DEPOT. Industrial Garage

90070	7 Weekday (TG 0)	
Effectiv	e: April 28, 2025 Type: 60	
Routes:	24, 162, 646	
5:35	Industrial Garage Trip	N°
	(Sign-on)	
5:45	Industrial Garage	
24	St Laurent Station	1
5:59	Shefford/Loyola	
6:09	Ogilvie/Lassiter	
6:16	Gloucster HS	
6:24	Blair Station A	
6:34	St Laurent Station C	
	CONTINUE ROADWAY TO LOWER LEVEL, (L)	
	RAMP TO ST LAURENT, (L) ST LAURENT, (R) TREMBLAY, (R) VANIER PKWY, (R) RAMP TO	
	QUEENSWAY WEST, EXIT CASTLEFRANK, (R)	
	KANATA, (L) LORD BYNG TO TERRY FOX STATION.	
162	Tanger Outlet Mall	2
7:00	Terry Fox Station 3C	
7:15	Tanger Outlet Mall	
	CONTINUE CAMPEAU TO ROUNDABOUT,	
	RETURN CAMPEAU TO SCHEDULE.	_
162	Terry Fox Station	3
7:18	Tanger Outlet Mall	
7:33	Terry Fox Station 3B	
646	Canterbury HS	4
	This is a school trip	
7:40	Terry Fox Station 4A	
7:46	Terry Fox / Maple Ridge S/B	
7:53	Hazeldean Mall	
7:59	Robertson/Moodie	
8:05	Baseline \ Sandcastle	
8:15	Baseline Station 1A	
8:19	Algonquin Main entrance	
8:27	Merivale/Baseline	
8:40	Billings Bridge Station 4B	
8:57	Canterbury HS	
	(R) CANTERBURY, (R) HALIFAX, (L) WALKLEY, (L) ST.LAURENT, (L) INDUSTRIAL TO DEPOT.	
	(L) ST. LAGITLINI, (L) INDUSTRIAL TO DEPOT.	

9:10 Industrial Garage 1

90070	8 Weekday	(TG 0)					
	-	Type: 60					
	Effective: April 28, 2025 Type: 60 Routes: 10, 628						
5:39	Industrial Garage	Trip N°					
0.00	(Sign-on)	mp iv					
5:49	Industrial Garage						
	ROADWAY TO INDUSTRIAL						
	TERMINAL, (L) TRANSITWA STATION, LOOP TO PARKIN						
	EXCESS TIME.	· 					
10	St.Paul University	, 1					
5:57	Hurdman Station C						
6:01	Billings Bridge Stati	on 1A					
6:08	Carleton University	В					
6:10	Bronson / Sunnysid	е					
6:18	Slater/Bay						
6:21	Lyon Station B						
6:24	Parliament Station	-					
6:27	Mackenzie King Br	- EB					
6:35	Mann/Chapel						
6:40	St.Paul University						
10	Hurdman Station	2					
7:07	St.Paul University						
7:13	Lees Station B						
7:27	Mackenzie King Br						
7:31	Parliament Station I	3					
7:35	Lyon Station A						
7:38	Bronson / Somerse						
7:50	Bronson / Sunnysid						
7:55	Carleton University						
8:00 8:04	Billings Bridge Station B	on 2A					
8:04	Hurdman Station B						
628	ÉS Louis Riel	3					
	This is a school trip						
8:07	Hurdman Station E						
8:17	Blair Station H						
8:23	Montreal/Hwy						
8:33	ÉS Louis Riel						

(R) BEARBROOK, (L) MONTREAL ROAD, QUEENSWAY WEST, EXIT ST.LAURENT, (L) ST.LAURENT, (R) INDUSTRIAL TO DEPOT.

8:55 Industrial Garage

90070	9 Weekday	(TG 0)
	e: April 28, 2025	Type: 60
Routes:	-	1 9 00. 00
5:45	Industrial Garage	Trip N°
00	(Sign-on)	
5:55	Industrial Garage	
	(L) INNES, (L) ST.LAURENT, Q	
	WEST, EXIT TERRY FOX SOU HAZELDEAN, (L) IBER, (R) ABI	,
	TO ROUTE.	- , ()
62	Tunney's Station	1
6:31	CARDELREC - Gould	oourn
6:36	Granite Ridge	
6:47	Tanger Outlet Mall	
6:59	Terry Fox Station 4A	
7:06	Teron Station 2A	
7:17	Bayshore Station A	
7:26	Pinecrest B	
7:33	Queensway Stn 4A	
7:36	Lincoln Fields Station	2A
7:44	Tunney's Station C	
698	Ridgemont HS	2
	This is a school trip	
8:09	Blohm / Forestglade	
8:15	Lorry Greenbrg/Conre	оу
8:20	Hunt Club / Lorry Gre	enberg
8:30	Greenboro Station A	
8:42	Ridgemont HS	
	CONTINUE ALTA VISTA, (R) IN (L) INDUSTRIAL DEPOT.	IDUSTRIAL AVE,
9:02	Industrial Garage	
	9	

	0 Weekday e: April 28, 2025 98, 265, 678	(TG 0) Type: 60
5:50	Industrial Garage	Trip N°
	(Sign-on)	
6:00	Industrial Garage	ENT FOLLOW
	(L) INDUSTRIAL, (L) ST.LAUR RAMP TO QUEENSWAY WES	T, EXIT
	CASTLEFRANK, (R) KANATA, TO TERRY FOX STATION.	(L) LORD BYNG
265	Tunney's Station	1
6:29	Terry Fox Station 4B	
6:41	Varley/Beaverbrook	
6:53	Teron/Penfield	
6:56	Eagleson P&R 2A	
7:29	Tunney's Station C	
678	ÉS Louis Riel	2
	This is a school trip	
7:54	Jeanne D'Arc / Hwy	174 4B
8:04	Orleans Station 2C	
8:13	Forest Valley / St. Jo	seph
8:23	ÉS Louis Riel	
98	Hurdman Station	3
8:45	Hunt Club / Hawthorn	
9:03	Hunt Club / Lorry Gre	•
9:12	South Keys Station A	\
9:13	Greenboro Station A	_
9:18	Billings Bridge Stn 2/	A
9:21	Hurdman Station B TRANSITWAY EAST, (R) 1ST	POADWAY (L)
	TERMINAL, (L) TRAINYARDS,	(R) BELFAST, (R)
	ROADWAY AT LIGHTS, THEN INDUSTRIAL DEPOT.	(L) ROADWAY TO
9:36	Industrial Garage	



90071 Effective Routes:	e: April 28, 2025	(TG 0) Type: 60
5:51	Industrial Garage	Trip N°
6:01	(Sign-on) Industrial Garage (L) INDUSTRIAL, (R) ST.LAURE (L) BANK, (R) LEITRIM, (L) GILL ROADWAY TO LEITRIM PARK	IGAN, (R)
93	Bank / Rotary	1
6:24	Leitrim P&R B	
6:27	Albion/Leitrim	
6:33	Kelly Farm / Bradwell	
6:41	Bank / Rotary	
93	Leitrim P&R	2
6:42	Bank / Rotary	
6:47	Kelly Farm / Bradwell	
6:53	Leitrim P&R A	
93	Bank / Rotary	3
6:54	Leitrim P&R B	
6:57	Albion/Leitrim	
7:03	Kelly Farm / Bradwell	
7:11	Bank / Rotary	
93	Leitrim P&R	4
7:12	Bank / Rotary	
7:17	Kelly Farm / Bradwell	
7:23	Leitrim P&R A	
93	Bank / Rotary	5
7:24	Leitrim P&R B	
7:27	Albion/Leitrim	
7:34	Kelly Farm / Bradwell	
7:43	Bank / Rotary	
93	Leitrim P&R	6
7:44	Bank / Rotary	
7:50	Kelly Farm / Bradwell	
7:56	Leitrim P&R A	
697	Ridgemont HS	7

	This is a school trip
7:59	Leitrim P&R B
3:08	Kelly Farm / Bradwell
3:15	Bank / Leitrm
3:25	Queensdale/Bank
3:30	Bridlepath / Albion
3:35	South Keys Station A
3:36	Greenboro Station A
3:46	Ridgemont HS
	CONTINUE ALTA VISTA, (R) INDUSTRIAL AVE, (L) INDUSTRIAL DEPOT.
9:06	Industrial Garage

9:19

Industrial Garage



90071 Effective	e: April 28, 2025 Type: 6	G 0) 0
6:06	Industrial Garage (Sign-on)	Trip N°
6:16	Industrial Garage (L) INDUSTRIAL, (L) ST.LAURENT, FOLLOW RAMP TO QUEENSWAY WEST, EXIT RICHMOND, (L) RICHMOND, (R) HOLLY AG (R) BUSES ONLY ROADWAY TO BAYSHO STATION.	CRES,
81	Tunney's Station	1
6:36	Bayshore Station A	
6:49	Pinecrest	
7:05	Central Park / Merivale	
7:19	Carling / Kirkwood	
7:29	Tunney's Station E (L) SCOTT, (R) PARKDALE, (R) RAMP TO QUEENSWAY WEST, EXIT RICHMOND, (L RICHMOND, (R) HOLLY ACRES, (R) ROAD TO BAYSHORE STATION.	
88	Hurdman Station	2
7:58	Bayshore Station C	
8:07	Queensway Carleton Hospital	
8:17	Baseline Station 1B	
8:22	Algonquin Main entrance	
8:32	Merivale/Baseline	
8:43	Billings Bridge Station 2A	
8:50	Hurdman Station B TRANSITWAY EAST, (R) 1ST ROADWAY, (TERMINAL, (L) TRAINYARDS, (R) BELFAS ROADWAY AT LIGHTS, THEN (L) ROADWAY INDUSTRIAL DEPOT.	T, (R)
9:05	Industrial Garage	



	5 Weekday e: April 28, 2025 75, 80, 173	(TG 0) Type: 60DD
6:06	Industrial Garage	Trip N°
6:16	(Sign-on) Industrial Garage (R) ROADWAY TO BELFAST, (TRAIN YARDS, (R) TERMINAL TERMINAL TO RIVERSIDE, (L) FOLLOW RAMP TO QUEENSV PARKDALE, (R) PARKDALE, (L) INTO TUNNEYS STATION.	, CONTINUE RIVERSIDE, VAY WEST, EXIT
75	Barrhaven Ctr	1
6:37	Tunney's Station F	
6:44	Westboro A	
6:52	Lincoln Fields Station	1B
7:01 7:10	Baseline Station 1D Fallowfield Station 1A	
7:10 7:18	Barrhaven Ctr 1A	`
173	Citigato / Crosskov	2
7:23	Citigate / Crosskey Barrhaven Ctr 2A	- -
7:33	Fallowfield Station 1A	\
7:41	Greenbank / Malvern	
7:46	Kennevale	
7:52	Citigate / Crosskeys	
173	Barrhaven Ctr	3
7:54	Citigate / Crosskeys	
8:00	Kennevale	
8:07 8:17	Greenbank / Malvern Fallowfield Station 2A	
8:28	Barrhaven Ctr 1A	`
80	Tunney's Station	4
8:32	Barrhaven Ctr 2A	
8:33	Market Place 2A	
8:41	Nepean Woods 2A	
8:50	Leikin	
8:55	Merivale/Slack	1.
9:06	Meadowlands/Meriva	le
9:21	Carling / Holland	

9:29 Holland / Scott Tunney's Station E 9:29 ROADWAY TO SCOTT, (L) SCOTT, (R) PARKDALE, (L) RAMP TO QUEENSWAY EAST, EXIT ST.LAURENT BLVD., (R) ST.LAURENT, (R) INDUSTRIAL TO DEPOT. 9:51 Industrial Garage

	6 Weekday e: April 28, 2025 7, 38, 48, 226	(TG 0) Type: 60
4:09	Industrial Garage	Trip N°
4:19	(Sign-on) Industrial Garage (L) INDUSTRIAL, INNES, (L) B HIGHWAY 174 EAST, (R) TRIM ROUNDABOUT AT TAYLOR C TO TRIM NORTH, (R) INTO PA	M ROAD TO REEK, RETURN
38	Blair Station	1
4:36	Trim Park & Ride 2A	
4:43	Jeanne D'Arc / Tenth	Line
4:48	Orleans Station 2C	
4:55	Jeanne D'Arc / Hwy	174 2A
5:05	Blair Station C	
	(R) ROADWAY TO BLAIR, (R) BLACKBURN BYPASS, (R) NA	
	COBURN TO PARK AND RIDE	
226	Blair Station	2
5:39	Chapel Hill / P & R A	
5:46	Navan/Innes	
5:49	Innes / Eastpark	
5:53	Bearbrook / Westpar	k
5:59	Montreal/Hwy	
6:03	Blair Station A	
	ROADWAY TO GLOUCESTER ROADWAY TO BLAIR, (R) BLA HWY 174 WEST, EXIT VANIER VANIER PARKWAY, RIVERSII (L) TRANSITWAY TO HURDM	AIR, (R) RAMP TO R PARKWAY, (L) DE, (R) TERMINAL,
48	Carleton Universit	y 3
6:37	Hurdman Station D	
6:45	Coronation / Russell	
6:51	Elmvale	
7:06	Featherston	
7:17	Billings Bridge Statio	
7:29	Carleton University A	\
7	St Laurent Station	4
7:39	Carleton University A	1
7:44	Bank / Grove	

7:47	Lansdowne
7:54	Gladstone / Bank
8:02	Parliament Station A
8:05	Rideau C. E B
8:07	Rideau / King Edward
8:12	St-Patrick Brdg
8:25	Montreal/St.L
8:40	St Laurent Station C
	CONTINUE ROADWAY TO LOWER LEVEL, (L)
	RAMP TO ST.LAURENT, (L) ST.LAURENT, (R)
0.50	INDUSTRIAL TO DEPOT.
8:53	Industrial Garage

900717	7 Weekday	(TG 0)
Effective	: April 28, 2025	Type: 60
Routes: 5	6, 261, 668	
6:26	Industrial Garage	Trip N°
	(Sign-on)	
6:36	Industrial Garage	ENT
	(L) INDUSTRIAL, (L) ST.LAUR QUEENSWAY WEST, EXIT EA	
	TO BRIDGESTONE.	
668	Holy Trinity HS This is a school trip	1
7:08	Eagleson / Bridgesto	ne
7:24	Stonehven/Bridlewoo	od
7:40	Holy Trinity HS	
	CONTINUE WB ON KATIMAV FOX, FOLLOW RAMP TO QUI	
	EXIT CARP, (L) CARP, (R) HA KITIWAKE.	
261	Tunney's Station	2
8:00	Kittiwake / Sundew	
8:00 8:14	Kittiwake / Sundew Palladium / Huntmar	
	· ·	
8:14	Palladium / Huntmar	3
8:14 8:53	Palladium / Huntmar Tunney's Station C	
8:14 8:53 56	Palladium / Huntmar Tunney's Station C Union	
8:14 8:53 56 8:59	Palladium / Huntmar Tunney's Station C Union Tunney's Station E	
8:14 8:53 56 8:59 9:14	Palladium / Huntmar Tunney's Station C Union Tunney's Station E Parkdale / Carling	
8:14 8:53 56 8:59 9:14 9:18	Palladium / Huntmar Tunney's Station C Union Tunney's Station E Parkdale / Carling Preston / Carling	
8:14 8:53 56 8:59 9:14 9:18 9:28	Palladium / Huntmar Tunney's Station C Union Tunney's Station E Parkdale / Carling Preston / Carling Isabella / Metcalfe	
8:14 8:53 56 8:59 9:14 9:18 9:28 9:35	Palladium / Huntmar Tunney's Station C Union Tunney's Station E Parkdale / Carling Preston / Carling Isabella / Metcalfe Lees Station B Union GO AROUND THE TRAFFIC C	3 CIRCLE TO HEAD
8:14 8:53 56 8:59 9:14 9:18 9:28 9:35	Palladium / Huntmar Tunney's Station C Union Tunney's Station E Parkdale / Carling Preston / Carling Isabella / Metcalfe Lees Station B Union GO AROUND THE TRAFFIC C SOUTH ON KING EDWARD, (VANIER PKWY, CONTINUE T	3 CIRCLE TO HEAD L) ST.PATRICK, (R) O RAMP FOR
8:14 8:53 56 8:59 9:14 9:18 9:28 9:35	Palladium / Huntmar Tunney's Station C Union Tunney's Station E Parkdale / Carling Preston / Carling Isabella / Metcalfe Lees Station B Union GO AROUND THE TRAFFIC C SOUTH ON KING EDWARD, (VANIER PKWY, CONTINUE T QUEENSWAY EAST, EXIT ST	CIRCLE TO HEAD L) ST.PATRICK, (R) O RAMP FOR LAURENT, (R) ST
8:14 8:53 56 8:59 9:14 9:18 9:28 9:35	Palladium / Huntmar Tunney's Station C Union Tunney's Station E Parkdale / Carling Preston / Carling Isabella / Metcalfe Lees Station B Union GO AROUND THE TRAFFIC C SOUTH ON KING EDWARD, (VANIER PKWY, CONTINUE T	CIRCLE TO HEAD L) ST.PATRICK, (R) O RAMP FOR LAURENT, (R) ST

90071	9 Weekday	(TG 0)
Effective	e: April 28, 2025	Type: 60DD
Routes:	53, 75, 111	
6:31	Industrial Garage	Trip N°
	(Sign-on)	
6:41	Industrial Garage (R) ROADWAY TO BELFASTRAIN YARDS, (R) TERMIN ROADWAY TO TRANSITW TRANSITWAY, (L) TRANSI ROADWAY TO LOWER LE BRIDGE STATION.	NAL, (R) BUSES ONLY AY, (L) TWAY SOUTH, (R)
111	Baseline Station	1
6:55	Billings Bridge Sta	tion 3B
7:05	Pr. of Wales/Mead	wlnds
7:14	Meadowlands/Mer	
7:24	Baseline Station 2	A
53	Merivale/Viewmo	ount 2
7:32	Baseline Station 1	С
7:49	Merivale/Viewmou	nt
	VIEWMOUNT, (L) GRANT (MACDONALD, (L) MERIVA (L) WOODROFFE, TRANS JOCKVALE, (R) LONGFIEL GREENBANK, (L) ROADW. CENTRE.	LE, (R) HUNT CLUB, ITWAY,(L) DS,(R) CAMBRIAN, (L)
75	Tunney's Station	1 3
8:15	Minto Rec Centre	
8:26	Kilmarnck	
8:36	Barrhaven Ctr 2A	
8:45	Fallowfield Station	2A
8:58	Baseline Station 2	
9:08	Lincoln Fields Stat	ion 2A
9:15	Westboro B	
9:19	Tunney's Station C ROADWAY TO SCOTT, (L) PARKDALE, (L) RAMP TO EXIT ST.LAURENT BLVD., INDUSTRIAL TO DEPOT.	SCOTT, (R) QUEENSWAY EAST,
9:41	Industrial Garage	

900720	0 Weekday	(TG 0)
Effective	: April 28, 2025	Type: 60
Routes: 2	20, 88, 628	
6:37	Industrial Garage	Trip N°
	(Sign-on)	
6:47	Industrial Garage	
	(L) INDUSTRIAL, (L) ST.L RAMP TO QUEENSWAY	
	RICHMOND, (L) RICHMO	ND, (R) HOLLY ACRES,
	(R) BUSES ONLY ROAD STATION.	WAY TO BAYSHORE
88	Hurdman Statio	on 1
7:07	Bayshore Station	С
7:15	Queensway Carle	eton Hospital
7:24	Baseline Station	1B
7:29	Algonquin Main e	ntrance
7:39	Merivale/Baseline)
7:50	Billings Bridge Sta	
8:00	Hurdman Station	В
628	ÉS Louis Riel This is a school trip	2
8:03	Hurdman Station	E
8:13	Blair Station H	
8:19	Montreal/Hwy	
8:29	ÉS Louis Riel	
	CONTINUE ROADWAY, (MONTREAL ROAD, QUE	
	ST.LAURENT, (L) ST.LAU	
	ST.LAURENT STATION.	
20	Rideau C. W	3
8:47	St Laurent Station	n D
9:00	Montfort Hospital	
9:02	Brittany	
9:08	Alfred / Mtl	
9:13	White Fathers	
9:19	Beechwood / Cric	enton
9:31	Rideau C. W A	IACKENZIE BRIDGE (R)
	RAMP TO NICHOLAS, (L)	NICHOLAS, FOLLOW
	RAMP TO 417 EAST, EXI ST.LAURENT, (R) INDUS	
	INDUSTRIAL DEPOT.	` ,

9:48 Industrial Garage

Trip N°

90072	•	(TG 0)
	: April 28, 2025	Type: 60
Routes: 6		
6:41	Industrial Garage	Trip N°
G.E1	(Sign-on)	
6:51	Industrial Garage ROADWAY TO BELFAST, COVENTRY, (L) VANIER P TO QUEENSWAY WEST, I (L) TERRY FOX, (L) INTO I AND RIDE.	PARKWAY, (R)RAMP EXIT MARCH ROAD,
674	All Saints HS This is a school trip	1
7:30	Innovation P&R A	
7:36	Klondike / March	
7:46	March/Terry Fox	
7:57	All Saints HS	
	(L) KANATA, (L) TERRY FO CENTRUM, (R) ROLAND N FOX STATION.	
67	Cope/Paseana	2
8:08	Terry Fox Station	4A
8:15	Terry Fox / Maple	Ridge S/B
8:24	Cope/Paseana	
67	Tunney's Station	n ³
8:26	Cope/Paseana	
8:32	Cope Dr. Loop	
8:35	Cope/Rouncey	
8:44	Terry Fox / Maple	Grove N/B
8:53	Eagleson P&R 2A	2:1 00
8:54	Eagleson Park & F	Ride 2B
8:57 9:11	Moodie Station Lincoln Fields Stat	ion 2A
9:11	Tunney's Station E	
9.20	ROADWAY TO SCOTT, (L) PARKDALE, (L) RAMP TO EXIT ST.LAURENT BLVD., INDUSTRIAL TO DEPOT.	SCOTT, (R) QUEENSWAY EAST,
9:47	Industrial Garage	




90072	2 Weekday	(TG 0)
Effective	e: April 28, 2025	Type: 60
Routes:	12, 56, 226	
6:43	Industrial Garage	Trip N
	(Sign-on)	
6:53	Industrial Garage	
	(L) INDUSTRIAL, INNES, INNE NAVAN RD, (L) BRIAN COBUR	
	RIDE.	
226	Blair Station	1
7:09	Chapel Hill / P & R A	
7:16	Navan/Innes	
7:19	Innes / Eastpark	
7:23	Bearbrook / Westpar	k
7:29	Montreal/Hwy	
7:33	Blair Station A	
12	Tunney's Station	2
7:38	Blair Station I	
7:49	Ogilvie/Mtrl	
7:53	Montreal/Blair	
8:00	Montreal/St.L	
8:12	Rideau / Charlotte	
8:18	Rideau C. W A	
8:21	Parliament Station B	
8:26	Lyon Station A	
8:30	Pimisi Stn C	
8:33	Tunney's Station C	
56	Inglewood at Hosp	oital
8:44	Tunney's Station E	
8:59	Inglewood at Hospita	ıl
	(L) MACFARLANE, (R) CARLIN	
	(R) RAMP TO QUEENSWAY E ST.LAURENT, (R) ST. LAUREN	
	(L) ROADWAY AT TRAFFIC LI INDUSTRIAL GARAGE.	
0.04	INDUSTRIAL GARAGE.	

Industrial Garage

9:21



90072 Effective	3 Weekday e: April 28, 2025	(TG 0) Type: 60
Routes:	7, 48	
6:50	Industrial Garage	Trip N°
7.00	(Sign-on)	
7:00	Industrial Garage (L) INDUSTRIAL, (L) ST LAURE	NT (R) RUSES
	ONLY ROADWAY, (R) RAMP TO OF ST LAURENT TERMINAL.	
7	Carleton University	,
7:09	St Laurent Station D	
7:18	Montreal/St.L	
7:30	Beechwood / Crichtor	า
7:34	Rideau / Augusta	
7:39	Rideau C. W A	
7:44	Parliament Station B	
7:51	Gladstone / Bank	
7:57	Lansdowne	
7:59	Bank / Sunnyside	
8:11	Carleton University A	
48	Hurdman Station	2
8:18	Carleton University A	
8:29	Billings Bridge Station	1 4B
8:40	Featherston	
8:57	Elmvale	
9:02	Coronation / Russell	
9:10	Hurdman Station B	
	TRANSITWAY EAST, (R) 1ST F TERMINAL, (L) TRAINYARDS, (
	ROADWAY AT LIGHTS, THEN INDUSTRIAL DEPOT.	
9:25	Industrial Garage	
	·· -· J -	



90072 Effective	e: April 28, 2025	(TG 0) Type: 60
7:01	Industrial Garage	Trip N°
7:11	(Sign-on) Industrial Garage (R) ROADWAY TO BELFAST, TRAIN YARDS, (R) TERMINA ROADWAY TO TRANSITWAY TRANSITWAY, (L) TRANSITV RAMP TO WALKLEY, (L) WAL	L, (R) BUSES ONLY ', (L) VAY SOUTH, (L)
92	St-Pat. HS This is a school trip	1
7:27	Walkley	
7:30	Greenboro Station E	}
7:33	South Keys Station	Ε
7:40	Paul Anka/Uplands	
7:56	Walkley Station C	
8:03	St-Pat. HS	
	ALTA VISTA, (L) HERON, (L) WALKLEY, (L) BUSES ONLY TRANSITWAY, (L) TRANSITV GREENBORO STATION.	ROADWAY TO
644	Canterbury HS This is a school trip	2
8:16	Greenboro Station E	3
8:26	Hunt Club / Lorry Gr	eenberg
8:32	Lorry Greenbrg/Con	roy
8:40	Johnston / Conroy	
8:49	Canterbury HS (R) CANTERBURY, (R) HALIF (L) ST.LAURENT, (L) INDUST	
9:02	Industrial Garage	TWILE TO DET OT.

		1	

90072	5 Weekday	(TG 0)
Effective	e: April 28, 2025	Type: 60
Routes:	98, 698	
7:03	Industrial Garage	Trip N°
	(Sign-on)	
7:13	Industrial Garage	
	(L) INDUSTRIAL, (R) ST.LAURE CONTINUE HAWTHORNE, (R)	
	BLOHM TO SCHEDULE.	
698	St-Pat. HS	1
	This is a school trip	
7:25	Blohm / Forestglade	
7:31	Lorry Greenbrg/Conre	ру
7:37	Hunt Club / Lorry Gre	enberg
7:48	Greenboro Station A	
7:59	St-Pat. HS	
	ALTA VISTA, (R) HERON, (L) W CONROY, (L) HUNT CLUB TO	
98	Hurdman Station	2
8:15	Hunt Club / Hawthorn	ie
8:33	Hunt Club / Lorry Gre	enberg
8:44	South Keys Station A	
8:45	Greenboro Station A	
8:50	Billings Bridge Stn 2A	١
8:54	Hurdman Station B	
98	South Keys Station	1 3
8:59	Hurdman Station C	
9:04	Billings Bridge Stn 1A	\
9:09	Greenboro Station B	
9:10	South Keys Station D	
	TRANSITWAY SOUTH TO SOU BACK TO TRANSITWAY NORT	
	TRANSITWAY EAST, (R) 1ST F	ROADWAY, (L)
	TERMINAL, (L) TRAINYARDS, ROADWAY AT LIGHTS, THEN	
0.24	INDUSTRIAL DEPOT.	
9:34	Industrial Garage	



900720 Effective Routes: 7	: April 28, 2025	(TG 0) Type: 60
7:05	Industrial Garage	Trip N°
	(Sign-on)	
7:15	Industrial Garage (L) INDUSTRIAL, (L) ST LAUREN ONLY ROADWAY, (R) RAMP TO OF ST LAURENT TERMINAL.	
7	Carleton University	1
7:24	St Laurent Station D	
7:33	Montreal/St.L	
7:45	Beechwood / Crichton	
7:49	Rideau / Augusta	
7:54	Rideau C. W A	
7:59	Parliament Station B	
8:06	Gladstone / Bank	
8:12	Lansdowne	
8:14	Bank / Sunnyside	
8:26	Carleton University A	
48	Hurdman Station	2
8:33	Carleton University A	
8:44	Billings Bridge Station	4B
8:54	Featherston	
9:10	Elmvale	
9:15	Coronation / Russell	
9:22	Hurdman Station B TRANSITWAY EAST, (R) 1ST RO TERMINAL, (L) TRAINYARDS, (R ROADWAY AT LIGHTS, THEN (L INDUSTRIAL DEPOT.	R) BELFAST, (R)
9:37	Industrial Garage	

	1	

00073	7 Wookdov	(TG 0)
	7 Weekday	, ,
	e: April 28, 2025 640, 698	Type: 60
		T N10
7:12	Industrial Garage	Trip N°
7.00	(Sign-on)	
7:22	Industrial Garage (L) INDUSTRIAL, (R) ST.LAU	RENT RUSSELL
	CONTINUE HAWTHORNE, (F	
	BLOHM TO SCHEDULE.	
698	St-Pat. HS	1
	This is a school trip	
7:34	Blohm / Forestglade	•
7:40	Lorry Greenbrg/Con	roy
7:46	Hunt Club / Lorry Gr	eenberg
7:57	Greenboro Station A	
8:08	St-Pat. HS	
	ALTA VISTA, (L) HERON, (L)	,
	WALKLEY, (L) BUSES ONLY TRANSITWAY, (L) TRANSITV	
	GREENBORO STATION.	
640	Brookfield HS	2
	This is a school trip	
8:21	Greenboro Station E	3
8:28	Paul Anka/Uplands	
8:45	Brookfield HS	
9:05	Industrial Garage	



90072 Effective	8 Weekday e: April 28, 2025	(TG 0) Type: 60
Routes:	•	
7:17	Industrial Garage (Sign-on)	Trip N°
7:27	Industrial Garage (R) ROADWAY TO BELFAST, (L TRAIN YARDS, (R) TERMINAL, ROADWAY TO TRANSITWAY, (TRANSITWAY, (L) TRANSITWAY GREENBORO STATION.	(R) BUSES ONLY L)
6	Springfield/Maple L	ane 1
7:45	Greenboro Station B	
7:53	Bank / Johnston	
8:05	Billings Bridge Station	4C
8:12	Lansdowne	
8:19	Gladstone / Bank	
8:27	Parliament Station A	
8:32	Rideau C. E B	
8:42	St-Patrick Brdg	
8:54	Springfield/Maple Lan	e
56	Tunney's Station	2
9:10	Union	
9:24	Lees Station A	
9:38	Preston / Carling A	
9:41	Inglewood at Hospital	
9:48	Tunney's Station E ROADWAY TO SCOTT, (L) SCO PARKDALE, (L) RAMP TO QUEI EXIT ST.LAURENT BLVD., (R) S INDUSTRIAL TO DEPOT.	ENSWAY EAST,
10:10	Industrial Garage	



90072	9 Weekday	(TG 0)
Effective	e: April 28, 2025	Type: 60
Routes:	14, 30	
8:00	Industrial Garage	Trip N°
	(Sign-on)	
8:10	Industrial Garage (L) INDUSTRIAL, INNES, (L) BLAIR FOLLOW
	RAMP TO 174 EAST, EXIT SOUTH TO GREY NUNS.	
30	ÉS Gisele Lalon	de ¹
	This is a school trip	
8:24	Jeanne D'Arc / Gr	•
8:33	Jeanne D'Arc / Inr	
8:41	Brian Coburn/Lakeridge EB	
8:50	ÉS Gisele Lalonde CONTINUE ROADWAY, MILLENNIUM, (R) TRIM,	
	(L) HIGHWAY 174 WEST,	EXIT ST.LAURENT
	BLVD, (L) ST LAURENT, (LEVEL OF ST.LAURENT S	
14	Tunney's Statio	n ²
9:29	St Laurent Station	D
9:43	N River/McArthur	
9:53	Rideau C. W A	
10:02	Gladstone / Bank	
10:10	Parkdale/Wllngtn	
10:19	Tunney's Station E ROADWAY TO SCOTT, (L PARKDALE, (L) RAMP TO EXIT ST.LAURENT BLVD. INDUSTRIAL TO DEPOT.) SCOTT, (R) QUEENSWAY EAST,
10:41	Industrial Garage	



900802 Weekday (TG 0) Effective: April 28, 2025 Type: DD Routes: 12, 34, 35 5:02 Industrial Garage Trip N° (Sign-on) Industrial Garage 5:12 (L) INDUSTRIAL, INNES, INNES BYPASS, (R) NAVAN RD, (L) BRIAN COBURN TO PARK AND **Blair Station** 34 5:29 Chapel Hill / P&R A 5:30 Renaud/Saddleridge 5:38 Chapel Hill / P&R B 5:44 Orleans/Innes Orleans/Jeanne D'Arc 5:49 Jeanne D'Arc / Hwy 174 2A 5:55 Blair Station C 6:05 2 **Sweet Valley / Tenth Line** 35 6:12 Blair Station D Jeanne D'Arc / Hwy 174 1B 6:21 Orleans Station 1B 6:24 Tenth Line/Charlemagne 6:31 6:37 Charlemagne / Bottriel Harvest Valley / Lakeridge 6:49 Sweet Valley / Tenth Line 6:51 35 **Blair Station** 7:01 Sweet Valley / Tenth Line Harvest Valley / Lakeridge 7:05 Charlemagne / Bottriel 7:18 Tenth Line/Charlemagne 7:23 Orleans Station 2C 7:31 7:33 Orleans Park & Ride 4A Jeanne D'Arc / Hwy 174 2A 7:36 7:46 Blair Station C 7:46 **Blair Station C** Relief 12 **Tunney's Station** 7:52 Blair Station I

8:03

Ogilvie/Mtrl

8:07 8:14 8:26 8:32 8:35 8:40 8:44 8:47	Montreal/Blair Montreal/St.L Rideau / Charlotte Rideau C. W A Parliament Station B Lyon Station A Pimisi Stn C Tunney's Station C	
12	Blair Station	5
9:03	Tunney's Station E	
9:07	Pimisi Stn D	
9:16	Lyon Station B	
9:19	Parliament Station A	
9:22	Rideau C. E B	
9:39	Montreal / Marier	
9:40 9:49	Montreal/St.L Montreal/Blair	
9.49 9:54	Ogilvie/Mtrl	
10:02	Blair Station C	
10.02	(R) ROADWAY TO BLAIR, (R) BLAIR, (R) INNES,	
10.17	INDUSTRIAL, (R) INTO INDUSTRIAL DEPOT.	
10:17	Industrial Garage	

90080 Effective Routes: 1	: April 28, 2025	(TG 0) Type: DD
5:05	Industrial Garage	Trip N°
5:15	(Sign-on) Industrial Garage (L) INDUSTRIAL, (R) ST. LA BLACKBURN BYPASS, INNI (R) SWEETVALLEY TO TEN	ES, (R) TENTH LINE,
 35	Blair Station	1
5:38	Sweet Valley / Tent	h Line
5:40	Harvest Valley / Lal	
5:51	Charlemagne / Bott	•
5:54	Tenth Line/Charlem	
6:01	Orleans Station 2C	
6:03	Orleans Park & Rid	e 4A
6:06	Jeanne D'Arc / Hwy	/ 174 2A
6:14	Blair Station C	
<u>15</u>	Parliament Statio	on 2
6:29	Blair Station A	
6:30	Blair Station I	
6:36	La Cité C.	
6:42	Montreal/St.L	
6:51	Rideau / Charlotte	
6:55	Rideau C. W A	
7:00	Parliament Station	
	CONTINUE QUEEN, (L) BANKENT TO LAYUP	NK, (R) ALBERT, (R)
	(R) QUEEN TO PARLIAMEN BELOW FOR LAYUP LOCAT	
15	Blair Station	3
7:09	Parliament Station	A
7:13	Rideau C. E B	
7:19	Montreal / Marier	
7:27	Montreal/St.L	
7:34	La Cité C.	
7:42	Blair Station C	
15	Parliament Statio	on 4

7:49

Blair Station A

7:50	Blair Station I	
7:57	La Cité C.	
8:05	Montreal/St.L	
8:18	Rideau / Charlotte	
8:23	Rideau C. W A	
8:28	Parliament Station B	
	CONTINUE QUEEN, (L) BANK, (R) ALBERT, (R) KENT TO LAYUP	
	(R) QUEEN TO PARLIAMENT STATION. SEE	
	BELOW FOR LAYUP LOCATION	
15	Blair Station	5
0.27	Parliament Station A	
8:37	Paniament Station A	
8:42	Rideau C. E B	
	T diffidition ordination	
8:42	Rideau C. E B	
8:42 8:48	Rideau C. E B Montreal / Marier	
8:42 8:48 8:58	Rideau C. E B Montreal / Marier Montreal/St.L	
8:42 8:48 8:58 9:05	Rideau C. E B Montreal / Marier Montreal/St.L La Cité C. Blair Station C (R) ROADWAY TO BLAIR, (R) BLAIR, (R) INNES,	
8:42 8:48 8:58 9:05	Rideau C. E B Montreal / Marier Montreal/St.L La Cité C. Blair Station C	

	Weekday : April 28, 2025 11, 112, 116, 294	(TG 0) Type: DD
6:05	Industrial Garage	Trip N°
	(Sign-on)	•
6:15	Industrial Garage (R) ROADWAY TO BELFAST, (L TRAIN YARDS, (R) TERMINAL, TO TRANSITWAY, (L)TRANSITV HUNT CLUB EAST, (R) BANK (F MEADERING.	(R) ROADWAY VAY SOUTH TO
294	Greenboro Station	1
6:31	Lester / Meandering	
6:47	Greenboro Station C	
116	Baseline Station	2
6:53	Greenboro Station B	
7:01	Hunt Club / Riversde	
7:13	Knoxdale	
7:17	Baseline Station 2A	
111	Carleton University	3
7:25	Baseline Station 1B	
7:32	Meadowlands/Merival	е
7:40	Prince of Wales/Mead	owlands
7:49	Billings Bridge Station	4C
7:57	Carleton University A	
111	Baseline Station	4
8:11	Carleton University A	
8:18	Billings Bridge Station	3B
8:28	Pr. of Wales/Meadwln	ds
8:37	Meadowlands/Merival	e
8:47	Baseline Station 2A	
8:53 9:06 9:11 9:17 9:26	Billings Bridge State Baseline Station 1B Merivale/Viewmount Fisher / Viewmount Prince of Wales/Mead Billings Bridge Station	owlands

CONTINUE ROADWAY, (L) ROADWAY TO TRANSITWAY, (L) TRANSITWAY, (R) TRANSITWAY EAST, (R) 1ST ROADWAY, (L) TERMINAL, (L) TRAINYARDS, (R) BELFAST, (R) ROADWAY AT LIGHTS, THEN (L) ROADWAY TO INDUSTRIAL DEPOT.

9:45 Industrial Garage

	8 Weekday (T e: April 28, 2025 Type: E 40, 74, 94	G 0)
6:30	Industrial Garage (Sign-on)	Trip N°
6:40	(Sign=on) Industrial Garage (L) INDUSTRIAL, (R) ST.LAURENT (R) AG/ ST. LAURENT, (L) CONROY, (R) QUEENS	
40	South Keys This is a school trip	1
6:56	Queensdale/Conroy	
7:02	Bridlepath / Albion	
7:09	South Keys A	
94	Leitrim P&R	2
7:27	Dun Skipper / Cedar Creek	
7:33	Kelly Farm	
7:41	Leitrim P&R A	
	CONTINUE ROADWAY, (L) GILLIGAN, (L) LEITRIM, (L) LIMEBANK, (R) ROADWAY TO LIMEBANK STATION.	0
74	Tunney's Station	3
7:53	Limebank Station H	
7:59	Riverview Park & Ride 2A	
8:08	Nepean Woods 2A	
8:18	Fallowfield Station 2A	
8:29	Baseline Station 2B	
8:37	Queensway Stn 2A	
8:39	Lincoln Fields Station 2A	
8:46	Westboro B	
8:52	Tunney's Station C	
74	Limebank Station	4
8:55	Tunney's Station F	
9:03	Westboro A	
9:10	Lincoln Fields Station 1B	
9:12	Queensway Stn 1A	
9:20	Baseline Station 1D	
9:29	Fallowfield Station 1A	
9:38	Nepean Woods 1A	

9:42 Riverview Park & Ride 1A

9:48 Limebank Station C
CONTINUE ROADWAY, (L) LIMEBANK,
RIVERSIDE, (R) HUNT CLUB, (R) BUSES ONLY

1

RIVERSIDE, (R) HUNT CLUB, (R) BUSES ONLY ROADWAY TO TRANSITWAY NORTH, (R) TRANSITWAY EAST, (R) 1ST ROADWAY, (R) TERMINAL, INDUSTRIAL TO DEPOT.

10:22 Industrial Garage

	0 Weekday e: April 28, 2025 18, 30, 34	(TG 0) Type: 60
12:04	St L North Garage	Trip N°
12:14	(Sign-on) St L North Garage (L) BELFAST, (L) ST LAUREN ROADWAY, (R) RAMP TO UP LAURENT TERMINAL.	
18	Billings Bridge Sta	ation 1
12:20	St Laurent Station D	
12:26	Belfast / Tremblay	
12:32	N River/McArthur	
12:42	Rideau C. W A	
12:52	St.Paul University	
13:06	Billings Bridge Statio	n 3A
18	St Laurent Station	2
13:12	Billings Bridge Statio	n 4C
13:23	St.Paul University	
13:35	Rideau C. E B	
13:45	N River/McArthur	
13:49	Belfast / Tremblay	
13:58	St Laurent Station B CONTINUE ROADWAY TO LO RAMP TO ST.LAURENT, (L) S FOLLOW RAMP TO 417 EAST FOLLOW RAMP TO PLACE D (R) PLACE D ORLEANS DRIV (L) BELCOURT, (R) CARRIER SCHOOL.	T.LAURENT, , CONTINUE 174, ORLEANS DRIVE, E, (R) ST.JOSEPH, E TO GARNEAU
34	Saddleridge / Rena This is a school trip	aud ³
14:22	ES Garneau	
14:29	ES Garneau	
14:35	Innes / Orleans	
14:42	Chapel Hill / P & R A	
14:45	Renaud/Saddleridge	
14:50	Saddleridge / Renau (R) RENAUD, (L) MER BLEU, COBURN, (L) TRIM, (R) MILLE	(R) BRIAN

LALONDE SCHOOL.

30	Jeanne D'Arc / Hwy 174 This is a school trip	4
15:30	ÉS Gisele Lalonde	
15:37	ÉS Gisele Lalonde	
15:45	Brian Coburn / Lakeridge	
15:53	Jeanne D'Arc / Innes	
16:04	Jeanne D'Arc / Hwy 174 4A (R) RAMP TO HWY 174 WEST, QUEENSWAY, EXIT ST.LAURENT SOUTH, (R) BELFAST TO DEPOT.	
16:26	St L North Garage	

(TG 0) 901201 Weekday Effective: April 28, 2025 Type: 60 Routes: 32, 47, 93, 628 12:17 St L North Garage Trip N° (Sign-on) St L North Garage 12:27 (L) BELFAST, (R) ST.LAURENT, (L) CONROY, (L) BANK, (R) LEITRIM, (L) GILLIGAN, (R) ROADWAY TO LEITRIM PARK AND RIDE. 93 Bank / Rotary 12:54 Leitrim P&R B 12:57 Albion/Leitrim 13:04 Kelly Farm / Bradwell 13:13 Bank / Rotary Leitrim P&R 2 93 13:14 Bank / Rotary 13:19 Kelly Farm / Bradwell 13:25 Leitrim P&R A 3 93 Bank / Rotary 13:54 Leitrim P&R B 13:57 Albion/Leitrim 14:04 Kelly Farm / Bradwell 14:13 Bank / Rotary 93 Leitrim P&R 14:14 Bank / Rotary 14:19 Kelly Farm / Bradwell 14:25 Leitrim P&R A 5 628 **Blair Station** This is a school trip ÉS Louis Riel 15:02 15:09 ÉS Louis Riel 15:20 Blair Station C 6 32 Chapel Hill / P&R 15:29 Blair Station D Jeanne D'Arc / Hwy 174 1B 15:38 15:44 Orleans Station 1B 15:54 Jeanne D'Arc / Innes

90120	2 Weekday	(TG 0)		
Effective	: April 28, 2025	Type: 60		
Routes:	Routes: 161, 162, 165, 668			
12:51	St L North Garage	Trip N°		
	(Sign-on)			
13:01	St L North Garage			
	(L) BELFAST, (L) ST.LAUREN WEST, EXIT CASTLEFRANK,			
	LORD BYNG TO TERRY FOX			
165	Innovation P&R	1		
13:30	Terry Fox Station 4B	}		
13:40	Kanata / Terry Fox			
13:47	Innovation P&R B			
165	Terry Fox Station	2		
13:50	Innovation P&R A			
13:55	Kanata / Terry Fox			
14:05	Terry Fox Station 3B	•		
	LORD BYNG, (R) KANATA, CA KATIMAVIK TO SERVICE BAY			
	OF THE SCHOOL.	ON GOOTH GIBE		
668	Eagleson / Bridge	stone 3		
	This is a school trip			
14:15	Holy Trinity HS			
14:23	Holy Trinity HS			
14:44	Stonehven/Bridlewoo			
15:04	Eagleson / Bridgesto	one		
161	Terry Fox Station	4		
15:19	Hazeldean Mall			
15:29	Eagleson P&R 4A			
15:31	Teron Station			
15:34	Varley/Beaverbrook			
15:46	Huntsville / Kanata			
15:56	Terry Fox Station 3B			
162	Tanger Outlet Mal			
16:00	Terry Fox Station 3C	,		
16:19	Tanger Outlet Mall			
	CONTINUE CAMPEAU TO RO RETURN CAMPEAU TO SCH			
				

Terry Fox Station

6

16:22 Tanger Outlet Mall
16:38 Terry Fox Station 3B
LORD BYNG, (R) KANATA, CASTLEFRANK, (L)
RAMP TO QUEENSWAY EAST, EXIT
ST.LAURENT SOUTH, (R) BELFAST.

17:15 St L North Garage

	3 Weekday e: April 28, 2025 168, 658, 667	(TG 0) Type: 60
13:36	St L North Garage (Sign-on)	Trip N°
13:46	St L North Garage (L) BELFAST, (L) ST. LAUREN TO QUEENSWAY WEST, EXIT (L) KANATA, CASTLEFRANK, SERVICE BAY ON SOUTH SIE SCHOOL.	Γ CASTLEFRANK, (R) KATIMAVIK TO
667	Acceptance / Hope	eside ¹
14:15	Holy Trinity HS	
14:23	Holy Trinity HS	
14:43	Stonehven/Bridlewoo	
14:59	Acceptance / Hopesi HOPE SIDE, (L) RICHMOND, (HUNT CLUB, (R) CEDARVIEW CROSS CASSIDY INTO BELL TOWARDS SERVICE STOP A SCHOOL BUILDING.	R) HUNT CLUB, (L) /, (L) BRUIN, HIGH SCHOOL
658	Grandview / Bord	en ²
15:28	Bell HS - REAR SER	VICE STOP
15:33	Bell HS	
15:41	Bayshore Station A	
16:01	Hastings Lp	
16:08	Grandview / Borden GRANDVIEW, (L) CARLING, (I	P) MOODIE
	QUEENSWAY WEST, EXIT KA KANATA, (L) LORD BYNG TO STATION.	ANATA, (R)
168	Acceptance / Hope	eside 3
16:25	Terry Fox Station 4A	
16:37	Eagleson Station 3A	
16:42	Hazeldean Mall	
16:46	Stonehven/Bridlewoo	od
16:54	Stonehaven/Pinehill	ohovon
16:57 17:01	Grassy Plains / Stone Templeford/Cope	ciiaveii
17:01	Acceptance / Hopesi	de

168	Terry Fox Station	4
17:11	Acceptance / Hopeside	
17:19	Templeford/Cope	
17:23	Grassy Plains / Stonehaven	
17:26	Stonehaven/Pinehill	
17:32	Stonehven/Bridlewood	
17:37	Hazeldean Mall	
17:41	Eagleson Station 4A	
17:53	Terry Fox Station 3B LORD BYNG, (R) KANATA, CASTLEFRANK, (L) RAMP TO QUEENSWAY EAST, EXIT ST.LAURENT SOUTH, (R) BELFAST.	
18:30	St L North Garage	

90120	4 Weekday	(TG 0)
Effective	e: April 28, 2025	Type: 60
Routes:	86, 187, 673, 680	
13:39	St L North Garage	Trip N°
	(Sign-on)	
13:49	St L North Garage (R) BELFAST, (L) TRAINYARE TERMINAL, (R) BUSES ONLY TRANSITWAY, (L) TRANSITW TRANSITWAY SOUTH, (R) RO RIVERSIDE, (L) RIVERSIDE, (BASELINE, (L) MERIVALE, (R) SCHOOL.	ROADWAY TO VAY, (L) DADWAY TO R) HERON,
680	Spratt/Owls Cabin This is a school trip	1
14:18	Merivale/H.S.	
14:30	Merivale HS	
14:34	Merivale/Slack	
14:40	Leikin	
14:48	River/Borbridge	
14:54	Spratt/Owls Cabin CONTINUE SPRATT, (R) LIME ARMSTRONG, STRANDHERD STRANDHERD, (R) LONGFIEL BERRIGAN, (L) 2ND ENTRAN FRONT OF LONGFIELDS D.H	D BRIDGE, LDS, (R) CE TO LOOP IN
673	Fallowfield Station	2
15.15	This is a school trip	
15:15 15:22	L Dvdsn HS L Dvdsn HS	
15:29	Stoneway	
15:49	Fallowfield Station 2/ CONTINUE TRANSITWAY NO WOODROFFE, (L) INTO BASE	PRTH, (L)
187	Amberwood / Prin	ce Of 3
	Wales	
16:10	Baseline Station 1C	
16:24	Grenfell	
16:34	Amberwood / Prince	Of Wales
86 16:43 16:54	Tunney's Station Hunt Club / Antares Hwy 16/Stphn	4

17:50 St L North Garage

17:06	Baseline / Fisher
17:13	Carling / Holland
17:21	Holland / Scott
17:22	Tunney's Station E
	ROADWAY TO SCOTT, (L) SCOTT, (R)
	PARKDALE, (L) RAMP TO QUEENSWAY EAST,
	EXIT ST.LAURENT BLVD., (R) ST.LAURENT, (R)
	BELFAST TO ST.LAURENT DEPOT.

90120	5 Weekday	(TG 0)
Effective	e: April 28, 2025	Type: 60
Routes:	667, 675	
13:46	St L North Garage	Trip N°
13:56	(Sign-on) St L North Garage (L) BELFAST, (L) ST. LAURENT TO QUEENSWAY WEST, EXIT (L) KANATA, CASTLEFRANK, (SERVICE BAY ON SOUTH SID SCHOOL.	CASTLEFRANK, R) KATIMAVIK TO
667	Acceptance / Hope This is a school trip	side 1
14:25	Holy Trinity HS	
14:26	Holy Trinity HS	
14:46	Stonehven/Bridlewoo	d
15:02	Acceptance / Hopesic (R) ACCEPTANCE, (L) HOPE S RICHMOND, (R) HUNT CLUB, (L) BRUIN, CROSS CASSIDY C ROADWAY, (R) ROADWAY TO BEHIND SCHOOL.	SIDE, (L) (L) CEDARVIEW, ONTO SCHOOL
675	Minto Rec Centre	2
	This is a school trip	
15:26	Bell HS - West Entrar	
15:33	Bell HS - REAR SER	VICE STOP
15:48	Kennevale	
15:57	Berrigan	
16:15	Kilmarnck	
16:26 17:14	Minto Rec Centre CAMBRIAN WESTBOUND, (R) (L) STRANDHERD, FALLOWFIE HIGHWAY 416 NORTH, FOLLO QUEENSWAY EAST, EXIT ST.L ST.LAURENT, (R) BELFAST TO St L North Garage	ELD, (R) RAMP TO DW RAMP TO LAURENT, (R)
	c Horar Carago	

90120	6 Weekday	(TG 0)
Effective	e: April 28, 2025	Type: 60
Routes:	12, 665, 667	
13:46	St L North Garage	Trip N°
	(Sign-on)	
13:56	St L North Garage (L) BELFAST, (L) ST. LAUREN TO QUEENSWAY WEST, EXIT (L) KANATA, CASTLEFRANK, SERVICE BAY ON SOUTH SIE SCHOOL.	CASTLEFRANK, (R) KATIMAVIK TO
667	Acceptance / Hope	eside 1
	This is a school trip	
14:25	Holy Trinity HS	
14:26	Holy Trinity HS	
14:46	Stonehven/Bridlewoo	od
15:02	Acceptance / Hopesi	
	(R) ACCEPTANCE, (L) HOPE S RICHMOND, (R) HUNT CLUB, (L) BRUIN, CROSS CASSIDY O ROADWAY, (R) ROADWAY TO BEHIND SCHOOL.	(L) CEDARVIEW, ONTO SCHOOL
665	Stonehven/Bridlew This is a school trip	ood ²
15:19	Bell HS - West Entra	nce
15:24	Bell HS	
15:29	Robertson/Richmond	
15:38	Westcliffe / Robertso	n
15:45	M Hazeldn M	
15:55	Grassy Plains / Stone	ehaven
16:06	Stonehven/Bridlewoo	
	STONEHAVEN, (R) EAGLESO EAST,EXIT PARKDALE, (L) PA SCOTT, (R) TUNNEYS.	
12	Blair Station	3
16:49	Tunney's Station E	
16:54	Pimisi Stn D	
17:01	Lyon Station B	
17:04	Parliament Station A	
17:09		
17:29	Montreal / Marier	
17:32	Montreal/St.L	

18:12 St L North Garage

17:41 Montreal/Blair
17:47 Ogilvie/Mtrl
17:57 Blair Station C
(R) ROADWAY TO BLAIR, (R) BLAIR, (R) RAMP
TO HWY 174 WEST, EXIT ST.LAURENT, (L)
ST.LAURENT, (R) BELFAST.

90120	7 Weekday	(TG 0)
Effective	e: April 28, 2025	Type: 60
Routes:	60, 665, 668	
13:48	St L North Garage	Trip N°
13:58	(Sign-on) St L North Garage (L) BELFAST, (L) ST. LAURENT. TO QUEENSWAY WEST, EXIT (L) KANATA, CASTLEFRANK, (F SERVICE BAY ON SOUTH SIDE SCHOOL.	CASTLEFRANK, R) KATIMAVIK TO
668	Eagleson / Bridgest	one 1
14:27	Holy Trinity HS	
14:28	Holy Trinity HS	
14:49	Stonehven/Bridlewood	İ
15:09	Eagleson / Bridgeston CONTINUE EAGLESON, (L) HO RICHMOND, (R) HUNT CLUB, (L) BRUIN, (R) CASSIDY, (L) ROBELL HIGH SCHOOL, (L) ROAD END OF SCHOOL TO SERVICE ON WEST SIDE OF SCHOOL BY PORTABLES.	PE SIDE, (L) .) CEDARVIEW, ADWAY INTO WAY AT WEST STOP. STOP IS
665	Stonehven/Bridlewo	pod ²
15:28	Bell HS - West Entran	ce
15:33	Bell HS	
15:38	Robertson/Richmond	
15:47	Westcliffe / Robertson	
15:54	M Hazeldn M	
16:04	Grassy Plains / Stone	naven
16:15	Stonehven/Bridlewood STONEHAVEN, (R) EAGLESON EAST, EXIT PARKDALE, (L) PAR SCOTT, (R) TUNNEYS.	, QUEENSWAY
60	Cadence / Eaglesor	3
16:52	Tunney's Station B	
17:01	Lincoln Fields Station	1A
17:13	Bayshore Station B	
17:23	Eagleson P&R 3A	
17:33	Terry Fox Station 3C	
17:39	McCurdy/Castlefrank	

17:40	Castlefrank / Hazeldean	
17:50	Terry Fox / Fernbank	
17:52	Cadence / Eagleson	
60	Terry Fox Station	4
17:58	Cadence / Eagleson	
18:02	Terry Fox / Fernbank	
18:11	Castlefrank / Hazeldean	
18:17	Terry Fox Station 4A	
	LORD BYNG, (R) KANATA, CASTLEFRANK, (L) RAMP TO QUEENSWAY EAST, EXIT ST.LAURENT SOUTH, (R) BELFAST.	
18:47	St L North Garage	

90120	8 Weekday	(TG 0)
Effective	e: April 28, 2025	Type: 60
Routes:	74, 657, 668	
13:49	St L North Garage	Trip N°
	(Sign-on)	
13:59	St L North Garage (L) BELFAST, (L) ST. LAURENT. TO QUEENSWAY WEST, EXIT (L) KANATA, CASTLEFRANK, (F SERVICE BAY ON SOUTH SIDE SCHOOL.	CASTLEFRANK, R) KATIMAVIK TO
668	Eagleson / Bridgest	tone 1
14:28	Holy Trinity HS	
14:29	Holy Trinity HS	
14:50	Stonehven/Bridlewood	t
15:10	Eagleson / Bridgeston (L) BRIDGESTONE, (L) STONEH EAGLESON, (L) HAZELDEAN, (I CASTLEFRANK, (L) ABBEYHILL	HAVEN, (R) L)
	JACKSON SCHOOL.	
657	Acceptance / Hopes	side ²
	Acceptance / Hopes This is a school trip AY Jackson School	side ²
657 15:27 15:34	This is a school trip	side ²
15:27	This is a school trip AY Jackson School	side
15:27 15:34	This is a school trip AY Jackson School AY Jacksn HS	an
15:27 15:34 15:39	This is a school trip AY Jackson School AY Jacksn HS Castlefrank / Glamorg	an en
15:27 15:34 15:39 15:42	This is a school trip AY Jackson School AY Jacksn HS Castlefrank / Glamorg Eagleson / Stonehave Stonehven/Bridlewood Bridgestone / Foxhall	an en
15:27 15:34 15:39 15:42 15:43	This is a school trip AY Jackson School AY Jacksn HS Castlefrank / Glamorg Eagleson / Stonehave Stonehven/Bridlewood	en en HUNT CLUB, (L) NORTH, KDALE, (L)
15:27 15:34 15:39 15:42 15:43 15:54	This is a school trip AY Jackson School AY Jacksn HS Castlefrank / Glamorg Eagleson / Stonehave Stonehven/Bridlewood Bridgestone / Foxhall Acceptance / Hopesid HOPE SIDE, (L) RICHMOND, (R CEDARVIEW, (L) RAMP TO 416 FOLLOW 417 EAST, EXIT PARK PARKDALE, (L) SCOTT, (R) INTO	en en HUNT CLUB, (L) NORTH, KDALE, (L)
15:27 15:34 15:39 15:42 15:43 15:54 16:01	This is a school trip AY Jackson School AY Jacksn HS Castlefrank / Glamorg Eagleson / Stonehave Stonehven/Bridlewood Bridgestone / Foxhall Acceptance / Hopesid HOPE SIDE, (L) RICHMOND, (R CEDARVIEW, (L) RAMP TO 416 FOLLOW 417 EAST, EXIT PARK PARKDALE, (L) SCOTT, (R) INTO STATION. Limebank Station Tunney's Station F	an en d e) HUNT CLUB, (L) NORTH, (DALE, (L) O TUNNEYS
15:27 15:34 15:39 15:42 15:43 15:54 16:01 74 16:39 16:47	This is a school trip AY Jackson School AY Jacksn HS Castlefrank / Glamorg Eagleson / Stonehave Stonehven/Bridlewood Bridgestone / Foxhall Acceptance / Hopesid HOPE SIDE, (L) RICHMOND, (R CEDARVIEW, (L) RAMP TO 416 FOLLOW 417 EAST, EXIT PARK PARKDALE, (L) SCOTT, (R) INTO STATION. Limebank Station Tunney's Station F Westboro A	an en d e) HUNT CLUB, (L) NORTH, (DALE, (L) D TUNNEYS
15:27 15:34 15:39 15:42 15:43 15:54 16:01 74 16:39 16:47 16:54	This is a school trip AY Jackson School AY Jacksn HS Castlefrank / Glamorg Eagleson / Stonehave Stonehven/Bridlewood Bridgestone / Foxhall Acceptance / Hopesid HOPE SIDE, (L) RICHMOND, (R CEDARVIEW, (L) RAMP TO 416 FOLLOW 417 EAST, EXIT PARK PARKDALE, (L) SCOTT, (R) INTO STATION. Limebank Station Tunney's Station F Westboro A Lincoln Fields Station	an en d e) HUNT CLUB, (L) NORTH, (DALE, (L) D TUNNEYS
15:27 15:34 15:39 15:42 15:43 15:54 16:01 74 16:39 16:47 16:54 16:56	This is a school trip AY Jackson School AY Jacksn HS Castlefrank / Glamorg Eagleson / Stonehave Stonehven/Bridlewood Bridgestone / Foxhall Acceptance / Hopesid HOPE SIDE, (L) RICHMOND, (R CEDARVIEW, (L) RAMP TO 416 FOLLOW 417 EAST, EXIT PARK PARKDALE, (L) SCOTT, (R) INTO STATION. Limebank Station Tunney's Station F Westboro A Lincoln Fields Station Queensway Stn 1A	an en d e) HUNT CLUB, (L) NORTH, (DALE, (L) D TUNNEYS
15:27 15:34 15:39 15:42 15:43 15:54 16:01 74 16:39 16:47 16:54	This is a school trip AY Jackson School AY Jacksn HS Castlefrank / Glamorg Eagleson / Stonehave Stonehven/Bridlewood Bridgestone / Foxhall Acceptance / Hopesid HOPE SIDE, (L) RICHMOND, (R CEDARVIEW, (L) RAMP TO 416 FOLLOW 417 EAST, EXIT PARK PARKDALE, (L) SCOTT, (R) INTO STATION. Limebank Station Tunney's Station F Westboro A Lincoln Fields Station	an en d e) HUNT CLUB, (L) NORTH, KDALE, (L) D TUNNEYS 3

17:26 Nepean Woods 1A 17:29 Riverview Park & Ride 1A 17:35 Limebank Station C

CONTINUE ROADWAY, (L) LIMEBANK,
RIVERSIDE, (R) HUNT CLUB, (R) BUSES ONLY
ROADWAY TO TRANSITWAY NORTH, (R)
TRANSITWAY EAST, (R) ROADWAY TO
TERMINAL, (L) TERMINAL, (L) TRAIN YARDS,
(R) BELFAST TO DEPOT.

18:12 St L North Garage

		ı
90120	9 Weekday	(TG 0)
Effective	e: April 28, 2025	Type: 60
Routes:	17, 32, 674	
13:55	St L North Garage	Trip N°
	(Sign-on)	
14:05	St L North Garage	
	(L) BELFAST, (L) ST.LAURENT WEST, EXIT TERRY FOX, (R)	
	KANATA TO SCHOOL.	. ,
674	Innovation P&R	1
	This is a school trip	
14:38	All Saints HS	
14:43	All Saints HS	
14:48	S Leac Sch	
15:02	Klondike / March	
15:12	Innovation P&R B	
	(R) QUEEN TO PARLIAMENT : BELOW FOR LAYUP LOCATION	
17	Wateridge	2
16:00	Parliament Station A	
16:02	Rideau C. E B	
16:12	Rideau / Charlotte	
16:20	Montreal/St.L	
16:25	Montreal/Borthwick	
16:31	Wateridge	
	(L) MONTREAL ROAD, (R) BLA TO GLOUCESTER CENTRE, (I	
	ROADWAY, (R) ROADWAY TO	•
	PLATFORM.	
32	Chapel Hill / P&R	3
17:00	Blair Station D	
17:09	Jeanne D'Arc / Hwy	174 1B
17:15	Orleans Station 1B	
17:25	Jeanne D'Arc / Innes	les Dieve
17:35	Changl Hill / D&B B	ier Bieue
17:44	Chapel Hill / P&R B (R) BRIAN COBURN, (R) NAVA	N. (L)
	BLACKBURN BYPASS, INNES	
18:08	(L) BELFAST. St L North Garage	
10.00	ot E Horai Galage	

		1	

90121	0 Weekday	(TG 0)
Effective	e: April 28, 2025	Type: 60
Routes:	61, 162, 674	
13:55	St L North Garage	Trip N°
	(Sign-on)	
14:05	St L North Garage	
	(L) BELFAST, (L) ST.LAURENT WEST, EXIT TERRY FOX, (R)	
	KANATA TO SCHOOL.	
674	Innovation P&R	1
	This is a school trip	
14:38	All Saints HS	
14:43	All Saints HS	
14:48	S Leac Sch	
15:02	Klondike / March	
15:12	Innovation P&R B)) TEDDY FOY (D)
	ROADWAY TO TERRY FOX, (F MARCH, (R) CAMPEAU TO TE	
162	CARDELREC - Gou	ılbourn ²
	This is a school trip	
15:32	Teron Station	
15:41	Terry Fox Station 3C	
15:53	Canadian Tire Centre	•
16:11	CARDELREC - Gould	
	CONTINUE SHEA TO SERVICE SOUTH OF COMPLEX ENTRA	
61	Tunney's Station	3
17:05	CARDELREC - Gould	oourn
17:37	Terry Fox Station 4A	Joann
17:41	Kanata TC	
17:55	Bayshore Station A	
18:05	Pinecrest B	
18:14	Lincoln Fields Station	2A
18:20	Tunney's Station C	
	ROADWAY TO SCOTT, (L) SCOPARKDALE, (L) RAMP TO QUE	
	EXIT ST.LAURENT BLVD., (R)	ST.LAURENT, (R)
10.40	BELFAST TO ST.LAURENT DE	POT.
18:42	St L North Garage	

	1	

	1 Weekday e: April 28, 2025 11, 109, 158, 674	(TG 0) Type: 60
13:55	St L North Garage	Trip N°
14:05	(Sign-on) St L North Garage (L) BELFAST, (L) ST.LAURENT WEST, EXIT TERRY FOX, (R) KANATA TO SCHOOL.	
674	Innovation P&R This is a school trip	1
14:38	All Saints HS	
14:43	All Saints HS	
14:48	S Leac Sch	
15:02	Klondike / March	
15:12	Innovation P&R B	
109 15:25 16:29	Extra End NOTE: Contact Control with leaving depot, and when cor assigned trips. Extra Start Extra End	•
16:29	Extra End	Relief
158 17:05 17:14	Bayshore Station NRC/RNC Bayshore Station B	3
11	Laurier Station	4
17:19	Bayshore Station A	
17:30	Lincoln Mall	
17:36	Lincoln Fields Station	3B
17:37	Lincoln Heights S/C	
17:46 18:01	Richmond/Golden Tunney's Station E	
18:12	Bayview Stn	
18:29	Parliament Station A	
18:41	Laurier Station	

(R) LAURIER, (R) NICHOLAS, (L) RAMP TO NICHOLAS SOUTH, (L) NICHOLAS SOUTHBOUND, FOLLOW RAMP TO QUEENSWAY EAST, EXIT ST.LAURENT, (R) ST.LAURENT, (R) BELFAST TO ST.LAURENT DEPOT.

19:01 St L North Garage



	2 Weekday	(TG 0)	
Effective: April 28, 2025 Type: 60			
Routes: 5	5, 609		
14:02	St L North Garage	Trip N°	
	(Sign-on)		
14:12	St L North Garage		
	(L) BELFAST, (R) ST LAUREI ELMVALE STATION.	NT, (R) INTO	
5	Springfield/Maple This is a school trip	Lane ¹	
14:23	Elmvale		
14:29	Hospital main stop		
14:37	St.Paul University		
14:42	Elgin / Gladstone		
14:51	Rideau C. E B		
14:57	Laurier Station		
15:22	Springfield/Maple La		
	MAPLELANE, (DROP OFF PARALONG MAPLE LANE AND A		
	ACACIA, (R) BEECHWOOD,	ST.PATRICK, (L)	
	COBOURG, (R) OLD ST.PAT SCHOOL.	RICK TO LASALLE	
609	Elmvale	2	
	This is a school trip		
15:35	ÉS LaSalle		
15:42	ÉS LaSalle		
15:57	Hurdman Station B		
16:14	Elmvale (L) ST.LAURENT, (L) BELFAS	ST.	
16:28	St L North Garage		
10.20	or E North Garage		



901213 Weekday (TG 0) Effective: April 28, 2025 Type: 60 Routes: 63, 87, 610 14:13 St L North Garage Trip N° (Sign-on) St L North Garage 14:23 (R) BELFAST, (L) TRAINYARDS DRIVE, (R) TERMINAL, (R) BUSES ONLY ROADWAY TO TRANSITWAY, (L) TRANSITWAY, (L) TRANSITWAY SOUTH, (L) BUS ROADWAY AT BILLINGS BRIDGE STN, (L) ROADWAY TO (L) DATA CENTRE RD, (R) HERON, (L) PRINCE OF WALES, (R) MEADOWLANDS, (R) FISHER TO ST. PIUS. **Baseline Station** 610 This is a school trip 14:45 St-Pius HS 14:52 St-Pius HS 15:13 Merivale/Viewmount 15:25 Baseline Station 2B 2 87 **Tunney's Station** 15:29 Baseline Station 2A 15:45 Carlingwood Tunney's Station C 16:00 3 63 **Innovation P&R** 16:02 Tunney's Station B 16:11 Lincoln Fields Station 1A 16:21 Bayshore Station B Teron Station 16:31 16:43 Innovation P&R A 16:50 Maxwell Bridge/ March Road Innovation P&R B 17:04 63 **Tunney's Station** 17:11 Innovation P&R A 17:16 Maxwell Bridge/ March Road Innovation P&R B 17:25 17:29 Legget/Terry Fox Eagleson Park & Ride 2A 17:44 18:03 Lincoln Fields Station 2A

18:15

Tunney's Station E

ROADWAY TO SCOTT, (L) SCOTT, (R)
PARKDALE, (L) RAMP TO QUEENSWAY EAST,
EXIT ST.LAURENT BLVD., (R) ST.LAURENT, (R)
BELFAST TO ST.LAURENT DEPOT.

1

18:37 St L North Garage

			ı	47.00	\ A / !!!
	90121	4 Weekday (TG 0)		17:28	Walkle
		E: April 28, 2025 Type: 60		17:34	Heron
_	Routes: (5, 41, 647		17:43	Billings
	14:15	St L North Garage Trip	N°	41	St Lau
		(Sign-on)		17:57	Billings
	14:25	St L North Garage		18:09	Heron
		(L) BELFAST, (L) ST.LAURENT, (R) RAMP TO HIGHWAY 417 WEST, EXIT NICHOLAS, (L)		18:10	1830 V
		LAURIER, (R) ELGIN, (R) MACKENZIE KING		18:22	Elmval
		BRIDGE TO ROUTE.		18:27	St.Lau
	5	Elmvale	1	18:33	St Laur
	14:40	Laurier Station			CONTINUI RAMP TO
	14:45	Rideau C. W A			BELFAST.
	14:55	Elgin / Gladstone		18:44	St L No
	15:01	St.Paul University			
	15:10	Hospital main stop			
	15:16	Elmvale			
		(R) ST.LAURENT, (R) WALKLEY, (R) HALIFAX, (L) CANTERBURY, (L) 2ND ENTRANCE INTO			
		SCHOOL TO FRONT OF CANTERBURY HIGH			
		SCHOOL.			
	647	Hurdman Station	2		
	45.07	This is a school trip			
	15:27	Canterbury HS			
	15:34	Canterbury HS			
	15:49	Billings Bridge Stn 2A			
	15:55	Hurdman Station A TRANSITWAY SOUTH, (R) ROADWAY TO			
		LOWER LEVEL OF BILLINGS BRIDGE STATION,			
		(R) TO LAY UP AREA.			
	41	St Laurent Station	3		
	16:12	Billings Bridge Station 4B			
	16:25	Heron / Alta Vista			
	16:27	1830 Walkley (east of Heron)			
	16:38	Elmvale			
	16:43	St.Laurent/Belfast			
	16:49	St Laurent Station B			
	41	Billings Bridge Station	4		
	16:58	St Laurent Station A			
	17:08	St.Laurent/Belfast			
	4 - 4 -	- · · · · · · · · · · · · · · · · · · ·			

17:17 Elmvale

17:28 17:34 17:43	Walkley / Ryder Heron / Baycrest Billings Bridge Station 3B
41	St Laurent Station
17:57	Billings Bridge Station 4B
18:09	Heron / Alta Vista
18:10	1830 Walkley (east of Heron)
18:22	Elmvale
18:27	St.Laurent/Belfast
18:33	St Laurent Station B
	CONTINUE ROADWAY TO LOWER LEVEL, (L) RAMP TO ST LAURENT, (L) ST LAURENT, (R)
18:44	BELFAST. St L North Garage

		(70.0)
	5 Weekday	(TG 0)
		e: 60
	13, 90, 698	
14:16	St L North Garage	Trip N°
4400	(Sign-on)	
14:26	St L North Garage (R) BELFAST, (L) TRAINYARDS DRIVE TERMINAL, (L) ALTA VISTA, (L) HERO	
	INTO ST.PATS BUS LOOP.	Ν, (ΙΝ)
698	Blohm / Forestglade	1
	This is a school trip	
14:44	St-Pat. HS	
14:49	St-Pat. HS	
14:58	Greenboro Station B	
15:12	Hunt Club / Lorry Greenber	rg
15:18	Lorry Greenbrg/Conroy	
15:27	Blohm / Forestglade	
	CONTINUE BLOHM, (R) HUNT CLUB, (CONROY, (R) LORRY GREENBERG.	R)
43	Greenboro Station	2
15:40	Lorry Greenbrg/Conroy	
15:45	Johnston / Conroy	
15:50	Tapiola / Johnston	
16:01	Greenboro Station A	
90	Hurdman Station	3
16:08	Greenboro Station B	
16:11	South Keys Station E	
16:19	Uplands/Hunt Club	
16:44	Billings Bridge Station 2A	
16:48	Hurdman Station B	
90	Greenboro Station	4
16:56	Hurdman Station D	
17:06	Billings Bridge Station 1A	
17:25	Uplands/Riverside	
17:35	Uplands/Hunt Club	
17:44	South Keys Station A	
17:48	Greenboro Station C	

Hurdman Station

18:10	Greenboro Station B
18:13	South Keys Station E
18:20	Uplands/Hunt Club
18:43	Billings Bridge Station 2A
18:47	Hurdman Station B TRANSITWAY EAST, (R) 1ST ROADWAY, (L) TERMINAL, (L) TRAINYARDS ROAD, (R) BELFAST TO ST.LAURENT DEPOT.
19:06	St L North Garage

901210	6 Weekday	(TG 0)
Effective	: April 28, 2025	Type: 60
Routes: 5	5, 63, 646	
14:17 14:27	St L North Garage (Sign-on) St L North Garage	Trip N°
	(R) BELFAST, (L) TREMBLAY, (PARKWAY, FOLLOW RAMP TO WEST, EXIT MANN AVENUE, (FSCHEDULE.	QUEENSWAY
5	Elmvale This is a school trip	1
14:38	Lees Station A	
14:51	Hospital main stop	
15:05	Elmvale	
	(R) ST.LAURENT, (R) WALKLEY (L) CANTERBURY, (L) 2ND ENT SCHOOL TO FRONT OF CANTI SCHOOL.	TRANCE INTO
646	Terry Fox Station This is a school trip	2
15:27	Canterbury HS	
15:34	Canterbury HS	
15:46	Billings Bridge Stn 3A	
16:00	Merivale/Baseline	
16:10	Algonquin Main entrai	nce
16:13	Baseline 2A	
16:22	Baseline \ Sandcastle	
16:30	Robertson/Moodie	
16:37	M Hazeldn M	
16:47	Terry Fox / Maple Gro	ove N/B
16:58	Terry Fox Station 3B LORD BYNG, (R) KANATA, CAS	STI EEDANIZ
	QUEENSWAY EAST, EXIT EAG	
	EAGLESON, MARCH ROAD, (L) INTO INNOVATION STATION.) TERRY FOX, (L)
63	Tunney's Station	3
17:25	Innovation P&R A	
17:30	Maxwell Bridge/ Marc	h Road
17:39	Innovation P&R B	
17:43	Legget/Terry Fox	
17:57	Eagleson Park & Ride	e 2A
	•	

18:16	Lincoln Fields Station 2A		1
18:28	Tunney's Station E		
	ROADWAY TO SCOTT, (L) SCOTT, (R)		
	PARKDALE, (L) RAMP TO QUEENSWAY EAST,		
	EXIT ST.LAURENT BLVD., (R) ST.LAURENT, (R) BELFAST TO ST.LAURENT DEPOT.		
40.50			
18:50	St L North Garage		



90121	8 Weekday	(TG 0)
Effective	e: April 28, 2025	Type: 60
Routes:	20, 609	
14:25	St L North Garage	Trip N
	(Sign-on)	
14:35	St L North Garage	
	(L) BELFAST, (L) ST LAURE ROADWAY, (R) RAMP TO L LAURENT TERMINAL.	
 20	Rideau C. W	
14:41	St Laurent Station	D
14:57	Montfort Hospital	
15:00	Brittany	
15:06	Alfred / Mtl	
15:11	White Fathers	
15:18	Beechwood / Crich	ton
15:29	Rideau C. W A	
	RIDEAU, (L) ELGIN, (L) PLA COBOURG, (L) OLD ST. PA	
609	Elmvale This is a school trip	2
15:42	ÉS LaSalle	
15:49	ÉS LaSalle	
16:04	Hurdman Station B	;
16:21	Elmvale (L) ST.LAURENT, (L) BELFA	AST.
16:35	St L North Garage	

		1	

90121	9 Weekday (TG 0)			
Effective: April 28, 2025 Type: 60				
Routes:	17, 237, 602, 633			
14:30	St L North Garage Trip	N°		
	(Sign-on)			
14:40	St L North Garage (L) BELFAST, (L) ST.LAURENT, (R) OGILVIE, (R) 1ST JASMINE TO LESTER B. PEARSON SCHOOL.			
633	St Laurent Station This is a school trip	1		
14:57	L B Pearsn HS			
15:04	L B Pearsn HS			
15:14	Charlton / Matheson			
15:14	St Laurent Station B			
10.02	CONTINUE ROADWAY TO LOWER LEVEL, (L) RAMP TO ST LAURENT, (L) ST LAURENT, (R) TREMBLAY, (R) VANIER PKWY, (R) RAMP TO QUEENSWAY WEST, EXIT VANIER PARKWAY, (R) VANIER PKWY, (L) MONTREAL ROAD, RIDEAU, (R) COBOURG, (L) OLD ST. PATRICK.			
602	Rideau C. W This is a school trip	2		
15:54	ÉS LaSalle			
16:01	ÉS LaSalle			
16:13	Rideau C. W A			
	RIDEAU, WELLINGTON, (L) BANK, (R) LAURIER, (R) KENT TO LAY UP FAR SIDE SLATER. (R) QUEEN TO PARLIAMENT STATION. SEE			
	BELOW FOR LAYUP LOCATION			
17	Wateridge	3		
16:29	Parliament Station A			
16:31	Rideau C. E B			
16:41	Rideau / Charlotte			
16:49	Montreal/St.L			
16:54	Montreal/Borthwick			
17:00	Wateridge (L) MONTREAL ROAD, (R) BLAIR, (R) ROADWAY TO GLOUCESTER CENTRE, (L) BUSES ONLY ROADWAY, (R) ROADWAY TO LOCAL PLATFORM.			
237	Orleans Station	4		

17:22 Blair Station B

17:35 Jeanne D'Arc / Hwy 174 1A
17:53 Orleans Station 1A
CONTINUE ROADWAY TO (R) ON PLACE D
ORLEANS DRIVE, (L) CHAMPLAIN, FOLLOW
RAMP TO HIGHWAY 174 WEST, EXIT
ST.LAURENT SOUTH, (R) BELFAST TO DEPOT.

18:15 St L North Garage

	0 Weekday e: April 28, 2025 36, 237, 619	(TG 0) Type: 60
14:33	St L North Garage	Trip N°
14:43	(Sign-on) St L North Garage (L) BELFAST, (R) ST.LAUREN AGAIN ON INNES, (L) BEARE SCHOOL PROPERTY AT TRA THROUGH PARKING LOT. (F STUDENTS ALONG NORTH-I SCHOOL)	BROOK, (R) INTO AFFIC LIGHTS, (L) PICK UP
619	Blair Station This is a school trip	1
15:02 15:09 15:18 15:29	ÉS Louis Riel ÉS Louis Riel Ogilvie/Mtrl Blair Station C	
237 15:32 15:45 16:03	Orleans Station Blair Station B Jeanne D'Arc / Hwy Orleans Station 1A (R) PLACE D ORLEANS DRIV FOLLOW RAMP TO HIGHWA BLAIR, CONTINUE ROADWA GLOUCESTER CENTRE, (L) I BLAIR STATION.	'E, (L) CHAMPLAIN, IY 174 WEST, EXIT Y INTO
237 16:27 16:40 16:58	Orleans Station Blair Station B Jeanne D'Arc / Hwy Orleans Station 1A	174 1A
36 17:03 17:09 17:19 17:25 17:28	Frank Bender Loo Orleans Station 1B Tenth Line/Charlema Charlemagne / Bottr Jeanne D'Arc / DesÉ Frank Bender Loop	agne iel
36 17:29 17:32	Orleans Station Frank Bender Loop Jeanne D'Arc / DesÉ	5 Epinettes

- 17:38 Charlemagne / Bottriel
 17:48 Tenth Line/Charlemagne
 18:03 Orleans Station 2C
 - CONTINUE ROADWAY TO (R) ON PLACE D ORLEANS DRIVE, (L) CHAMPLAIN, FOLLOW RAMP TO HIGHWAY 174 WEST, QUEENSWAY, EXIT ST.LAURENT SOUTH, (R) BELFAST TO DEPOT.
- 18:25 St L North Garage

	11 Weekday e: April 28, 2025 38, 39, 628	(TG 0) Type: 60
14:33	St L North Garage	Trip N°
14:43	(Sign-on) St L North Garage (L) BELFAST, (R) ST.LAUREN AGAIN ON INNES, (L) BEARB SCHOOL PROPERTY AT TRA FOLLOW ROADWAY TO LOC SCHOOL. (PICK UP IN LOOP SCHOOL AND EXIT VIA TRAF	ROOK, (R) INTO AFFIC LIGHTS, OP IN FRONT OF P IN FRONT OF
628	Blair Station	1
	This is a school trip	
15:02	ÉS Louis Riel	
15:09	ÉS Louis Riel	
15:20	Blair Station C	
39	Trim Park and Rid	e 2
15:32	Blair Station D	
15:43	Orleans Station 1B	
15:48	Trim Park & Ride 1A	•
15:52	Taylor Creek/St. Jos	•
15:55	Trim Park and Ride	1A
39	Blair Station	3
16:13	Trim Park & Ride 2A	
16:20	Orleans Station 2C	
16:23	Orleans Park & Ride	• 4A
16:35	Blair Station C	
38	Trim Park & Ride	4
16:45	Blair Station B	
16:58	Jeanne D'Arc / Hwy	
17:10	Jeanne D'Arc / Tenth	
17:20	Trim Park & Ride 1A	\
38	Blair Station	5
17:25		
17:35		n Line
17:40		
17:49	•	174 2A
18:01	Blair Station C	

(R) ROADWAY TO BLAIR, (R) BLAIR, (R) RAMP TO HWY 174 WEST, EXIT ST.LAURENT, (L) ST.LAURENT, (R) BELFAST.

18:16 St L North Garage

90122 Effective Routes:	e: April 28, 2025	(TG 0) Type: 60
14:33	St L North Garage	Trip N°
14:43	(Sign-on) St L North Garage (L) BELFAST, (R) ST.LAUREN AGAIN ON INNES, (L) BEARE SCHOOL PROPERTY AT TRA FOLLOW ROADWAY TO LOC SCHOOL. (PICK UP IN LOOF SCHOOL AND EXIT VIA TRA	BROOK, (R) INTO AFFIC LIGHTS, DP IN FRONT OF P IN FRONT OF
628	Blair Station This is a school trip	1
15:02	ÉS Louis Riel	
15:09	ÉS Louis Riel	
15:20	Blair Station C	
26	Cyrville / Maxime	2
15:30 15:43	Blair Station I Cyrville / Maxime	
26	Blair Station	
15:43	Cyrville / Maxime	Ç
15:49	Blair Station C	
26	Cyrville / Maxime	4
16:00	Blair Station I	
16:13	Cyrville / Maxime	
26	Blair Station	5
16:13	Cyrville / Maxime	
16:19	Blair Station C	
26	Cyrville / Maxime	6
16:30 16:43	Blair Station I Cyrville / Maxime	
26	Blair Station	7
16:43 16:49	Cyrville / Maxime Blair Station C	
		8
26 17:00	Cyrville / Maxime Blair Station I	0
17.00	Dian Gladon i	

17:13	Cyrville / Maxime	
26 17:13 17:19	Blair Station Cyrville / Maxime Blair Station C	Ć
26 17:30 17:42	Cyrville / Maxime Blair Station I Cyrville / Maxime	10
26 17:42 17:48	Blair Station Cyrville / Maxime Blair Station C	1
26 18:00 18:12	Cyrville / Maxime Blair Station I Cyrville / Maxime	12
26 18:12 18:18 18:33	Blair Station Cyrville / Maxime Blair Station C (R) ROADWAY TO BLAIR, (R) BLAIR, (R) RAMP TO HWY 174 WEST, EXIT ST.LAURENT, (L) ST.LAURENT, (R) BELFAST. St L North Garage	1;

90122 Effective Routes: 8 14:33	e: April 28, 2025	NT, (L) INNES, (L)	De: 60 17:42 17:42 17:45 17:56 INES, (L)		Museum of History T. de la Chaud. Pimisi Stn B Preston / Carling C (L) CARLING, (L) BOOTH TO LAY U MINUTES BEFORE START OF NEX CONTINUE BOOTH, (L) NORMAN, (ROCHESTER, (R) CARLING, (R) PE SCHEDULE.
641	SCHOOL PROPERTY AT TR FOLLOW ROADWAY TO LO SCHOOL. (PICK UP IN LOO SCHOOL AND EXIT VIA TRA Renaud/Compass This is a school trip	AFFIC LIGHTS, OP IN FRONT OF P IN FRONT OF AFFIC LIGHTS)	1	8 18:18 18:24 18:26 18:31	Museum of History Preston / Carling D Pimisi Stn A T. de la Chaud. Museum of History
15:02 15:09 15:18 15:30 15:37	ÉS Louis Riel ÉS Louis Riel Innes / Orleans Saddleridge / Rena Renaud/Compass	ud		8 18:33 18:39 18:44 18:53	Preston / Carling Museum of History T. de la Chaud. Pimisi Stn B Preston / Carling C
8 16:16 16:23 16:27 16:33	Museum of Histor Preston / Carling D Pimisi Stn A T. de la Chaud. Museum of History	ry	2	19:15	(L) CARLING, (L) BRONSON, (R) IMPERIAL/CHAMBERLAIN, ISABEL RAMP TO QUEENSWAY EAST, EX ST.LAURENT, (R) ST.LAURENT, (R (R) INTO DEPOT. St L North Garage
8 16:35 16:42 16:47 16:56	Preston / Carling Museum of History T. de la Chaud. Pimisi Stn B Preston / Carling C (L) CARLING, (L) BOOTH TO MINUTES BEFORE START (CONTINUE BOOTH, (L) NOF ROCHESTER, (R) CARLING SCHEDULE.	OF NEXT TRIP, RMAN, (L)	3		
8 17:16 17:23 17:27 17:33 8	Museum of Histor Preston / Carling D Pimisi Stn A T. de la Chaud. Museum of History Preston / Carling	ry	5		

17:35 17:42 17:47 17:56	Museum of History T. de la Chaud. Pimisi Stn B Preston / Carling C (L) CARLING, (L) BOOTH TO LAY UP AREA, 3 MINUTES BEFORE START OF NEXT TRIP, CONTINUE BOOTH, (L) NORMAN, (L) ROCHESTER, (R) CARLING, (R) PRESTON TO	
	SCHEDULE.	
8	Museum of History	
18:18	Preston / Carling D	
18:24	Pimisi Stn A T. de la Chaud.	
18:26 18:31	Museum of History	
10.31	Museum of History	
8	Preston / Carling	7
18:33	Museum of History	
18:39	T. de la Chaud.	
	i. dc la Olladd.	
18:44	Pimisi Stn B	
18:44 18:53	Pimisi Stn B Preston / Carling C (L) CARLING, (L) BRONSON, (R) IMPERIAL/CHAMBERLAIN, ISABELLA, FOLLOW RAMP TO QUEENSWAY EAST, EXIT ST.LAURENT, (R) ST.LAURENT, (R) BELFAST,	
. •	Pimisi Stn B Preston / Carling C (L) CARLING, (L) BRONSON, (R) IMPERIAL/CHAMBERLAIN, ISABELLA, FOLLOW RAMP TO QUEENSWAY EAST, EXIT	

Routes: 275, 671 14:35 St L North Garage (Sign-on) 14:45 St L North Garage	
14:35 St L North Garage Trip N (Sign-on)	
(Sign-on)	
, - ,	۷°
14:45 St L North Garage	
(R) BELFAST, (L) TRAINYARDS, (R) TERMINAL,(R) BUSES ONLY ROADWAY TO TRANSITWAY,	
(L) TRANSITWAY TO HURDMAN STATION, (L)	
SOUTH TRANSITWAY TO SOUTH KEYS, CONTINUE RAMP TO HUNT CLUB W/B, (L)	
CEDARVIEW, (L) JOCKVALE, (L) FABLE TO	
JOHN McRAE. PLEASE LAYUP IN THE BUS BAY BESIDE THE FOOTBALL FIELD.	
671 Perseus	1
This is a school trip	
15:38 John McC S	
15:46 John McC S	
16:00 Barrhaven Ctr 1A	
16:11 Kilmarnck	
16:21 Minto Rec Centre	
16:31 Perseus	
CONTINUE PERSEUS, RIVER RUN, (R) RIVER MIST, (R) CAMBRIAN, (R) BORRISOKANE , (L)	
STRANDHERD, (R) RAMP TO 416 NORTH, 417	
EAST, EXIT PARKDALE, (L) PARKDALE, (L) SCOTT, (R) INTO TUNNEY'S PASTURE	
STATION.	
275 Perseus	2
17:22 Tunney's Station G	
17:57 Fallowfield Station 1A	
18:02 Strandherd P&R 1A	
18:04 Market Place 1A	
18:05 Barrhaven Ctr 1A	
18:13 Golflinks / Longfields	
18:16 Kilbirnie / Cambrian	
18:23 Perseus CONTINUE PERSEUS, RIVER RUN, (R) RIVER	
MIST, (L) CAMBRIAN, (L) LONGFIELDS, (L)	
JOCKVALE, (R) ROADWAY TO BARRHAVEN CTR CONTINUE TRANSITWAY NORTH, (L)	
WOODROFFE, (R) RAMP TO QUEENSWAY	
EAST, EXIT ST. LAURENT, (R) ST.LAURENT, (R) BELFAST TO ST.LAURENT DEPOT.	

90122	5 Weekday	(TG 0)
Effective	e: April 28, 2025	Type: 60
Routes:	12, 15, 35	
14:49	St L North Garage	Trip N°
	(Sign-on)	
14:59	St L North Garage	
	(L) BELFAST, (L) ST.LAURENT, 2ND ENTRANCE INTO COLON	
	SCHOOL.	
35	Harvest Valley /	1
	Lakeridge	
	This is a school trip	
15:17	Colonel By HS	
15:36	Blair Station D	
15:48	Jeanne D'Arc / Hwy 1	74 1B
15:51	Orleans Station 1B	
16:00	Tenth Line/Charlemag	gne
16:07	Charlemagne / Bottrie	el
16:22	Harvest Valley / Lake	ridge
35	Blair Station	2
16:35	Sweet Valley / Tenth	Line
16:39	Harvest Valley / Lake	ridge
16:50	Charlemagne / Bottrie	·I
16:55	Tenth Line/Charlema	gne
17:03	Orleans Station 2C	
17:06	Orleans Park & Ride	
17:08	Jeanne D'Arc / Hwy 1	74 2A
17:18	Blair Station C	
17:18	Blair Station C	Relief
15	Parliament Station	3
17:25	Blair Station A	
17:26	Blair Station I	
17:33		
17:41	Montreal/St.L	
17:54		
17:58	_	
18:05	Parliament Station B	(D) ALDEDT (D)
	CONTINUE QUEEN, (L) BANK, KENT TO LAYUP	(K) ALBEKI, (K)

(R) QUEEN TO PARLIAMENT STATION. SEE BELOW FOR LAYUP LOCATION 15 **Blair Station** 18:14 Parliament Station A 18:19 Rideau C. E B Montreal / Marier 18:26 18:36 Montreal/St.L 18:42 La Cité C. 18:49 Blair Station C 12 **Parliament Station** 5 19:08 Blair Station I 19:17 Ogilvie/Mtrl 19:20 Montreal/Blair 19:26 Montreal/St.L 19:35 Rideau / Charlotte 19:41 Rideau C. W A 19:46 Parliament Station B QUEEN, (L) BANK, (L) SLATER, (R) O'CONNOR, (L) ISABELLA, FOLLOW RAMP TO QUEENSWAY EAST, EXIT ST.LAURENT SOUTH, (R) BELFAST. 20:07 St L North Garage

	e: April 28, 2025	(TG 0) Type: 60
Routes:	14, 630	
14:54 15:04	St L North Garage (Sign-on) St L North Garage (L) BELFAST, (L) ST.LAURE 2ND ENTRANCE INTO COL SCHOOL.	
630	Millennium Prk This is a school trip	1
15:22 15:29 15:33 15:39 15:48 15:56 16:16	Colonel By HS Colonel By HS Gloucster HS Blair Station D Jeanne D'Arc / Hwy Jeanne D'Arc / Inne Millennium Prk 1A MILLENNIUM, (R) TRIM, (L FOLLOW ST. LAURENT EX ST. LAURENT, (R) BUSES O ST. LAURENT STATION.) 9S) HIGHWAY 174, IT, LEMIEUX, (L)
14 16:45 17:02 17:14 17:24 17:35 17:47	Tunney's Station St Laurent Station N River/McArthur Rideau C. W A Gladstone / Bank Parkdale/Wllngtn Tunney's Station E	
14 17:51 17:56 18:10 18:22 18:32 18:45	St Laurent Station Tunney's Station E Parkdale/Wllngtn Gladstone / Bank Rideau C. E B N River/McArthur St Laurent Station CONTINUE ROADWAY TO RAMP TO ST LAURENT, (L' BELFAST. St L North Garage	C LOWER LEVEL, (L)



90122	7 Weekday e: April 28, 2025	(TG 0) Type: 60
	74, 86, 277	. , , ,
15:14	St L North Garage (Sign-on)	Trip N°
15:24	St L North Garage (L) BELFAST, (L) ST.LAURENT E TO QUEENSWAY WEST, EXIT F PARKDALE, (L) SCOTT, (R) INTO STATION.	PARKDALE, (R)
277	Nepean Woods	1
16:00	Tunney's Station G	
16:31	Fallowfield Station 1A	
16:52	Nepean Woods 2A	
86	Tunney's Station	2
17:12	Hunt Club / Antares	
17:24	Hwy 16/Stphn	
17:36	Baseline / Fisher	
17:41	Carling / Holland	
17:48	Holland / Scott	
17:49	Tunney's Station E	
74	Fallowfield Station	3
17:55	Tunney's Station F	
18:03	Westboro A	
18:10	Lincoln Fields Station	1B
18:12	Queensway Stn 1A	
18:21	Baseline Station 1D	
18:32	Fallowfield Station 1A TRANSITWAY NORTH, (L) WOO RAMP TO QUEENSWAY EAST, LAURENT, (R) ST.LAURENT, (R) ST.LAURENT DEPOT.	EXIT ST.
19:08	St L North Garage	



901228 Weekday (TG 0) Effective: April 28, 2025 Type: 60 Routes: 41, 111, 275 St L North Garage Trip N° 13:49 (Sign-on) St L North Garage 13:59 (R) BELFAST, (L) TRAINYARDS DRIVE, (R) TERMINAL, (R) BUSES ONLY ROADWAY TO TRANSITWAY, (L) TRANSITWAY, (L) TRANSITWAY SOUTH, (R) ROADWAY TO RIVERSIDE, (L) RIVERSIDE, (R) HERON, BASELINE, (L) MERIVALE, (R) VIEWMOUNT TO SCHOOL. 111 **Billings Bridge Station** This is a school trip Merivale/H.S. 14:28 14:38 Merivale HS 14:52 Prince of Wales/Meadowlands 15:01 Billings Bridge Station 4C **St Laurent Station** 41 15:10 Billings Bridge Station 4B Heron / Alta Vista 15:23 15:25 1830 Walkley (east of Heron) 15:36 Elmvale 15:41 St.Laurent/Belfast 15:47 St Laurent Station B CONTINUE ROADWAY TO LOWER LEVEL, (L) RAMP TO ST LAURENT, (L) ST LAURENT, (R) TREMBLAY, (R) VANIER PKWY, (R) RAMP TO QUEENSWAY WEST, EXIT PARKDALE, (R) PARKDALE, (L) SCOTT, (R) TUNNEYS STATION. 275 Perseus 16:22 Tunney's Station G 16:57 Fallowfield Station 1A 17:02 Strandherd P&R 1A 17:04 Market Place 1A 17:05 Barrhaven Ctr 1A 17:13 Golflinks / Longfields 17:16 Kilbirnie / Cambrian

17:23

Perseus

CONTINUE PERSEUS, RIVER RUN, (R) RIVER MIST, (L) CAMBRIAN, (L) LONGFIELDS, (L) JOCKVALE, (R) ROADWAY TO BARRHAVEN CTR CONTINUE TRANSITWAY NORTH, (L) WOODROFFE, (R) RAMP TO QUEENSWAY EAST, EXIT ST. LAURENT, (R) ST.LAURENT, (R) BELFAST TO ST.LAURENT DEPOT.

18:10 St L North Garage

	901229	-	(TG 0)
		: April 28, 2025	Type: 60
		0, 644, 698	T: NO
	14:16	St L North Garage	Trip N°
	14.00	(Sign-on)	
	14:26	St L North Garage (R) BELFAST, (L) TRAINYARDS	DRIVE (R)
		TERMINAL, (L) ALTA VISTA, (L) INTO ST.PATS BUS LOOP.	
	698	Blohm / Forestglade	e 1
		This is a school trip	
	14:44	St-Pat. HS	
	14:49	St-Pat. HS	
	14:58	Greenboro Station B	
	15:12	Hunt Club / Lorry Gree	enberg
	15:18	Lorry Greenbrg/Conro	у
	15:27	Blohm / Forestglade	
		CONTINUE BLOHM, (L) HUNT C HAWTHORNE, (L) WALKLEY, (F	
		CANTERBURY, (L) 2ND ENTRA	NCE INTO
		SCHOOL TO FRONT OF CANTE SCHOOL.	RBURY HIGH
	644	Greenboro Station	2
		This is a school trip	
	15:43	Canterbury HS	
	15:50	Canterbury HS	
	15:56	Johnston / Conroy	
	16:04	Lorry Greenbrg/Conro	у
	16:10	Hunt Club / Lorry Gree	enberg
	16:24	Greenboro Station C	
,	90	Hurdman Station	3
	16:38	Greenboro Station B	
	16:41	South Keys Station E	
	16:49	Uplands/Hunt Club	
	17:14	Billings Bridge Station	2A
	17:18	Hurdman Station B	
,	90	Greenboro Station	4
	17:25	Hurdman Station D	
	17:33	Billings Bridge Station	1A
	17:53	Uplands/Riverside	

18:03	Uplands/Hunt Club
18:10	South Keys Station A
18:14	Greenboro Station C
	TRANSITWAY NORTH, (R) TRANSITWAY EAST
	(R) 1ST ROADWAY, (L) TERMINAL, (L)
	TRAINYARDS ROAD, (R) BELFAST TO
	ST.LAURENT DEPOT.
18:40	St L North Garage

901230	-	(TG 0)
	: April 28, 2025	Type: 60
Routes: 7		
14:23	St L North Garage	Trip N°
4.4.00	(Sign-on)	
14:33	St L North Garage (R) BELFAST, (L) TRAINYARDS I	DDIVE (D)
	TERMINAL, (R) ROADWAY TO T	RANSITWAY,
	(L) TRANSITWAY TO HURDMAN LOOP TO PARKING AREA, WAIT	
98	Hunt Club / Hawthor	
14:44	Hurdman Station C	
14:49	Billings Bridge Stn 1A	
14:55	Greenboro Station B	
14:57	South Keys Station D	
15:10	Hunt Club / Lorry Gree	nberg
15:21	Hunt Club / Hawthorne	
	CONTINUE HUNT CLUB TO 417 E/B, EXIT BLAIR ROAD TO BLAIF	,
35	Sweet Valley / Tenth	Line 2
15:41	Blair Station D	
15:53	Jeanne D'Arc / Hwy 17	4 1B
15:56	Orleans Station 1B	
16:05	Tenth Line/Charlemage	ne
16:12	Charlemagne / Bottriel	
16:27	Harvest Valley / Lakeri	-
16:29	Sweet Valley / Tenth L	ine ————
7	Carleton University	3
16:56	St Laurent Station D	
17:08	Montreal/St.L	
17:20	Beechwood / Crichton	
17:25	Rideau / Augusta	
17:31	Rideau C. W A	
17:39	Parliament Station B	
17:48	Gladstone / Bank	
17:55	Lansdowne	
17:58	Bank / Sunnyside	

18:09 Carleton University A

(CONTINUE DROPPING OFF PASSENGERS WHILE TRAVELLING ON DEADHEAD TO SUNNYSIDE) CONTINUE CAMPUS, (L) UNIVERSITY RD., SUNNYSIDE, (R) BRONSON, FOLLOW RAMP TO RIVERSIDE EAST, (R) RIVERSIDE, (R) INDUSTRIAL, (L) SANDFORD FLEMING, (R) TERMINAL, (L) TRAINYARDS ROAD, (R) BELFAST TO DEPOT.

18:32 St L North Garage



90123	1 Weekday	(TG 0)
Effective	e: April 28, 2025	Type: 60
Routes:	6, 41, 646	
14:22	St L North Garage	Trip N°
	(Sign-on)	
14:32	- 3	
	(L) BELFAST, (R) ST.LAUREN ST.LAURENT, (R) WALKLEY,	
	BAYCREST.	
41	Billings Bridge Sta	ation ¹
	This is a school trip	
14:49	Heron / Baycrest	
15:00	Billings Bridge Statio	
	CONTINUE ROADWAY, (L) ROTRANSITWAY, (R) TRANSITW	
	RAMP TO WALKLEY, (R) WAI	_KLEY, (L)
	HALIFAX, (L) CANTERBURY, ENTRANCE INTO SCHOOL T	` '
	CANTERBURY HIGH SCHOO	L.
646	Terry Fox Station	2
	This is a school trip	
15:27	Canterbury HS	
15:34	Canterbury HS	
15:46	Billings Bridge Stn 3	A
16:00	Merivale/Baseline	
16:10	Algonquin Main entra	ance
16:13	Baseline 2A	
16:22	Baseline \ Sandcastl	е
16:30	Robertson/Moodie	
16:37	M Hazeldn M	N./D
16:47	Terry Fox / Maple G	
16:58	Terry Fox Station 3B	
	RAMP TO QUEENSWAY EAS	,
	NICHOLAS, WALLER, (L) BES DALHOUSIE, (L) RIDEAU TO	
6	Billings Bridge Sta	
•	NOTE: If early, please wait	
	Besserer layup. No layup o	
17:44	Rideau C. W A	
17:51	Parliament Station B	
17:59	Gladstone / Bank	

18:06 Lansdowne

18:18 Billings Bridge Station 4B

CONTINUE ROADWAY, (L) ROADWAY TO

TRANSITWAY, (L) TRANSITWAY NORTH, (R)

TRANSITWAY EAST, (R) 1ST ROADWAY, (L)

TERMINAL, (L) TRAINYARDS ROAD, (R)

BELFAST TO ST.LAURENT DEPOT.

18:35 St L North Garage

Orleans Station 2C 17:49 901232 Weekday (TG 0) 17:52 Orleans Park & Ride 4A Effective: April 28, 2025 Type: 60 18:04 Blair Station C Routes: 12, 25, 39, 618 St L North Garage Trip N° 12 5 14:33 **Parliament Station** (Sign-on) 18:14 Blair Station I St L North Garage 14:43 18:26 Ogilvie/Mtrl (L) BELFAST, (R) ST.LAURENT, (L) INNES, (L) 18:30 Montreal/Blair AGAIN ON INNES, (L) BEARBROOK, (R) INTO Montreal/St.L 18:37 SCHOOL PROPERTY AT TRAFFIC LIGHTS, (L) THROUGH PARKING LOT. (PICK UP Rideau / Charlotte 18:49 STUDENTS ALONG NORTH-EAST CORNER OF Rideau C. W A 18:55 SCHOOL) 18:59 Parliament Station B Millennium Prk 618 QUEEN, (L) BANK, (L) SLATER, (R) O'CONNOR, This is a school trip (L) ISABELLA, FOLLOW RAMP TO QUEENSWAY EAST, EXIT ST.LAURENT SOUTH, (R) BELFAST. ÉS Louis Riel 15:02 19:20 St L North Garage ÉS Louis Riel 15:09 15:14 Forest Valley / St. Joseph Jeanne D'Arc / DesÉpinettes 15:23 15:32 Brian Coburn/Lakeridge EB 15:42 Millennium Prk 1A 2 25 Wanaki/Mikinak 15:46 Millennium Prk 2A 15:50 Innes / Trim 16:02 Innes / Jeanne D'Arc 16:12 Innes / Eastpark 16:23 Blair Station A 16:31 La Cité C. 16:34 Wanaki/Mikinak 25 Millennium Prk 16:39 Wanaki/Mikinak La Cité C. 16:45

Blair Station B

Innes / Trim

AND RIDE.

Innes / Eastpark
Innes / Jeanne D'Arc

Millennium Prk 1A

Trim Park & Ride 2A

Blair Station

MILLENNIUM, (R) TRIM, (R) INTO TRIM PARK

16:53 17:06

17:18 17:28

17:30

39 17:42

94

16:24 16:32

16:38

94

16:55

17:03 17:09

94

17:25

17:33

Dun Skipper / Cedar

Dun Skipper / Cedar Creek

CONTINUE DUN SKIPPER DRIVE, (L) BANK, (L) LEITRIM, (L) GILLIGAN, (R) ROADWAY TO

3

Creek

Creek

Creek

Leitrim P&R B

Kelly Farm

Leitrim P&R B

Kelly Farm

Leitrim P&R B

LEITRIM PARK AND RIDE.

LEITRIM PARK AND RIDE.

Dun Skipper / Cedar

Dun Skipper / Cedar

Dun Skipper / Cedar Creek
CONTINUE DUN SKIPPER DRIVE, (L) BANK, (L)
LEITRIM, (L) GILLIGAN, (R) ROADWAY TO

Kelly Farm

901400 Weekday (TG				
Effective: April 28, 2025 Type: NI			60	
	66, 70, 86, 110			
13:36	Merivale Garage		Trip N°	
	(Sign-on)			
13:46	Merivale Garage			
	(R) COLONNADE, (L) MERIVAL CLUB, (L) WOODROFFE, (R) BU			
	ROADWAY TO FALLOWFIELD	STATION.		
70	Limebank Station		1	
14:00	Fallowfield Station 1A			
14:13	CITIGATE CROSSKE	YS		
14:24	Tartan / Jockvale			
14:31	Barrhaven Ctr 2A			
14:32	Market Place 2A			
14:33	Strandherd P&R			
14:45	Stoneway			
14:47	Nepean Woods 1A			
14:53	Riverview Park & Ride	e 1A		
15:00	Limebank Station C			
110	Innovation P&R		2	
15:09	Limebank Station F			
15:24	Nepean Woods 2A			
15:32	Barrhaven Ctr 1A			
15:40	CITIGATE CROSSKE	YS		
15:54	Grassy Plains / Stone	haven		
16:05	Hazeldean Mall			
16:12	Eagleson P&R 4A			
16:23	Legget/Solandt			
16:30	Innovation P&R A			
16:43	Klondike / March			
16:53	Innovation P&R B			
66	Tunney's Station		3	
17:05	Innovation P&R B			
17:16	DRE / Shirley"s Bay			
17:38	Queensway Stn 4A			
17:41	Lincoln Fields Station	2A		

17:49 Tunney's Station E

6	Hunt Club / Antares	_
7:54	Tunney's Station E	
8:03	Carling / Holland	
8:09	Baseline / Fisher	
8:23	Hunt Club / Antares CONTINUE ANTARES, (L) AURIGA, (L) DEAKIN, (L) PRINCE OF WALES, (L)COLONNADE, (R) INTO MERIVALE DEPOT.	
8:35	Merivale Garage	

90140	1 Weekday	(TG 0)
Effectiv	e: April 28, 2025	Type: 60
Routes:	60, 68, 663	
13:40	Merivale Garage	Trip N°
	(Sign-on)	
13:50	Merivale Garage	
	COLONNADE, (L) MERIVALE, (R) GREENBANK, (L) LISA, (L)	
68	Moodie / Hadley	1
	This is a school trip	
14:09	St. Paul H.S.	
14:16	St. Paul H.S.	
14:29	Tyrell/Moodie	
14:33	Moodie / Hadley	
	CONTINUE MOODIE, (R) RAM QUEENSWAY WEST, EXIT EA	
	CAMPEAU, (R) TERON, (L) TH	HE PARKWAY, (L)
	ENTRANCE TO EARL OF MAR CONTINUE ROADWAY TO FR	,
663	Terry Fox Station	2
	This is a school trip	
15:02	Earl of March HS	
15:09	Earl of March HS	
15:12	Teron/Beaverbrk	
15:18	Goulbourn Forced Ro	d
15:32	Terry Fox Station 3B	
60	Cadence / Eagleso	on 3
15:35	Terry Fox Station 3C	
15:44	Castlefrank / Hazelde	ean
15:54	Terry Fox / Fernbank	(
15:56	Cadence / Eagleson	
60	Terry Fox Station	4
16:00	Cadence / Eagleson	
16:04	Terry Fox / Fernbank	(
16:13	Castlefrank / Hazelde	ean
16:19	Terry Fox Station 4A	
68	Baseline Station	5
16:36	Terry Fox Station 4A	
40.50	I I I - I NA - II	

16:56 Hazeldean Mall

17:04 Robertson/Moodie
17:13 Queensway Carleton Hospital
17:25 Baseline Station 1A

(R) WOODROFFE, (L) MEADOWLANDS, (R)

MERIVALE, (L) COLONNADE TO MERIVALE
DEPOT.

17:47 Merivale Garage

901402	2 Weekday	(TG 0)		
Effective	: April 28, 2025	Type: 60		
Routes: 86, 277, 299, 676				
13:42	Merivale Garage	Trip N°		
	(Sign-on)			
13:52	Merivale Garage (L) COLONNADE, (R) PRINCE OF HUNTCLUB, (R) RIVERSIDE, LI SPRATT, (L) SPRATT TO SCHOON SPRATT UNTIL 693 SERVIOR SCHOOL.	MEBANK, (L) OOL. WAIT TIME		
299	River/Borbridge This is a school trip	1		
14:07	St. Francis Xavier HS			
14:17	St. Francis Xavier HS			
14:18	Spratt/Limebank			
14:20	Canyon Walk			
14:23	River/Borbridge CONTINUE BORBRIDGE, (R) R STRANDHERD, VIMY MEMORI. STRANDHERD, (R) LONGFIELD TERESA HS.	AL BRIDGE,		
676	Rivervw P&R	2		
	This is a school trip			
14:50	Mother Th. HS			
14:58	Mother Th. HS			
15:04	Leikin			
15:19	Rivervw P&R 2A (L) EARL ARMSTRONG, (R) PR (L) FISHER, BEAR RIGHT ON T SCOTT, (R) TUNNEY'S STATIO	O HOLLAND, (L)		
86	Hunt Club / Antares	3		
15:56	Tunney's Station E			
16:07	Carling / Holland			
16:13	Baseline / Fisher			
16:26	Hunt Club / Antares CONTINUE HUNT CLUB, (L) PF WALES, (L) FISHER, HOLLAND INTO TUNNEYS STATION.			
277	Nepean Woods	2		
16:59	Tunney's Station G			
17:30	Fallowfield Station 1A			

17:51 Nepean Woods 2A

CONTINUE ROADWAY, (R) WOODROFFE, (R) STRANDHERD, (L) PRINCE OF WALES, (L) COLONNADE, (L) AGAIN ON COLONNADE TO DEPOT.

18:14 Merivale Garage

901403 Weekday (TG 0) Effective: April 28, 2025 Type: 60 Routes: 70, 299, 690 13:42 Merivale Garage Trip N° (Sign-on) 13:52 Merivale Garage (L) COLONNADE, (R) PRINCE OF WALES, (L) HUNTCLUB, (R) RIVERSIDE, LIMEBANK, (L) SPRATT, (L) SPRATT TO SCHOOL. WAIT TIME ON SPRATT UNTIL 693 SERVICE CLEARS THE SCHOOL. 299 River/Borbridge This is a school trip 14:07 St. Francis Xavier HS 14:17 St. Francis Xavier HS 14:18 Spratt/Limebank 14:20 Canyon Walk 14:23 River/Borbridge CONTINUE BORBRIDGE, (R) RIVER RD, (L) STRANDHERD, VIMY MEMORIAL BRIDGE, STRANDHERD, (R) LONGFIELDS TO MOTHER TERESA HS. Pierre-de-Blois HS SB 690 This is a school trip 14:50 Mother Th. HS Mother Th. HS 14:58 15:07 Stoneway 15:21 Barrhaven Ctr 1A 15:27 Pierre-de-Blois HS SB CONTINUE SB CHAPMAN MILLS, (L) CHAPMANMILLS TO LOOPAROUND, (R) CHAPMAN MILLS, (R) STRANDHERD, (L) GREENBANK, (R) FALLOWFIELD, (L) INTO FALLOWFIELD STATION. 70 **Limebank Station** 15:45 Fallowfield Station 1A 15:58 CITIGATE CROSSKEYS 16:09 Tartan / Jockvale 16:16 Barrhaven Ctr 2A 16:16 Barrhaven Ctr 2A Relief 16:17 Market Place 2A 16:18 Strandherd P&R

16:30	Stoneway	
16:32	Nepean Woods 1A	
16:38	Riverview Park & Ride 1A	
16:45	Limebank Station C	
70	Fallowfield Station	4
16:55	Limebank Station 1	
17:03	Riverview Park & Ride 2A	
17:13	Stoneway	
17:26	Strandherd P&R 1A	
17:27	Market Place 1A	
17:28	Barrhaven Ctr 1A	
17:33	Tartan / Jockvale	
17:41	CITIGATE CROSSKEYS	
17:54	Fallowfield Station 2A	
70	Limebank Station	5
70 18:00	Limebank Station Fallowfield Station 1A	5
. •		5
18:00	Fallowfield Station 1A	5
18:00 18:12	Fallowfield Station 1A CITIGATE CROSSKEYS	5
18:00 18:12 18:22	Fallowfield Station 1A CITIGATE CROSSKEYS Tartan / Jockvale	5
18:00 18:12 18:22 18:30	Fallowfield Station 1A CITIGATE CROSSKEYS Tartan / Jockvale Barrhaven Ctr 2A	5
18:00 18:12 18:22 18:30 18:31	Fallowfield Station 1A CITIGATE CROSSKEYS Tartan / Jockvale Barrhaven Ctr 2A Market Place 2A	5
18:00 18:12 18:22 18:30 18:31 18:32	Fallowfield Station 1A CITIGATE CROSSKEYS Tartan / Jockvale Barrhaven Ctr 2A Market Place 2A Strandherd P&R	5
18:00 18:12 18:22 18:30 18:31 18:32 18:43	Fallowfield Station 1A CITIGATE CROSSKEYS Tartan / Jockvale Barrhaven Ctr 2A Market Place 2A Strandherd P&R Stoneway	5
18:00 18:12 18:22 18:30 18:31 18:32 18:43 18:45	Fallowfield Station 1A CITIGATE CROSSKEYS Tartan / Jockvale Barrhaven Ctr 2A Market Place 2A Strandherd P&R Stoneway Nepean Woods 1A	5
18:00 18:12 18:22 18:30 18:31 18:32 18:43 18:45 18:51	Fallowfield Station 1A CITIGATE CROSSKEYS Tartan / Jockvale Barrhaven Ctr 2A Market Place 2A Strandherd P&R Stoneway Nepean Woods 1A Riverview Park & Ride 1A Limebank Station C CONTINUE ROADWAY, (L)	5
18:00 18:12 18:22 18:30 18:31 18:32 18:43 18:45 18:51	Fallowfield Station 1A CITIGATE CROSSKEYS Tartan / Jockvale Barrhaven Ctr 2A Market Place 2A Strandherd P&R Stoneway Nepean Woods 1A Riverview Park & Ride 1A Limebank Station C CONTINUE ROADWAY, (L) LIMEBANK,RIVERSIDE, (L) HUNT CLUB,(R) PRINCE OF WALES, (L) COLONNADE TO	5
18:00 18:12 18:22 18:30 18:31 18:32 18:43 18:45 18:51 18:57	Fallowfield Station 1A CITIGATE CROSSKEYS Tartan / Jockvale Barrhaven Ctr 2A Market Place 2A Strandherd P&R Stoneway Nepean Woods 1A Riverview Park & Ride 1A Limebank Station C CONTINUE ROADWAY, (L) LIMEBANK,RIVERSIDE, (L) HUNT CLUB,(R) PRINCE OF WALES, (L) COLONNADE TO MERIVALE DEPOT.	5
18:00 18:12 18:22 18:30 18:31 18:32 18:43 18:45 18:51	Fallowfield Station 1A CITIGATE CROSSKEYS Tartan / Jockvale Barrhaven Ctr 2A Market Place 2A Strandherd P&R Stoneway Nepean Woods 1A Riverview Park & Ride 1A Limebank Station C CONTINUE ROADWAY, (L) LIMEBANK,RIVERSIDE, (L) HUNT CLUB,(R) PRINCE OF WALES, (L) COLONNADE TO	5

		ı
90140	4 Weekday (T	G 0)
	e: April 28, 2025 Type: N	11
Routes:	73, 187, 261	
13:46	Merivale Garage	Trip N°
	(Sign-on)	
13:56	Merivale Garage (R) COLONNADE, (L) MERIVALE, (R) HUNCLUB, (L) WOODROFFE, (R) BUSES ONLY ROADWAY TO FALLOWFIELD STATION.	
73	Limebank Station	1
14:10	Fallowfield Station 1A	
14:15	Leikin	
14:22	Riverview Park & Ride 1A	
14:25	Limebank Station C	
73	Tunney's Station	2
14:29	Limebank Station G	
14:38	Leikin	
14:39	Leikin	
14:53	Fallowfield Station 2A	
15:02	Baseline Station 2B	
15:09	Queensway Stn 2A	
15:12	Lincoln Fields Station 2A	
15:18	Westboro B	
15:22	Tunney's Station C	
261	Kittiwake / Sundew	3
15:25	Tunney's Station B	
16:07	Palladium / Huntmar	
16:19	Kittiwake / Sundew	
187	Amberwood / Prince Of	4
	Wales	
17:10	Baseline Station 1C	
17:24	Grenfell	
17:34	Amberwood / Prince Of Wales	3
17:48	Merivale Garage	
	<u>-</u>	



	05 Weekday (TG 0) e: April 28, 2025 Type: NI 80, 684, 687	
14:11	Merivale Garage Trip I	٧°
14:21	(Sign-on) Merivale Garage (R) COLONNADE, (R) MERIVALE, (R) VIEWMOUNT TO SCHOOL.	
687	Vaan / Woodroffe This is a school trip	1
14:28	Merivale/H.S.	
14:38	Merivale HS	
14:44	MacFarlane/Briggs	
14:56	Grenfell	
15:08	Vaan / Woodroffe (L) WOODROFFE, (R) QUEENSBURY, (L) BEATRICE, (R) BERRIGAN, (R) LOOP IN FRONT OF SCHOOL.	
684	Golflinks / Longfields This is a school trip	2
15:23	L Dvdsn HS	
15:30	L Dvdsn HS	
15:34	Barrhaven Ctr 2A	
15:35	Market Place 2A	
15:45	Golflinks / Longfields (L) GOLFLINKS, (R) LONGFIELDS, (L) JOCKVALE, (R) BUSES ONLY ROADWAY TO BARRHAVEN CENTRE	
80	Tunney's Station	3
16:00	Barrhaven Ctr 2A	
16:01	Market Place 2A	
16:09	Nepean Woods 2A	
16:18	Leikin	
16:22	Merivale/Slack	
16:37	Meadowlands/Merivale	
16:58	Carling / Holland	
17:06	Holland / Scott	
17:06	Tunney's Station E	
80 17:31	Nepean Woods Tunney's Station D	4

17:41	Carling / Holland
17:56	Meadowlands/Merivale
18:06	Merivale/Slack
18:12	Leikin
18:26	Nepean Woods 1A
	CONTINUE ROADWAY, (R) WOODROFFE, (R) STRANDHERD, (L) PRINCE OF WALES, (L) COLONNADE, (L) AGAIN ON COLONNADE TO
	DEPOT.
18:48	Merivale Garage

90140	6 Weekday	(TG 0)
Effective	e: April 28, 2025	Type: NI
Routes:	73, 261, 670	
14:27	Merivale Garage	Trip N°
	(Sign-on)	
14:37	Merivale Garage (L) COLONNADE, (L) PRINCE FISHER TO ST.PIUS HIGH SC	OF WALES, (L) HOOL.
670	Vaan / Woodroffe This is a school trip	1
14:44	St-Pius HS	
14:51	St-Pius HS	
14:55	Pr. of Wales/Meadwl	nds
15:04	McFarlane	
15:15	Grenfell	
15:26	Vaan / Woodroffe	
73	Limebank Station	2
15:38	Fallowfield Station 1A	Ą
15:47	Leikin	
15:52	Leikin	
16:00	Riverview Park & Rid	le 1A
16:03	Limebank Station C	
73	Tunney's Station	3
16:06	Limebank Station G	
16:16	Leikin	
16:17	Leikin	
16:32	Fallowfield Station 2A	Ą
16:42	Baseline Station 2B	
16:50	Queensway Stn 2A	
16:53	Lincoln Fields Station	n 2A
16:59	Westboro B	
17:05	Tunney's Station C	
261	Kittiwake / Sundev	v 4
17:08	Tunney's Station B	
17:52	Palladium / Huntmar	
18:06	Kittiwake / Sundew	
18:43	Merivale Garage	

15:22

15:29

15:49

16:00

16:13 16:24

16:31 16:32

16:33 16:45

16:47

16:53 17:00

17:10 17:18

17:28

17:41 17:42

17:43

17:48

17:56

18:09

70

70

70

L Dvdsn HS

Fallowfield Station 2A

Limebank Station

Tartan / Jockvale Barrhaven Ctr 2A

Market Place 2A Strandherd P&R

Nepean Woods 1A

Limebank Station C

Limebank Station 1

Strandherd P&R 1A

Market Place 1A

Barrhaven Ctr 1A

Tartan / Jockvale

Fallowfield Station

Riverview Park & Ride 1A

Riverview Park & Ride 2A

CITIGATE CROSSKEYS

Fallowfield Station 2A

Limebank Station

Stoneway

Stoneway

Fallowfield Station 1A CITIGATE CROSSKEYS

Stoneway

19:32

2

3

Merivale Garage


90160	0 Weekday	(TG 0)
Effective	e: April 28, 2025	Type: NI
Routes:	674, 683	
14:16	Pinecrest Garage	Trip N
	(Sign-on)	
14:26	Pinecrest Garage QUEENSVIEW, (L) PINECRES	T OHEENSWAY
	WEST, EXIT TERRY FOX, (R)	
	KANATA TO SCHOOL.	
674	Innovation P&R This is a school trip	
14:43	All Saints HS	
14:45	All Saints HS	
14:50	S Leac Sch	
15:04	Klondike / March	
15:14	Innovation P&R B	
	ROADWAY TO TERRY FOX, ((R) MARCH ROAD, EAGLRSO	,
	TO HWY 417 EAST, FOLLOW HIGHWAY 416 SOUTH, EXIT F	
	FALLOWFIELD,(L) AGAIN ON	FALLOWFIELD,
	(R) CEDARVIEW,(R) INTO CE	DARVIEW MS.
683	Perseus	2
45.40	This is a school trip	
15:48	Cedarview MS	
15:57	Cedarvw MS Barrhaven Ctr 1A	
16:13 16:23	Kilmarnck	
16:31	Minto Rec Centre	
16:42	Perseus	
10.42	CONTINUE PERSEUS, RIVER	
	MIST, (L) CAMBRIAN, (L) LON STRANDHERD,(R) GREENBA	
	(R) QUEENSVIEW, TO PINEC	
17:10	Pinecrest Garage	

	1	
	•	

00460	4 Woolder	(TC 0)
90160	-	(TG 0)
	e: April 28, 2025 161, 657, 683	Type: NI
14:23	Pinecrest Garage	Trip N°
14.20	(Sign-on)	При
14:33	Pinecrest Garage QUEENSVIEW, (L) PINECRES	ST, QUEENSWAY
	WEST, EXIT CASTLEFRANK, LORD BYNG TO TERRY FOX	
161	M Hazeldn M	1
14:45	Terry Fox Station 4A	i.
14:54	Huntsville / Kanata	
15:02	S Leac Sch	
15:05	Teron Station 2A	
15:06	Eagleson Park & Rid	le 3A
15:14	M Hazeldn M	
657	Acceptance / Hope	eside 2
	This is a school trip	
15:27	AY Jackson School	
15:34	AY Jacksn HS	
15:39	Castlefrank / Glamor	•
15:42	Eagleson / Stonehav	
15:43	Stonehven/Bridlewoo	
15:54	Bridgestone / Foxhal	
16:01	Acceptance / Hopesi	de
683	Perseus	3
	This is a school trip	
16:15	Cedarview MS	
16:17	Cedarvw MS	
16:33	Barrhaven Ctr 1A	
16:43	Kilmarnck	
16:51	Minto Rec Centre	
17:02	Perseus CONTINUE PERSEUS, RIVER MIST, (L) CAMBRIAN, (L) LON STRANDHERD,(R) GREENBA	IGFIELDS, (L) NK, PINECREST,
17:30	(R) QUEENSVIEW, TO PINEC Pinecrest Garage	KEST GAKAGE.



	2 Weekday : April 28, 2025 31, 261	(TG 0) Type: NI
14:48	Pinecrest Garage	Trip N°
	(Sign-on)	
14:58	Pinecrest Garage	
	QUEENSVIEW, (L) PINECREST, QUEENSWAY WEST, EXIT RICH	` '
	RICHMOND, (R) HOLLY ACRES,	,
	TO BAYSHORE STATION.	
81	Tunney's Station	1
15:05	Bayshore Station A	
15:20	Pinecrest	
15:40	Central Park / Merivale)
15:56	Carling / Kirkwood	
16:09	Tunney's Station E	
261	Kittiwake / Sundew	2
16:13	Tunney's Station B	
16:57	Palladium / Huntmar	
17:10	Kittiwake / Sundew	
17:38	Pinecrest Garage	



90170) Weekday	(TG 0)
Effective	: April 28, 2025	Type: 60
Routes: 9	98, 678	
13:42	Industrial Garage	Trip N
	(Sign-on)	
13:52	Industrial Garage	
	ROADWAY TO INDUSTRIAL, (R TERMINAL, (L) TRANSITWAY TO	
	STATION, LOOP TO PARKING A	
	EXCESS TIME.	
98	Hunt Club / Hawthor	rne
14:00	Hurdman Station C	
14:05	Billings Bridge Stn 1A	
14:10	Greenboro Station B	
14:12	South Keys Station D	
14:25	Hunt Club / Lorry Gree	•
14:36	Hunt Club / Hawthorne (R) HAWTHORNE, CONTINUE R	
	LAURENT, (R) INNES, (L) AGAIN	ON INNES AT
	BLACKBURN HAMLET, (L) BEAR INTO SCHOOL PROPERTY AT T	
	LIGHTS, (L) THROUGH PARKING	G LOT. (PICK
	UP STUDENTS ALONG NORTH- OF SCHOOL)	EAST CORNER
678	Jeanne D'Arc / Hwy	174
	This is a school trip	
15:02	ÉS Louis Riel	
15:09	ÉS Louis Riel	
15:14	Forest Valley / St. Jose	eph
15:24	Orleans Station 1B	
15:38	Jeanne D'Arc / Hwy 17	'4 3A
16:00	Industrial Garage	



	1 Weekday e: April 28, 2025 20, 116, 197, 275	(TG 0) Type: 60
13:45	Industrial Garage	Trip N°
13:55	(Sign-on) Industrial Garage (R) ROADWAY TO BELFAST TREMBLAY, (R) VANIER PA TO QUEENSWAY WEST, E) MACK BRIDGE, (R) ELGIN, RIDEAU CENTRE. NO LAY	RKWAY, (R) RAMP KIT NICHOLAS, (L) (R) RIDEAU TO
20	St Laurent Statio	n 1
14:14	Rideau C. E B	
14:19	St-Patrick Brdg	
14:24	White Fathers	
14:37	Brittany	
14:40	Montfort Hospital	
14:53	St Laurent Station (
	CONTINUE ROADWAY TO L RAMP TO ST LAURENT, (L)	ST LAURENT, (R)
	TREMBLAY, (R) VANIER PK QUEENSWAY WEST, EXIT	
-	PARKDALE, (L) SCOTT, (R)	
275	Perseus	2
15:21	Tunney's Station G	
15:56	Fallowfield Station	1A
16:01	Strandherd P&R 1A	1
16:03	Market Place 1A	
16:04	Barrhaven Ctr 1A	
16:12	Golflinks / Longfield	
16:15	Kilbirnie / Cambrian	
16:22	Perseus CONTINUE PERSEUS, RIVE	FR RUN (R) RIVER
	MIST, (L) CAMBRIAN, (L) LC	NGFIELDS, (L)
	JOCKVALE, (R) ROADWAY CTR CONTINUE TRANSITW	
	WOODROFFE, (L) INTO BAS	SELINE STATION.
116	Greenboro Statio	n 3
16:54	Baseline Station 10	;
17:02	Knoxdale	
17:13	Hunt Club / Lowes	
17:22	Hunt Club / Canada	
17:33	Greenboro Station	С

197	Greenboro Station
17:40	Greenboro Station B
17:42	South Keys Station E
17:54	EY Centre A
17:57	Croil / Paul Benoit
18:10	South Keys A
18:12	Greenboro Station C TRANSITWAY NORTH, (L) RAMP TO SMYTH, (R) SMYTH, (L) ST.LAURENT, (L) INDUSTRIAL, (R) INTO INDUSTRIAL DEPOT.
18:34	Industrial Garage
	Ğ

90170	3 Weekday	(TG 0)
	e: April 28, 2025	Type: 60
Routes:	10, 60	
13:57	Industrial Garage	Trip N°
	(Sign-on)	
14:07	Industrial Garage	
	ROADWAY TO INDUSTRIAL, TERMINAL, (L) TRANSITWAY	
	STATION, LOOP TO PARKING	
40		
10	Lyon Station	'
14:15	Hurdman Station C	4.0
14:20 14:29	Billings Bridge Statio	
14:32	Carleton University E Bronson / Sunnyside	
14:44	Slater/Bay	7
14:47	Lyon Station B	
1-111	QUEEN, (R) LYON, (R) ALBEI	RT, (R) BOOTH, (L)
	PARKWAY, EXIT PARKDALE (L) TUNNEYS PASTURE DRIV	
	SCOTT, (R) INTO TUNNEYS I	,
	STATION.	
60	Cadence / Eagleso	on ²
15:22	Tunney's Station B	
15:31	Lincoln Fields Statio	n 1A
15:43	Bayshore Station B	
15:53	Eagleson P&R 3A	
16:03	Terry Fox Station 3C	
16:12	Castlefrank / Hazeld	
16:22	Terry Fox / Fernbanl	
16:24	Cadence / Eagleson (R) EAGLESON, FOLLOW RA	
	QUEENSWAY EAST, EXIT ST	LAURENT, (R)
	ST.LAURENT, (R) INDUSTRIA DEPOT.	AL, (R) INTO
17:06	Industrial Garage	
	_	

		1	

90170 Effective	4 Weekday e: April 28, 2025	(TG 0) Type: 60
Routes:	12, 41, 112, 226	
14:14	Industrial Garage	Trip N°
	(Sign-on)	
14:24	Industrial Garage (R) ROADWAY TO BELFAST, TRAIN YARDS, (R) TERMINAL TERMINAL TO RIVERSIDE, (L FOLLOW RAMP TO QUEENSV PARKDALE, (R) PARKDALE, (I INTO TUNNEYS STATION.	, CONTINUE) RIVERSIDE, VAY WEST, EXIT
12	Blair Station	1
14:49	Tunney's Station E	
14:53	Pimisi Stn D	
15:00	Lyon Station B	
15:04	Parliament Station A	
15:08	Rideau C. E B	
15:29	Montreal / Marier	
15:31	Montreal/St.L	
15:40	Montreal/Blair	
15:45	Ogilvie/Mtrl	
15:55	Blair Station C	
226	Chapel Hill / P & R	2
16:06	Blair Station A	
16:11	Montreal/Hwy	
16:20	Bearbrook / Westpar	k
16:28	Innes / Eastpark	
16:34	Navan/Innes	
16:49	Chapel Hill / P & R A	DI FUE CONTINUE
	(L) BRIAN COBURN, (L) MER I JEANNE D'ARC, FOLLOW RAI	
	174 WEST, EXIT ST.LAURENT (R) RAMP TO QUEENSWAY W	
	TO ST.LAURENT STATION.	7201, (IV) IV IVII
41	Billings Bridge Sta	ition 3
17:13	St Laurent Station A	
17:23	St.Laurent/Belfast	
17:32	Elmvale	
17:43	Walkley / Ryder	
17:49	Heron / Baycrest	

17:58	Billings Bridge Station 3B	
112	Baseline Station	4
18:04	Billings Bridge Station 3B	
18:14	Pr. of Wales/Meadwlnds	
18:22	Fisher / Viewmount	
18:30	Merivale/Viewmount	
18:40	Baseline Station 2A (L) WOODROFFE, QUEENSWAY EAST, EXIT ST LAURENT SOUTH, (R) INDUSTRIAL TO DEPOT.	
19:06	Industrial Garage	

6 Weekday	(TG 0)		234	Н
e: April 28, 2025	Type: 60DD			L
31, 36, 234			16:56	В
Industrial Garage	Trip	N°	17:11	0
, - ,			17:38	Н
				FC VA
				H\
. ,				ST IN
ST.MATTHEWS SCHOOL.	RC 10		18:06	In
3940 Innes Rd		1		
This is a school trip				
St-Mats HS				
St-Mats HS				
Jeanne D'Arc / Hwy	174 3B			
Forest Valley / St. Jo	seph			
Meadowglen/Orléans	3			
3940 Innes Rd				
EXIT CHAMPLAIN, (L) CHAM	MPLAIN, CROSS			
	D ORLEANS			
-				
· · · · · · · · · · · · · · · · · · ·	þ	_		
_	agne			
	•			
	piriottoo			
· · · · · · · · · · · · · · · · · · ·				
		0		
· .	ninottos			
	•			
•				
	ıgı i c			
	E, (L) CHAMPLAIN,			
FOLLOW RAMP TO HIGHWAY	174 WEST, EXIT			
BLAIR STATION, .				
	e: April 28, 2025 31, 36, 234 Industrial Garage (Sign-on) Industrial Garage (L) INDUSTRIAL, INNES, (L) B HIGHWAY 174 EAST, EXIT PL DRIVE, (L) PLACE D'ORLEAN: CHAMPLAIN, (L) JEANNE D A ST.MATTHEWS SCHOOL. 3940 Innes Rd This is a school trip St-Mats HS Jeanne D'Arc / Hwy Forest Valley / St. Jo Meadowglen/Orléans 3940 Innes Rd CONTINUE INNES, (L) TENTH TO HIGHWAY 174 WEST, QUI EXIT CHAMPLAIN, (L) CHAM PLACE D ORLEANS DRIVE, C SHOPPING CENTRE ROADW ONLY ROADWAY TO PLACE IS STATION. Frank Bender Loop Orleans Station 1B Tenth Line/Charlema Charlemagne / Bottri Jeanne D'Arc / DesÉ Frank Bender Loop Orleans Station Frank Bender Loop Jeanne D'Arc / DesÉ Charlemagne / Bottri Tenth Line/Charlema Orleans Station 2C (R) PLACE D ORLEANS DRIVE FOLLOW RAMP TO HIGHWAY BLAIR, CONTINUE ROADWAY GLOUCESTER CENTRE, (L) F	PE: April 28, 2025 31, 36, 234 Industrial Garage (L) INDUSTRIAL, INNES, (L) BLAIR, (R) RAMP TO HIGHWAY 174 EAST, EXIT PLACE D'ORLEANS DRIVE, (L) PLACE D'ORLEANS DRIVE, (L) CHAMPLAIN, (L) JEANNE D ARC TO ST.MATTHEWS SCHOOL. 3940 Innes Rd This is a school trip St-Mats HS St-Mats HS Jeanne D'Arc / Hwy 174 3B Forest Valley / St. Joseph Meadowglen/Orléans 3940 Innes Rd CONTINUE INNES, (L) TENTH LINE, (R) RAMP TO HIGHWAY 174 WEST, QUEENSWAY WEST, EXIT CHAMPLAIN, (L) CHAMPLAIN, CROSS PLACE D ORLEANS DRIVE, CONTINUE SHOPPING CENTRE ROADWAY, (R) BUSES ONLY ROADWAY TO PLACE D ORLEANS STATION. Frank Bender Loop Orleans Station 1B Tenth Line/Charlemagne Charlemagne / Bottriel Jeanne D'Arc / DesÉpinettes Frank Bender Loop Orleans Station Frank Bender Loop Orleans Orleans Drive, (L) CHAMPLAIN, FOLLOW RAMP TO HIGHWAY 174 WEST, EXIT BLAIR, CONTINUE STATION.	e: April 28, 2025 31, 36, 234 Industrial Garage (Sign-on) Industrial Garage (L) INDUSTRIAL, INNES, (L) BLAIR, (R) RAMP TO HIGHWAY 174 EAST, EXIT PLACE D'ORLEANS DRIVE, (L) PLACE D'ORLEANS DRIVE, (L) PLACE D'ORLEANS DRIVE, (L) PLACE D'ORLEANS DRIVE, (L) CHAMPLAIN, (L) JEANNE D ARC TO ST.MATTHEWS SCHOOL. 3940 Innes Rd This is a school trip St-Mats HS St-Mats HS Jeanne D'Arc / Hwy 174 3B Forest Valley / St. Joseph Meadowglen/Orléans 3940 Innes Rd CONTINUE INNES, (L) TENTH LINE, (R) RAMP TO HIGHWAY 174 WEST, QUEENSWAY WEST, EXIT CHAMPLAIN, (L) CHAMPLAIN, CROSS PLACE D ORLEANS DRIVE, CONTINUE SHOPPING CENTRE ROADWAY, (R) BUSES ONLY ROADWAY TO PLACE D ORLEANS STATION. Frank Bender Loop Orleans Station 1B Tenth Line/Charlemagne Charlemagne / Bottriel Jeanne D'Arc / DesÉpinettes Frank Bender Loop Jeanne D'Arc / DesÉpinettes Charlemagne / Bottriel Tenth Line/Charlemagne Orleans Station 2C (R) PLACE D ORLEANS DRIVE, (L) CHAMPLAIN, FOLLOW RAMP TO HIGHWAY 174 WEST, EXIT BLAIR, CONTINUE ROADWAY INTO GLOUCESTER CENTRE, (L) ROADWAY TO	e: April 28, 2025 31, 36, 234 Industrial Garage (Sign-on) Industrial Garage (L) INDUSTRIAL, INNES, (L) BLAIR, (R) RAMP TO HIGHWAY 174 EAST, EXIT PLACE D'ORLEANS DRIVE, (L) CHAMPLAIN, (L) JEANNE D ARC TO ST.MATTHEWS SCHOOL. 3940 Innes Rd This is a school trip St-Mats HS St-Mats HS Jeanne D'Arc / Hwy 174 3B Forest Valley / St. Joseph Meadowglen/Orléans 3940 Innes Rd CONTINUE INNES, (L) TENTH LINE, (R) RAMP TO HIGHWAY 174 WEST, QUEENSWAY WEST, EXIT CHAMPLAIN, (L) CHAMPLAIN, CROSS PLACE D ORLEANS DRIVE, CONTINUE SHOPPING CENTRE ROADWAY, (R) BUSES ONLY ROADWAY TO PLACE D ORLEANS STATION. Frank Bender Loop Orleans Station 1B Tenth Line/Charlemagne Charlemagne / Bottriel Jeanne D'Arc / DesÉpinettes Frank Bender Loop Jeanne D'Arc / DesÉpinettes Charlemagne / Bottriel Tenth Line/Charlemagne Orleans Station 2C (R) PLACE D ORLEANS DRIVE, (L) CHAMPLAIN, FOLLOW RAMP TO HIGHWAY 174 WEST, EXIT BLAIR, CONTINUE ROADWAY INTO GLOUCESTER CENTRE, (L) ROADWAY TO

234	Harvest Valley /	4
	Lakeridge	
16:56	Blair Station D	
17:11	Orleans Station 1B	
17:38	Harvest Valley / Lakeridge FOLLOW LAKERIDGE BACK TO HARVEST VALLEY, (R) TENTH LINE, FOLLOW RAMP TO HWY 174 EAST, EXIT ST.LAURENT, (L) ST.LAURENT, (R) BELFAST, (L) ROADWAY TO INDUSTRIAL DEPOT.	
18:06	Industrial Garage	

90170	· · -	(TG 0)
	e: April 28, 2025 40, 47, 698	Type: 60
14:22	Industrial Garage (Sign-on)	Trip N°
14:32	Industrial Garage (R) INDUSTRIAL, (L) ALTA VISTA (R) INTO ST.PATS BUS LOOP.	A, (L) HERON,
698	Blohm / Forestglade This is a school trip	e 1
14:44 14:49 14:58 15:12 15:18 15:27	St-Pat. HS St-Pat. HS Greenboro Station B Hunt Club / Lorry Gree Lorry Greenbrg/Conro Blohm / Forestglade CONTINUE BLOHM, (L) HUNT C HAWTHORNE, (R) RUSSELL TO EXCESS TIME ON RUSSELL FA HAWTHORNE, JUST OPPOSITE HAY CENTRE.	Y ELUB, (L) D HYDRO. WAIT RSIDE
47	St Laurent Station	2
15:36		
	Russell/Hydro	
15:36 15:51 16:06	Russell/Hydro Walkley / Lancaster St Laurent Station B	
15:51	Walkley / Lancaster	3

17:47 St.Laurent/Belfast
 17:51 St Laurent Station B
 CONTINUE ROADWAY TO LOWER LEVEL, (L)
 RAMP TO ST.LAURENT, (L) ST.LAURENT, (R)
 INDUSTRIAL TO DEPOT.
 18:05 Industrial Garage

90170 Effective	18 Weekday (TG 0) e: April 28, 2025 Type: 60)	17:33 17:42	Kelly Fa Bank / R
Routes:	93, 94, 698		93	Leitrim
14:22 14:32	Industrial Garage Tri (Sign-on) Industrial Garage (R) INDUSTRIAL, (L) ALTA VISTA, (L) HERON, (R) INTO ST.PATS BUS LOOP.	ip N°	17:44 17:50 17:56	Bank / R Kelly Far Leitrim F CONTINUE LEITRIM, (L)
698	Blohm / Forestglade This is a school trip	1	18:24	ST.LAUREN DEPOT. Industria
14:44	St-Pat. HS			
14:49	St-Pat. HS			
14:58	Greenboro Station B			
15:12	Hunt Club / Lorry Greenberg			
15:18	Lorry Greenbrg/Conroy			
15:27	Blohm / Forestglade CONTINUE BLOHM, (R) HUNT CLUB, (L) CONROY, (L) BANK, (R) LEITRIM, (L) GILLIGAN, (R) ROADWAY TO LEITRIM PARK AND RIDE.	,		
94	Dun Skipper / Cedar	2		
	Creek			
15:52	Leitrim P&R B			
16:00	Kelly Farm			
16:06	Dun Skipper / Cedar Creek CONTINUE DUN SKIPPER DRIVE, (L) BANK, (L) LEITRIM, (L) GILLIGAN, (R) ROADWAY TO LEITRIM PARK AND RIDE.			
93	Bank / Rotary	3		
16:24	Leitrim P&R B			
16:27	Albion/Leitrim			
16:34	Kelly Farm / Bradwell			
16:44	Bank / Rotary			
93	Leitrim P&R	4		
16:44	Bank / Rotary			
16:51	Kelly Farm / Bradwell			
16:57	Leitrim P&R A			
93 17:24	Bank / Rotary Leitrim P&R B	5		

17:27 Albion/Leitrim

17:33 17:42	Kelly Farm / Bradwell Bank / Rotary	
93	Leitrim P&R	(
17:44	Bank / Rotary	
17:50	Kelly Farm / Bradwell	
17:56	Leitrim P&R A CONTINUE ROADWAY, (L) GILLIGAN, (R) LEITRIM, (L) HAWTHORNE, RUSSELL, ST.LAURENT, (L) INDUSTRIAL TO INDUSTRIAL DEPOT.	
18:24	Industrial Garage	

(TG 0) **901710** Weekday Effective: April 28, 2025 Type: 60 Routes: 56, 94, 275, 637 14:22 Industrial Garage Trip N° (Sign-on) 14:32 Industrial Garage (L) INDUSTRIAL, INNES, (L) BLAIR, (R) RAMP TO HIGHWAY 174 EAST, EXIT JEANNE D'ARC, (L) JEANNE D ARC TO ST.MATHEWS SCHOOL. Chapel Hill / P&R 637 This is a school trip St-Mats HS 14:49 St-Mats HS 15:00 15:05 Jeanne D'Arc / Hwy 174 3B 15:21 Jeanne D'Arc / Innes Chapel Hill / P&R B 15:42 2 56 **Tunney's Station** 16:18 Inglewood at Hospital Tunney's Station E 16:24 3 275 Perseus 16:52 Tunney's Station G 17:27 Fallowfield Station 1A 17:32 Strandherd P&R 1A 17:34 Market Place 1A 17:35 Barrhaven Ctr 1A 17:43 Golflinks / Longfields 17:46 Kilbirnie / Cambrian 17:53 Perseus CONTINUE PERSEUS, RIVER RUN, (R) RIVER MIST, (L) CAMBRIAN, (R) LONGFIELDS, (L) PRINCE OF WALES, (R) VIMYL BRIDGE, (L) RIVER,(R) LEITRIM,(R) GILLIGAN, (R) ROADWAY TO LEITRIM PARK AND RIDE. 94 **Dun Skipper / Cedar** Creek Leitrim P&R B 18:25 18:33 Kelly Farm 18:39 Dun Skipper / Cedar Creek CONTINUE DUN SKIPPER DRIVE, (L) BANK, BEAR (R) TO CONROY, (R) ST.LAURENT, (L)

INDUSTRIAL TO DEPOT.

19:05 Industrial Garage

Effective	2 Weekday e: April 28, 2025 10, 41, 647	(TG 0) Type: 60
14:26	Industrial Garage	Trip N°
14:36	(Sign-on) Industrial Garage (R) ROADWAY TO BELFAST, TRAIN YARDS, (R) TERMINAL ROADWAY TO TRANSITWAY SOUTH, (L) ROADWAY TO W. WALKLEY, (L) BANK, (R) ALT/ HERON TO SCHEDULE.	., (R) BUSES ONLY , (L) TRANSITWAY ALKLEY, (R)
41	Elmvale This is a school trip	1
14:48 14:50 15:01	Heron / Alta Vista 1830 Walkley (east of Elmvale (R) ST.LAURENT, (R) WALKLE (L) CANTERBURY, (L) 2ND EN SCHOOL TO FRONT OF CAN SCHOOL.	Y, (R) HALIFAX, NTRANCE INTO
647	Hurdman Station This is a school trip	2
15:27 15:34 15:49 15:55	Canterbury HS Canterbury HS Billings Bridge Stn 2/ Hurdman Station A	Α
10 15:59 16:04 16:14 16:16 16:31 16:34 16:40 16:44 16:53 16:59	St.Paul University Hurdman Station C Billings Bridge Statio Carleton University E Bronson / Sunnyside Slater/Bay Lyon Station B Parliament Station A Mackenzie King Br - Mann/Chapel St.Paul University	EB
10	Hurdman Station	4

17:13 St.Paul University

17:22	Lees Station B
17:41	Mackenzie King Br - WB
17:46	Parliament Station B
17:50	Lyon Station A
17:53	Bronson / Somerset
18:07	Bronson / Sunnyside
18:15	Carleton University A
18:22	Billings Bridge Station 2A
18:26	Hurdman Station B
	TRANSITWAY EAST, (R) 1ST ROADWAY, (L) TERMINAL, (L) TRAINYARDS, (R) BELFAST, (R) ROADWAY AT LIGHTS, THEN (L) ROADWAY TO INDUSTRIAL DEPOT.
18:41	Industrial Garage

90171 Effective	e: April 28, 2025	(TG 0) Type: 60
14:33	Industrial Garage	Trip N°
	(Sign-on)	•
14:43	Industrial Garage (L) INDUSTRIAL, INNES, (L) BLA (R) 1ST JASMINE TO LESTER E SCHOOL.	
26	Meadowbrook/Blair	· 1
	This is a school trip	
14:57	L B Pearsn HS	
15:04	L B Pearsn HS	
15:12	Blair Station I	
15:25	Cyrville / Maxime	
15:31	Meadowbrook/Blair	
6	Billings Bridge Stat	ion ²
	NOTE: If early, please wait ex	
45.50	Besserer layup. No layup on Rideau C. W A	Daly.
15:58 16:06	Parliament Station B	
16:06	Gladstone / Bank	
16:15	Lansdowne	
16:33		4D
16:53	Billings Bridge Station CONTINUE ROADWAY, (L) ROA TRANSITWAY, (L) TRANSITWAY TRANSITWAY EAST, (R) 1ST ROADWAY AT LIGHTS, THEN (I) INDUSTRIAL DEPOT.	ADWAY TO Y, (R) OADWAY, (L) R) BELFAST, (R)
10.53	Industrial Garage	



		ı
90171	•	(TG 0)
	• •	pe: 60
Routes:		
14:33	- 3	Trip N°
4 4 40	(Sign-on)	
14:43	Industrial Garage (L) INDUSTRIAL, INNES, (L) BLAIR, (F (R) 1ST JASMINE TO LESTER B. PEA SCHOOL.	
622	Renaud/Saddleridge This is a school trip	1
14:57	L B Pearsn HS	
15:04	L B Pearsn HS	
15:23	Innes / Eastpark	
15:40	Renaud/Saddleridge	
15:41	Renaud/Saddleridge	
	(R) RENAUD, (L) NAVAN, (L) BLACKE BYPASS, INNES, (R) BLAIR, (L) ROAL GLOUCESTER CENTRE, (L) BUSES (ROADWAY TO BLAIR STATION.	DWAY TO
<u> </u>	Parliament Station	2
16:08	Blair Station A	
16:09	Blair Station I	
16:16	La Cité C.	
16:24	Montreal/St.L	
16:38	Rideau / Charlotte	
16:43	Rideau C. W A	
16:50	Parliament Station B	
	CONTINUE QUEEN, (L) BANK, (R) AL KENT TO LAYUP	BERT, (R)
	(R) QUEEN TO PARLIAMENT STATIC BELOW FOR LAYUP LOCATION	ON. SEE
15	Blair Station	3
16:59	Parliament Station A	
17:05	Rideau C. E B	
17:12	Montreal / Marier	
17:25	Montreal/St.L	
17:32		
17:40	Blair Station C	
15	Parliament Station	4

17:54

Blair Station A

17:55	Biair Station i
18:02	La Cité C.
18:09	Montreal/St.L
18:22	Rideau / Charlotte
18:26	Rideau C. W A
18:32	Parliament Station B
	QUEEN, (L) BANK, (L) SLATER, (R) O'CONNOR, (L) ISABELLA, FOLLOW RAMP TO QUEENSWAY EAST, EXIT ST.LAURENT SOUTH, (R) INDUSTRIAL.
18:53	Industrial Garage

17:43 Parliament Station A 901716 Weekday (TG 0) 17:49 Rideau C. E B Effective: April 28, 2025 Type: 60 17:56 Montreal / Marier Routes: 15, 615 18:06 Montreal/St.L Trip N° 14:33 Industrial Garage La Cité C. 18:12 (Sign-on) Blair Station C 18:19 Industrial Garage 14:43 (L) INDUSTRIAL, INNES, (L) BLAIR, (R) OGILVIE, 5 15 **Parliament Station** (R) 1ST JASMINE TO LESTER B. PEARSON TO 18:24 Blair Station A SCHOOL. Blair Station I 18:25 615 **Parliament Station** 18:32 La Cité C. This is a school trip 18:39 Montreal/St.L L B Pearsn HS 14:57 Rideau / Charlotte 18:49 L B Pearsn HS 15:04 Rideau C. W A 18:53 15:11 Montreal/Blair 18:59 Parliament Station B 15:19 Montreal/St.L QUEEN, (L) BANK, (L) SLATER, (R) O'CONNOR, Rideau / Charlotte 15:29 (L) ISABELLA, FOLLOW RAMP TO QUEENSWAY EAST, EXIT ST.LAURENT SOUTH, (R) Parliament Station B 15:45 INDUSTRIAL. CONTINUE QUEEN, (L) BANK, (R) ALBERT, (R) Industrial Garage 19:20 KENT TO LAYUP (R) QUEEN TO PARLIAMENT STATION. SEE BELOW FOR LAYUP LOCATION 2 15 **Blair Station** 15:59 Parliament Station A Rideau C. E B 16:05 16:12 Montreal / Marier 16:27 Montreal/St.L La Cité C. 16:35 16:43 Blair Station C 3 15 **Parliament Station**

1

Blair Station A Blair Station I

Montreal/St.L

KENT TO LAYUP

Rideau / Charlotte Rideau C. W A

Parliament Station B

BELOW FOR LAYUP LOCATION

CONTINUE QUEEN, (L) BANK, (R) ALBERT, (R)

(R) QUEEN TO PARLIAMENT STATION. SEE

La Cité C.

16:54

16:55 17:02

17:10

17:23

17:27 17:34

90171	7 Weekday	(TG 0)
Effective	e: April 28, 2025	Type: 60
Routes:	62, 621	
14:33	Industrial Garage	Trip N°
	(Sign-on)	
14:43	Industrial Garage) DLAID (D) 00111/15
	(L) INDUSTRIAL, INNES, (L (R) 1ST JASMINE TO LEST	
	SCHOOL.	
621	Innes / Tauvette	1
	This is a school trip	
14:57	L B Pearsn HS	
15:04	L B Pearsn HS	
15:12	Blair Station B	
15:31	Innes / Eastpark	
15:38	Innes / Tauvette	
	INNES, (R) AGAIN ON INNE RAMP TO HIGHWAY 174 W	
	WEST, EXIT PARKDALE, (F SCOTT, (R) INTO TUNNEY	
62	CARDELREC - G	oulbourn ²
16:20	Tunney's Station B	
16:29	Lincoln Fields Stati Pinecrest A	on 1A
16:35 16:41	Bayshore Station E	1
16:50	Teron Station	,
16:59	Terry Fox Station 3	sC.
17:09	Tanger Outlet Mall	.0
17:25	Granite Ridge	
17:32	CARDELREC - Go	ulbourn
	CONTINUE SHEA S/B,TO T	
	FERNBANK, LOOP AROUN N/B BACK TO LAYUP AT C	
62	Tunney's Station	3
17:40	CARDELREC - Go	
17:43	Iber/Abbott	
17:55	Tanger Outlet Mall	
18:04	Terry Fox Station 4	A
18:11	Teron Station 2A	
18:24	Bayshore Station A	1
18:33	Pinecrest B	

18:40	Queensway Stn 4A
18:42	Lincoln Fields Station 2A
18:51	Tunney's Station C
	ROADWAY TO SCOTT, (L) SCOTT, (R)
	PARKDALE, (L) RAMP TO QUEENSWAY EAST,
	EXIT ST.LAURENT BLVD., (R) ST.LAURENT, (R)
	INDUSTRIAL TO DEPOT.
19:13	Industrial Garage

		1	

901720) Weekday	(TG 0)
Effective	: April 28, 2025	Type: 60
Routes: 1	5, 82, 111, 628	
14:35	Industrial Garage	e Trip N°
	(Sign-on)	
14:45	Industrial Garage	
	(L) INDUSTRIAL, INNES,	(L) AGAIN ON INNES, FO SCHOOL PROPERTY
	AT TRAFFIC LIGHTS, FO	DLLOW ROADWAY TO
	LOOP IN FRONT OF SCI	•
	TRAFFIC LIGHTS)	
628	Blair Station	1
	This is a school trip	
15:02	ÉS Louis Riel	
15:09	ÉS Louis Riel	
15:20	Blair Station C	
15	Parliament Stat	tion 2
15:22	Blair Station A	
15:23	Blair Station I	
15:30	La Cité C.	
15:38	Montreal/St.L	
15:54	Rideau / Charlott	e
15:59	Rideau C. W A	
16:06	Parliament Statio	
	CONTINUE O'CONNOR, BOOTH, (L) PARKWAY,	
	COLUMBINE, (L) TUNNE	YS PASTURE
	DRIVEWAY, (R) SCOTT, PASTURE STATION.	(R) INTO TUNNEYS
82	Baseline Statio	n 3
16:24	Tunney's Station	D
16:31	Westboro A	
16:40	Lincoln Fields Sta	ation 3A
16:46	Pinecrest	
16:49	Pinecrest Mall	
17:01	Craig Henry/Gree	enbank
17:09	Majestic	
17:19	Baseline Station	2A
111	Carleton Unive	rsity 4
4-0-	D !! O! !!	45

Baseline Station 1B

17:25

17:35 17:46 17:56 18:04	Meadowlands/Merivale Prince of Wales/Meadowlands Billings Bridge Station 4C Carleton University A	
111 18:09 18:18 18:28 18:37 18:47	Baseline Station Carleton University A Billings Bridge Station 3B Pr. of Wales/MeadwInds Meadowlands/Merivale Baseline Station 2A (L) WOODROFFE, QUEENSWAY EAST, EXIT ST LAURENT SOUTH, (R) INDUSTRIAL TO DEPOT. Industrial Garage	5
	· ·	

	1 Weekday : April 28, 2025 :0, 48, 644	(TG 0) Type: 60
14:39	Industrial Garage (Sign-on)	Trip N°
14:49	Industrial Garage	
40	Queensdale/Co This is a school trip	nroy 1
15:10	South Keys B	
15:17	Bridlepath / Albior	า
15:27	Queensdale/Conr (NOTE: DO NOT DEADHE (L) CONROY, (R) WALKLI CANTERBURY, (L) 2ND E SCHOOL TO FRONT OF SCHOOL.	EAD ON ROSABELLA) EY, (L) HALIFAX, (L) ENTRANCE INTO
644	Greenboro Stat This is a school trip	ion ²
15:40	Canterbury HS	
15:47	Canterbury HS	
15:53	Johnston / Conro	/
16:01	Lorry Greenbrg/C	•
16:07	Hunt Club / Lorry	•
16:21	Greenboro Station	
48	Carleton Univer	sity 3
16:37	Hurdman Station	D
16:46	Coronation / Russ	sell
16:52	Elmvale	
17:10	Featherston	
17:22	Billings Bridge Sta	
17:35	Carleton University	ty A
48	Hurdman Statio	
17:46	Carleton Universit	•
17:57	Billings Bridge Sta	ation 4B
18:10	Featherston	
18:26 18:31	Elmvale Coronation / Russ	soll.
10.31	Coronation / Russ	-

18:38 Hurdman Station B

TRANSITWAY EAST, (R) 1ST ROADWAY, (L) TERMINAL, (L) TRAINYARDS, (R) BELFAST, (R) ROADWAY AT LIGHTS, THEN (L) ROADWAY TO INDUSTRIAL DEPOT.

18:53 Industrial Garage

e: April 28, 2025 Type: 600 12, 35	DD	18:29 18:32 18:36 18:53	Lyon Station B Parliament Station A Rideau C. E B Montreal / Marier
(Sign-on) Industrial Garage	·	18:55 19:03 19:08 19:16	Montreal/St.L Montreal/Blair Ogilvie/Mtrl Blair Station C
		12 19:22 19:31 19:34 19:40 19:49 19:55 20:00 20:04 20:07 20:10	Tunney's Station Blair Station I Ogilvie/Mtrl Montreal/Blair Montreal/St.L Rideau / Charlotte Rideau C. W A Parliament Station B Lyon Station A Pimisi Stn C Tunney's Station C ROADWAY TO SCOTT, (L) SCOTT,
TO 2ND HARVEST VALLEY, (R) HARVEST		20:32	PARKDALE, (L) RAMP TO QUEENS EXIT ST.LAURENT BLVD., (R) ST.L. INDUSTRIAL TO DEPOT. Industrial Garage
Tunney's Station Blair Station I Ogilvie/Mtrl Montreal/Blair Montreal/St.L Rideau / Charlotte Rideau C. W A Parliament Station B Lyon Station A Pimisi Stn C Tunney's Station C Blair Station Tunney's Station E Pimisi Stn D	3		
	Industrial Garage (Sign-on) Industrial Garage (L) INDUSTRIAL, INNES, (L) BLAIR, (R) OGILY (L) INTO COLONEL BY HIGH SCHOOL. Harvest Valley / Lakeridge This is a school trip Colonel By HS Blair Station D Jeanne D'Arc / Hwy 174 1B Orleans Station 1B Tenth Line/Charlemagne Charlemagne / Bottriel Harvest Valley / Lakeridge Blair Station I CONTINUE HARVEST VALLEY, (R) LAKERID FOLLOW LAKERIDGE AROUND AND RETUR TO 2ND HARVEST VALLEY, (R) HARVEST VALLEY, (R) TENTH LINE, HIGHWAY 174 WE EXIT BLAIR, CONTINUE ROADWAY INTO GLOUCESTER CENTRE, (L) ROADWAY TO BLAIR STATION. Tunney's Station Blair Station I Ogilvie/Mtrl Montreal/Blair Montreal/St.L Rideau / Charlotte Rideau C. W A Parliament Station B Lyon Station A Pimisi Stn C Tunney's Station Tunney's Station Tunney's Station C	Industrial Garage Trip N° (Sign-on) Industrial Garage (L) INDUSTRIAL, INNES, (L) BLAIR, (R) OGILVIE, (L) INTO COLONEL BY HIGH SCHOOL. Harvest Valley / 1 Lakeridge This is a school trip Colonel By HS Blair Station D Jeanne D'Arc / Hwy 174 1B Orleans Station 1B Tenth Line/Charlemagne Charlemagne / Bottriel Harvest Valley / Lakeridge Blair Station I Relief CONTINUE HARVEST VALLEY, (R) LAKERIDGE, FOLLOW LAKERIDGE AROUND AND RETURN TO 2ND HARVEST VALLEY, (R) HARVEST VALLEY, (R) TENTH LINE, HIGHWAY 174 WEST, EXIT BLAIR, CONTINUE ROADWAY INTO GLOUCESTER CENTRE, (L) ROADWAY TO BLAIR STATION. Tunney's Station Qilvie/Mtrl Montreal/Blair Montreal/St.L Rideau / Charlotte Rideau C. W A Parliament Station B Lyon Station A Pimisi Stn C Tunney's Station Blair Station C Blair Station 1 Calcal Station C Blair Station 1 Blair Station 3 Tunney's Station 5	## April 28, 2025 Type: 60DD 18:32

ΓΤ, (R) NSWAY EAST, Γ.LAURENT, (R)

901724 Effective Routes: 2	: April 28, 2025	(TG 0) Type: 60
14:50	Industrial Garage (Sign-on)	Trip N
15:00	Industrial Garage (L) INDUSTRIAL, INNES, (L) BLA (L) INTO COLONEL BY HIGH SO	IR, (R) OGILVIE, CHOOL.
24	Blair Station This is a school trip	1
15:18	Colonel By HS	
15:25 15:27	Colonel By HS Ogilvie/Lassiter	
15:34	Gloucster HS	
15:41	Blair Station A	
38	Trim Park & Ride	2
15:45	Blair Station B	
15:58 16:10	Jeanne D'Arc / Hwy 17 Jeanne D'Arc / Tenth L	
16:20	Trim Park & Ride 1A	-ine
38	Blair Station	3
16:25	Trim Park & Ride 2A	
16:35	Jeanne D'Arc / Tenth L	₋ine
16:42	Orleans Station 2C	
16:51 17:03	Jeanne D'Arc / Hwy 17 Blair Station C	4 2A
38	Trim Park & Ride	
17:15	Blair Station B	
17:28	Jeanne D'Arc / Hwy 17	'4 1A
17:40	Jeanne D'Arc / Tenth L	ine
17:50	Trim Park & Ride 1A	
38	Blair Station	5
17:55	Trim Park & Ride 2A	i
18:05 18:10	Jeanne D'Arc / Tenth L Orleans Station 2C	ine
18:18		'4 2A
18:30	•	

(R) ROADWAY TO BLAIR, (R) BLAIR, (R) INNES, INDUSTRIAL, (R) INTO INDUSTRIAL DEPOT.

18:45 Industrial Garage

	5 Weekday e: April 28, 2025	(TG 0) Type: 60
14:52	Industrial Garage (Sign-on)	Trip N°
15:02	, ,	AY, HÌGHWAY
612	Renaud/Saddlerido	je 1
15:30	ÉS Gisele Lalonde	
15:37	ÉS Gisele Lalonde	
16:02	Renaud/Saddleridge (R) RENAUD, (L) NAVAN, (L) B BYPASS, INNES, INDUSTRIAL	
16:24	Industrial Garage	



	6 Weekday e: April 28, 2025 612	(TG 0) Type: 60
14:52	Industrial Garage (Sign-on)	Trip N°
15:02	Industrial Garage (L) INDUSTRIAL, (L) ST.LAURE TRANSITWAY, (L) TRANSITWA 174, (R) TRIM ROAD, (L) MILLE GISELE LALONDE SCHOOL.	AY, HÌGHWAY
612	Renaud/Saddlerido	je 1
15:30	ÉS Gisele Lalonde	
15:37	ÉS Gisele Lalonde	
16:02	Renaud/Saddleridge (R) RENAUD, (L) NAVAN, (L) B BYPASS, INNES, INDUSTRIAL	
16:24	Industrial Garage	



	8 Weekday e: April 28, 2025 10, 47, 609	(TG 0) Type: 60
14:56	Industrial Garage	Trip N°
15:06	(Sign-on) Industrial Garage ROADWAY TO BELFAST, (L) COVENTRY, (R) VANIER PAI MONTREAL ROAD, (R) COBE ST.PATRICK.	RKWAY, (L)
609	Elmvale	1
15:27	This is a school trip ÉS LaSalle	
-	ÉS LaSalle	
15:49	Hurdman Station B	
16:06	Elmvale	
16:06	EImvale CONTINUE ROADWAY, (L) S RUSSELL, HAWTHORNE, (L) HYDRO. WAIT EXCESS TIME FARSIDE HAWTHORNE, JUS WILLIAM HAY CENTRE.) RUSSELL TO E ON RUSSELL
47	St Laurent Station	<u> </u>
17:00	Russell/Hydro	
17:14	Walkley / Lancaster	
17:27	St Laurent Station B CONTINUE ROADWAY TO L. RAMP TO ST LAURENT, (L): TREMBLAY, (R) VANIER PKY QUEENSWAY WEST, EXIT N CATHERINE, (R) KENT FROM KENT NB, (L) QUEEN ROUTE.	OWER LEVEL, (L) ST LAURENT, (R) WY, (R) RAMP TO METCALFE,
10	Hurdman Station	3
18:03	Lyon Station A	
18:06	Bronson / Somerset	
18:19	Bronson / Sunnyside	
18:25 18:31	Carleton University And Billings Bridge Station	
18:35	Hurdman Station B	JII 27
10	St.Paul University	4

18:45 Hurdman Station C

18:49	Billings Bridge Station 1A
18:58	Carleton University B
19:00	Bronson / Sunnyside
19:12	Slater/Bay
19:15	Lyon Station B
19:19	Parliament Station A
19:24	Mackenzie King Br - EB
19:33	Mann/Chapel
19:39	St.Paul University
	(L) MAIN, CONTINUE SMYTH, (L) ST LAURENT, (L) INDUSTRIAL, (R) INTO INDUSTRIAL DEPOT.
19:56	Industrial Garage

00470	O Weekdey	(TC 0)
901729 Weekday		(TG 0)
Effective: April 28, 2025 Type: 60 Routes: 6, 649		
14:59	Industrial Garage	Trip N°
14.00	(Sign-on)	mp 14
15:09	Industrial Garage	
	(L) INDUSTRIAL, (R) ST.LAURE	
	(R) ROADWAY TO GENERAL H ROADWAY, (L) ROADWAY TO	
	SMYTH TO DAUPHIN.	
649	Greenboro Station	1
	This is a school trip	
15:12	Hillcrest HS	
15:19	Hillcrest HS	
15:31	Johnston / Conroy	
15:43	Hunt Club / Lorry Gree	enberg
15:56	Greenboro Station C	
6	Springfield/Maple L	ane 2
16:02	Greenboro Station B	
16:10	Bank / Johnston	
16:23	Billings Bridge Station	4C
16:32	Lansdowne	
16:39	Gladstone / Bank	
16:47	Parliament Station A	
16:53 17:03	Rideau C. E B	
17:03 17:17	St-Patrick Brdg Springfield/Maple Lan	0
6	Greenboro Station	3
17:22	NOTE: No layup on Southga	
17:27	Springfield/Maple Lan Beechwood / Crichtor	
17:27		ı
17:47	Parliament Station B	
17:56		
18:03		
18:15	Billings Bridge Station	4B
18:16	-	
18:21	Bank / Johnston	

18:35 Greenboro Station C

TRANSITWAY NORTH, (R) TRANSITWAY EAST, (R) 1ST ROADWAY, (L) TERMINAL, (L) TRAINYARDS, (R) BELFAST, (R) ROADWAY AT LIGHTS, THEN (L) ROADWAY TO INDUSTRIAL DEPOT.

18:59 Industrial Garage

	60 Weekday e: April 28, 2025 88, 98, 649	(TG 0) Type: 60
14:59	Industrial Garage	Trip N°
15:09	(Sign-on) Industrial Garage (L) INDUSTRIAL, (R) ST.LAUF (R) ROADWAY TO GENERAL ROADWAY, (L) ROADWAY TO SMYTH TO DAUPHIN.	HOSPITAL, (L) 1ST
649	Greenboro Statior This is a school trip	1
15:12	Hillcrest HS	
15:19	Hillcrest HS	
15:31	Johnston / Conroy	
15:43	Hunt Club / Lorry Gr	eenberg
15:56	Greenboro Station C TRANSITWAY SOUTH TO LO OF HUNT CLUB, RETURN ON NORTH TO SOUTH KEYS ST.	OP JUST SOUTH I TRANSITWAY
98	Hurdman Station	2
16:05	South Keys Station A	A
16:06	Greenboro Station A	L.
16:11	Billings Bridge Stn 2	A
16:15	Hurdman Station B	
98	South Keys Statio	n 3
16:23	Hurdman Station C	
16:28	Billings Bridge Stn 1	
16:34	Greenboro Station B	
16:36	South Keys Station I	
98	Hurdman Station	4
16:45	South Keys Station A	
16:46	Greenboro Station A	
16:51 16:55	Billings Bridge Stn 2 Hurdman Station B	A
88	Bayshore Station	5
17:11	Hurdman Station C	4.0
17:19	Billings Bridge Statio	n 1A
17:35	Merivale/Baseline	

17:47	Algonquin Main entrance
17:52	Baseline Station 2A
18:02	Queensway Carleton Hospital
18:10	Bayshore Station B
	CONTINUE ROADWAY TO HOLLY ACRES, (L) HOLLY ACRES, (L) RICHMOND,, FOLLOW RAMP
	TO QUEENSWAY EAST, EXIT ST LAURENT SOUTH, (R) INDUSTRIAL.
18:38	Industrial Garage

	e: April 28, 2025	(TG 0) Type: 60		
Routes: 44, 647				
15:08	Industrial Garage	Trip N°		
	(Sign-on)			
15:18	Industrial Garage (L) INDUSTRIAL, (R) ST.LAUR LAURENT AGAIN, (R) WALKLI (L) CANTERBURY, (L) 2ND EN SCHOOL TO FRONT OF CAN SCHOOL.	EY, (R) HALIFAX, ITRANCE INTO		
647	Hurdman Station	1		
	This is a school trip			
15:27	Canterbury HS			
15:34	Canterbury HS			
15:49	Billings Bridge Stn 2/	A		
15:55	Hurdman Station A			
44	Billings Bridge Sta	ntion ²		
16:00	Hurdman Station D			
16:20	Heron / Alta Vista			
16:38	Walkley Station E			
16:40	Billings Bridge Statio CONTINUE ROADWAY, (L) RO TRANSITWAY, (L) TRANSITW TRANSITWAY EAST, (R) 1ST TERMINAL, (L) TRAINYARDS, ROADWAY AT LIGHTS, THEN INDUSTRIAL DEPOT.	DADWAY TO AY, (R) ROADWAY, (L) (R) BELFAST, (R)		
17:00	Industrial Garage			



90182 Effective	e: April 28, 2025	(TG 0) Type: DD
14:53	Industrial Garage	Trip N°
15:03	(Sign-on) Industrial Garage ROADWAY TO INDUSTRIAL, (F TERMINAL, (L) TRANSITWAY TO STATION, LOOP TO PARKING A EXCESS TIME.	O HURDMAN
90	Greenboro Station	1
15:11	Hurdman Station D	
15:21	Billings Bridge Station	1A
15:40	Uplands/Riverside	
15:50	Uplands/Hunt Club	
15:59	South Keys Station A	
16:03	Greenboro Station C	
6	Springfield/Maple L	ane ²
16:15	Greenboro Station B	
16:23	Bank / Johnston	
16:36	Billings Bridge Station	4C
16:45	Lansdowne	
16:52	Gladstone / Bank	
17:00	Parliament Station A	
17:06 17:16	Rideau C. E B	
17:16	St-Patrick Brdg Springfield/Maple Land	2
6	Greenboro Station NOTE: No layup on Southgat	3 e.
17:35	Springfield/Maple Land	е
17:40	Beechwood / Crichton	
17:51	Rideau C. W A	
17:58	Parliament Station B	
18:06	Gladstone / Bank	
18:13	Lansdowne	
18:25	Billings Bridge Station	4B
18:26	Billings Bridge Station	
18:31	Bank / Johnston	

18:45 Greenboro Station C

TRANSITWAY NORTH, (R) TRANSITWAY EAST, (R) 1ST ROADWAY, (L) TERMINAL, (L) TRAINYARDS, (R) BELFAST, (R) ROADWAY AT LIGHTS, THEN (L) ROADWAY TO INDUSTRIAL DEPOT.

19:09 Industrial Garage